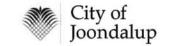
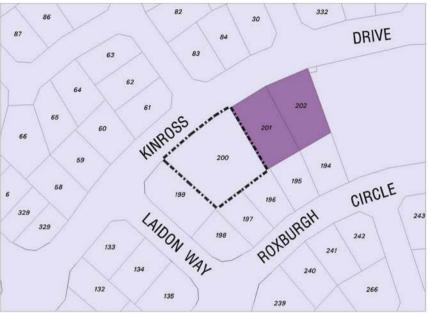
87 **Residential Density Codes** District Planning Scheme No.2 64 Amendment No. 30 65 66 58 (N)SCALE 1: 1500 329 BOUNDARY OF AMENDMENT ZONE AREA 329 R20 R30 R40 87 64 65 66



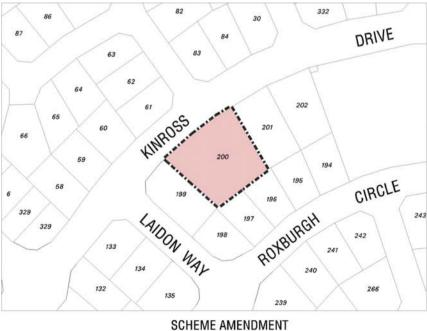
LEGEND

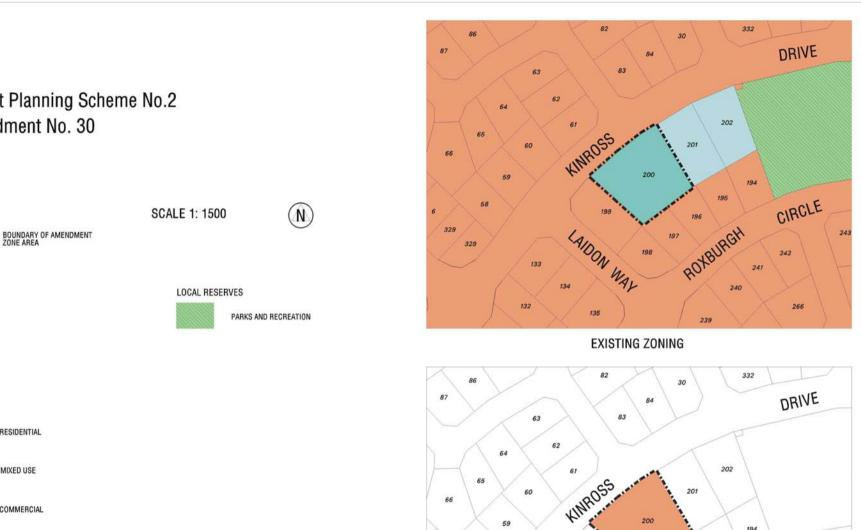
RCODES

Prepared by City of Joondalup : Approvals, Planning & Environmental Services - Urban Design & Policy, Cartographic Section.



EXISTING RESIDENTIAL DENSITY CODE





SCHEME AMENDMENT

LAIDON WAY

ROXBURGH

CIRCLE

District Planning Scheme No.2 Amendment No. 30



LEGEND

.......

City of Joondalup

Prepared by City of Joondalup : Approvals, Planning & Environmental Services - Urban Design & Policy, Cartographic Section.

1:200

Revisio

P776-SK01

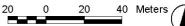
05.04.05



LOT 200 KINROSS ROAD, KINROSS CONCEPTUAL DEVELOPMENT LAYOUT PLAN MASTERKEY PROPERTIES PTY LTD



Digital Photography : DLI December 2004 Prepared by City of Joondalup : Urban Design & Policy, Cartographic Section. 01/06/05 - djt



V

## **Scheme Amendment Process**

