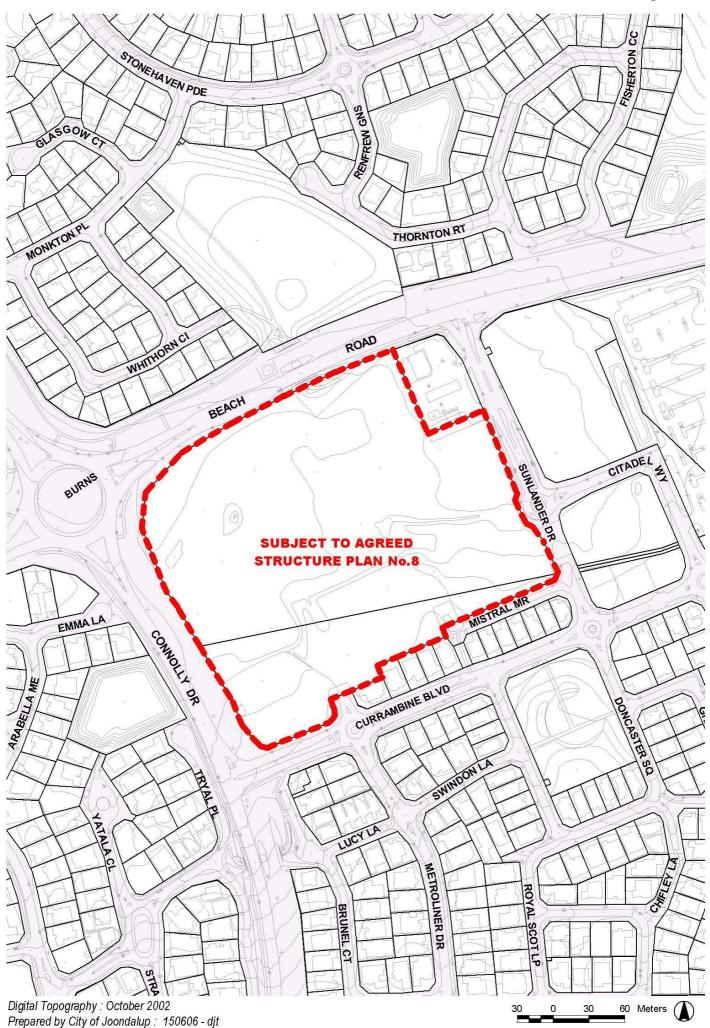
Attachment 1 Page 1 of 3

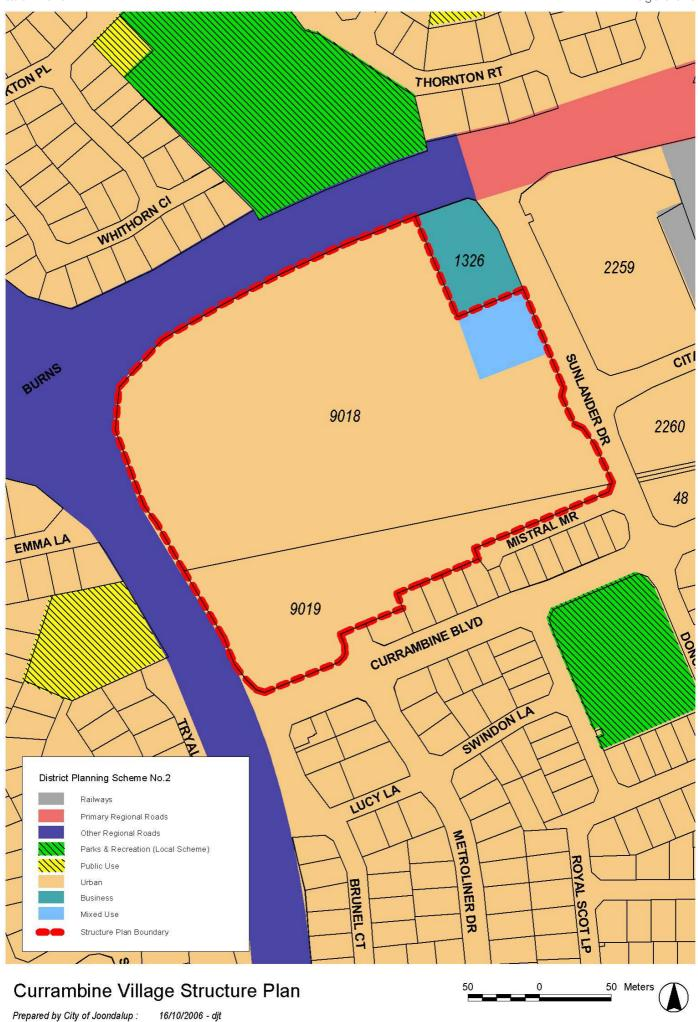


Page 2 of 3 Attachment 1



Digital Photography : December 2005 Prepared by City of Joondalup : 150606 - djt

Attachment 1 Page 3 of 3



Attachment 2 Page 1 of 16

CURRAMBINE VILLAGE STRUCTURE PLAN

This Structure Plan is prepared under the provisions of Part 9 of the City of Joondalup District Planning Scheme No. 2

Page 1 18 May 2005

Attachment 2 Page 2 of 16

CERTIFICATION OF AGREED STRUCTURE PLAN (SCHEDULE 8)

CERTIFIED THAT AGREED STRUCTURE PLAN 8, CURRAMBINE VILLAGE STRUCTURE PLAN, WAS ADOPTED BY RESOLUTION OF THE WESTERN AUSTRALIAN PLANNING COMMISSION ON 18 MAY 2005

being an officer of the Commission duly authorised by the Commission pursuant to section 57 of the Western Australian Planning Commission Act 1985
AND BY RESOLUTION OF THE COUNCIL OF THE CITY OF JOONDALUP ON 14 DECEMBER 2004 AND THE SEAL OF THE CITY OF JOONDALUP WAS PURSUANT TO THE COUNCIL'S RESOLUTION HERETO AFFIXED IN THE PRESENCE OF
Chairman of Commissioners
Chief Executive Officer

Record of Amendments made to Agreed Currambine Village Structure

Amendment No	Description of Amendment	Endorsed by Council	Endorsed by WAPC

Page 2 18 May 2005

Attachment 2 Page 3 of 16

TABLE OF CONTENTS

P	Δ	RΤ	1
Г.	м	NΙ	

OVE	RVIEW	4		
			E STRUCTURE PLAN	4
		MARY		4
1.0		IECT ARE		5
2.0			UCTURE PLAN	5
3.0	DEFI	NITIONS		5
4.0	THE :	SCHEME		6
5.0	RESI	DENTIAL	DESIGN CODES	6
6.0	PRO	VISIONS		6
	6.1	Reside 6.1.1	ential Land Use Objectives	6
	6.2	Precind 6.2.1	ct A Criteria	6
	6.3	Precind 6.3.1	ct B Criteria	7 7
PART	2			
1.0	INTR	ODUCTIO	ON	8
2.0	BAC	KGROUN	ND	8
	2.1	Locatio	on and Site Details	8
	2.2	Local (Context	8
3.0	STRU	CTURE P	LAN	10
	3.1		ied Land Use Areas	10
	3.2		ure Plan Objectives	10
	3.3		ential Development	10
	3.4	Open S		10
	3.5		Development Lots	11
	3.6		ment, Access and Parking	11
	3.7	Metrop	politan Region Scheme Zoning	11
	3.8	Servicir	-	11
		3.8.1 3.8.2	Street Lighting Earthworks	11 12
		3.8.3	Stormwater Drainage	12
		3.8.4	Sewer Reticulation	12
		3.8.5	Water Reticulation	12
		3.8.6	Power, Telecom & Gas	12
4.0		.EMENTA		13
	4.1		ion of the Structure Plan	13
	4.2	pevelo	opment Approval	13

Page 3 18 May 2005

Attachment 2 Page 4 of 16

OVERVIEW

PARTS OF THE STRUCTURE PLAN

This Structure Plan comprises two parts:

Part 1: Statutory Planning Section

Part 2: Explanatory Report

Clause 9.8 of the City of Joondalup District Planning Scheme No. 2 provides, amongst other things, that a provision, standard or requirement of a Structure Plan approved under Part 9 of the Scheme shall be given the same force and effect as if it were a provision, standard or requirement of the Scheme. It is hereby provided that such force and effect shall only be given to Part 1 of the Structure Plan. Part 2 of this Structure Plan is for explanatory purposes only, providing a descriptive analysis of the Structure Plan.

Subclause 9.8.3(f) of the Scheme states that where there is any inconsistency or conflict between any provision, requirement or standard of the Scheme and any provision, requirement or standard of an Agreed Structure Plan, the Scheme shall prevail.

SUMMARY

This Structure Plan refers to the land as Currambine Village, being proposed Lots 9018 and 9019 Burns Beach Road, Currambine. The subject land is zoned Residential with an R80 coding under the City of Joondalup's District Planning Scheme No. 2

This Structure Plan shall determine the overall detailed land use and form of development for the subject area. The area includes two residential precincts and two future development lots that will be subject to separate development applications (refer to Explanatory Report Section 3.5). The Explanatory Report provides further detail about the site and the intended design.

Page 4 18 May 2005

Attachment 2 Page 5 of 16

PART 1 – STATUTORY PLANNING SECTION

As provided by the provisions of clause 9.8 of the Scheme, this part of the Structure Plan has the same force and effect as a provision, standard or requirement of the Scheme.

1.0 SUBJECT AREA

The Structure Plan area comprises approximately 6.3 ha and is described as being the 'Currambine Village Structure Plan.'

2.0 AGREED STRUCTURE PLAN

Plan 1: 'Land Use Classification' indicates the Land Use Area for the site. The majority of the site is identified as Residential with the balance of the area being Open Space and roads.

Plan 2: 'Coding Map' indicates the Residential Density Coding for the site being R80.

Plan 3: 'Indicative Illustrative Plan' details the development of the site with more clarity and provides potential developers with the general requirements for subdivision and/or development on the subject sites.

Plan 4: 'Indicative Elevation for Precinct A Housing' illustrates the proposed style of built form for the Precinct A Housing.

3.0 DEFINITIONS

The terms used shall be interpreted in accordance with the Scheme and as set out hereunder:

'Building Height': shall mean the vertical distance at any point from natural ground level to the

uppermost part of the building above the point (roof ridge, parapet or wall), excluding minor projections above that point. Minor projections include finials,

chimneys, vent pipes, aerials or other appurtenance of like scale.

'Green Title': means a lot owned in fee simple issued with a certificate of title under the

Transfer of Land Act 1893 other than a strata lot or a survey-strata lot.

'Ground Level': means the finished level of the lot relative to the finished Australian Height

Datum (AHD) level of the road that it fronts (existing or as established at subdivision stage) and immediately adjacent to the lot. The finished level of the lot shall be \pm 0.5 metres from the AHD level of the midpoint of the road

and measured from the midpoint of the frontage of each lot frontage.

'Loft': means a floor consisting of an unpartitioned space that is situated above the

second storey of a dwelling within the roof space (separate from a third storey).

'Overshadowing': means the shadow cast by a building at midday on the 21st June.

'Street Frontage': means the street that provides the main frontage to the dwelling.

'Survey Strata': means land that is shown as a lot consisting of one or more parts on a plan for

the survey strata scheme, but does not include a lot shown as common

property or land shown as being set aside for a road or reserve

'The Scheme': shall mean the City of Joondalup District Planning Scheme No. 2 (as amended)

or such amendments or modifications thereto that may be current.

Page 5 18 May 2005

Attachment 2 Page 6 of 16

4.0 THE SCHEME

Unless provided for by specific requirements in this Structure Plan, all requirements shall be in accordance with the Scheme.

5.0 RESIDENTIAL DESIGN CODES

All dwellings are required to comply with the Acceptable Development Provisions (ADP's) of the Residential Design Codes of Western Australia (RD Codes), unless otherwise provided for by the specific requirements of this Structure Plan. Any proposed development that deviates from the ADP's will be required to address the Performance Criteria of the Codes by way of an application for development approval to the City of Joondalup.

6.0 PROVISIONS

This document identifies a single Residential Land Use Area, comprising two precincts, that are distinguished by their built form character. Precinct A will comprise of survey strata development and Precinct B will comprise of green title development. Refer to Plan 3 – Indicative Illustrative Plan. The Residential Land Use Area is intended to be treated in a flexible manner to allow a diversity of built form that will enable robust residential development.

The provisions for the residential development are divided into objectives, which describe general intentions to be addressed and criteria, which set out built form requirements ('shall...') and preferred treatments ('should...'). These may be augmented by the preparation of Guidelines, which detail specific planning, design and construction requirements which are proposed to accommodate the desired uses and meet the criteria.

6.1 Residential Land Use

The use of the land shall be Residential. Uses permitted and general provisions for this Land Use Area are the same as those that apply to the Residential zone in the Scheme unless otherwise specified in this section.

6.1.1 Objectives

The general development objectives of the Residential Land Use Area are:

- Encourage two storey residential urban housing types;
- Encourage high quality residential development with a strong streetscape;
- Residential development to provide passive surveillance onto open space;
- Develop a road configuration that provides for connectivity within the site and the adjoining residential development; and
- Promote a subdivision and dwelling configuration, which provides for a pedestrian friendly environment with passive surveillance onto the surrounding streetscape.

6.2 Precinct A

6.2.1 Criteria

Criteria to be satisfied in Precinct A are:

i) Notwithstanding the provisions of the RD Codes, buildings should achieve a setback from boundaries as follows. Front setbacks to be 4m average to a minimum of 3m. Balconies may project up to 1.5 metres into the Front setback. The location of the front of all lots is illustrated on Plan 3.

Page 6 18 May 2005

Attachment 2 Page 7 of 16

ii) In order to maximise site usage, zero lot line development is permitted to side boundaries, provided that any overshadowing of adjoining lots does not exceed 50% of the private outdoor living area, with the exception that the secondary street setback for corner lots shall be a minimum of 1 m.

- iii) Buildings on street corners shall address each street frontage, and the corner, with equal importance. Buildings shall be designed to have active frontages with no blank facades fronting the street or public open space.
- iv) The provisions of City of Joondalup Policy 3.1.9 "Height and Scale of Buildings within a Residential Area" shall not apply.
- v) The maximum building height shall be as follows: Wall Height 7m; Roof Ridge 9.5m.
- vi) Roofs: Where pitched, roofs shall be no less than 26 degrees and no greater than 35 degrees. Minor projections such as verandahs and canopies may have shallower pitches. Curved roofs and minor portions of flat roofs concealed by parapets shall also be permitted.
- vii) Where provided, all access shall be via common property access ways. Refer to Plan 3 Indicative Illustrative Plan.
- viii) Where lots front public open space, visually permeable fencing shall be provided to a minimum of 75% of the frontage. All other front fencing is to be a maximum of 1.2m.
- ix) For corner lots, visually permeable fencing shall be provided to a minimum of 50% of lot frontage to the secondary street.
- x) Notwithstanding the provisions of the RD Codes, open space shall not be less than 40%. The open space provision includes common property access.

6.3 Precinct B

6.3.1 Criteria

In addition to those provisions identified in Precinct A (excluding provision i and x), the following criteria is to be satisfied within Precinct B:

- i) Front and rear setbacks are to be in accordance with the provisions of the RD Codes.
- ii) Notwithstanding the provisions of the RD Codes, open space shall not be less than 40%.

Page 7 18 May 2005

Attachment 2 Page 8 of 16

PART 2 – EXPLANATORY REPORT

This section is provided as an explanation of the objective, purposes and intentions of the Structure Plan and of the processes proposed for implementation and administration of the Plan.

1.0 INTRODUCTION

The Currambine Village Structure Plan and Report has been prepared by Taylor Burrell Barnett on behalf of Peet and Company to provide the rationale and framework to support future subdivision and development of land within the Structure Plan area. The Structure Plan has been prepared in accordance with Part 9 – Structure Plans within the City of Joondalup District Planning Scheme (DPS) No. 2.

2.0 BACKGROUND

The subject site currently supports two conditional subdivision approvals issued by the Western Australian Planning Commission (WAPC). The first is for the creation of a superlot (WAPC Ref: 117784). The other is for 100 residential lots, which includes the majority of the subject site and a small portion of the eastern superlot, not subject to the structure plan (WAPC Ref: 114880).

The superlot approval required the provision of an easement to ensure the protection of public access to the Burns Beach Road underpass from the developed lots to the north and also improves pedestrian connectivity to the railway station. Public access is an integral component of objectives for the development and this critical link has been preserved in this proposal. The illustrative plan (Plan 3) reflects this requirement.

2.1 Location and Site Details

The subject site is described as the Currambine Village Structure Plan and is located on the corner of Connolly Drive and Burns Beach Road, Currambine. The land is approximately 29 kilometres north of the Perth CBD, approximately 3 kilometres north of the Joondalup Town Centre. The subject site is bounded by Connolly Drive to the west, Currambine Boulevard and Mistral Meander to the south, Sunlander Drive to the east and Burns Beach Road to the north (refer to photos 1 – 4 overleaf for further reference).

2.2 Local Context

The subject land is zoned Residential with an R80 coding under the City of Joondalup's DPS No. 2 and is surrounded by existing residential to the south, west and north. The Currambine train station is located 500 metres to the east. The landholding between the subject land and the train station is earmarked for future residential and commercial development. A service station located on the corner of Burns Beach Road and Sunlander Drive abuts the north eastern boundary of the site.

Page 8 18 May 2005

Attachment 2 Page 9 of 16



Photo 1: Boundary of Lot 9018 looking West along Burns Beach Road – note existing bus stops.



Photo 2: Boundary of Lot 9019 looking north along Connolly Drive.



Photo 3: View of boundary of Lot 9018 looking south adjacent to Burns Beach Road.



Photo 4: View across Lots 9018 and 9019 towards service station and Sunlander Avenue.

Page 9 18 May 2005

Attachment 2 Page 10 of 16

3.0 STRUCTURE PLAN

3.1 Identified Land Use Areas

The Currambine Village Structure Plan has a Residential Land Use which will consist of two precincts comprising single residential and grouped dwelling development as well as two future development lots located to the east of Precinct A and B that will be developed in the future as separate sites. (refer to section 3.5 below) (refer Plans 1 and 2)). The subject land is adjacent to an area of public open space located adjacent to the underpass along Burns Beach Road. A linear area of public open space approximately $3822m^2$ is proposed to be located centrally within the subject of land.

The total land area for the residential dwellings, future development lots and proposed linear park is 6.3ha.

3.2 Structure Plan Objectives

The Objectives of the Structure Plan are as follows:

- Development of an attractive residential estate through innovative lot layout.
- To ensure the development addresses Burns Beach Road and Connolly Drive and does not create a 'walled community' affect through the orientation of buildings and provision of controlled access fencing.
- To ensure lots fronting the Linear Park and public open space adjacent to Burns Beach Road
 provide sufficient passive surveillance through the orientation of buildings and provision of
 controlled access fencing.
- To encourage high standards of built form and streetscape.
- To provide a high level of pedestrian amenity.

3.3 Residential Development

The subdivision layout has been designed to accommodate 125 residential lots that are to be a combination of green title and survey strata. The proposed lots range in size from 177m² to 344m², with an average lot size of 226m². Variations to front setbacks to habitable rooms, setbacks to garages and reduced open space requirements are proposed to provide for efficient lot design and appropriate presentation to the street, along with passive surveillance of the street and open space areas. Plan 3 illustrates the indicative form of subdivision envisaged for the subject land.

The Overman Zuideveld plans, (refer Plan 4 and 5) illustrate the proposed development, including both the street and open space elevation. As can be seen from these examples, a high quality two-storey development is envisaged.

3.4 Open Space

A linear open space comprising approximately 3822m² has been strategically located within the centre of the site with adjoining residential development abutting the open space.

Two-storey residential development overlooks the open space and creates an active edge to the parkland. Importantly, this open space has been provided as an asset to the community and is in addition to the 10% open space already provided within the estate. The public open space reconciliation for the Kinross/Currambine Estate is detailed in **Appendix A**.

Page 10 18 May 2005

Attachment 2 Page 11 of 16

3.5 Future Development Lots

The Structure Plan area includes two lots notated on Plan 1 as 'Future Development'. These lots are zoned Residential with an R80 coding and will be developed in the future as separate sites. The development of the lots will be consistent with the objectives of DC Policy 1.6 "Planning to Enhance Public Transport Use". A main objective of DC Policy 1.6 is to ensure the optimum use of land close to railway stations, bus terminals, transport interchanges and routes containing frequent public transport services for residential, commercial and other intensive uses.

As mentioned in Part 2 Section 2.2, a service station is located abutting the north eastern boundary of the Structure Plan area. As such there will be the need to be mindful of interface issues associated with the service station and the adjacent 10130m² future development lot.

Given that the subject land has been zoned residential at the time that the service station was developed, it will be a joint responsibility between the proponent of the service station and the proponent of the residential development to accommodate any landuse issues. This may include the provision of a solid fence, landscaping etc. between the service station and the residential development. Prospective purchasers may be advised of the location of the service station by the proponent as part of the contract of sale.

The issue of a 15 metre buffer from a LPG tank (fill points) to a residential building (as required by Australian Standard 1596), results in the encroachment into the Structure Plan area by 6 metres at its maximum. This matter is under further investigation and development within this area will be deferred until the setback issue is resolved.

The proposed development for these lots will be subject to further detailed design and separate development applications. The Structure Plan will need to be amended to facilitate development on the 'future development lots', and such an amendment will need to be advertised in accordance with Clause 9.5 of the Scheme. The existing Residential zoning and R80 coding will ensure an appropriate built form for the lots that will take into consideration the proximity of the Currambine Railway Station.

3.6 Movement, Access and Parking

Plan 3 depicts the proposed movement system and access points within the Structure Plan area. The road layout has been designed to ensure connectivity within the estate and the surrounding residential development. The road layout ensures developed residential lots surrounding the estate and future development have full access to the Burns Beach Road underpass (Road B and C as shown on Plan 3 - Indicative Illustrative Plan). A pedestrian access way will also be provided to Mistral Meander to ensure direct pedestrian access to the railway station.

On-street visitor parking and parking for the central linear park will be provided at the eastern and western end of the park, generally in accordance with the car parking layout depicted on Plan 3 - Indicative Illustrative Plan.

3.7 Metropolitan Region Scheme Zoning

The Burns Beach Road and Connolly Drive frontages are affected by existing Other Regional Road reservations under the MRS. Both road widening requirements have been excised from the Currambine Village Structure Plan area.

3.8 Servicing

3.8.1 Street Lighting

Street lighting within the subject site will be provided in accordance with the requirements of the City of Joondalup. Current lighting to Currambine Boulevard and Mistral Meander will be reviewed and upgraded if necessary.

Page 11 18 May 2005

Attachment 2 Page 12 of 16

3.8.2 Earthworks

Earthworks will be carried out in accordance with the internal development and stormwater drainage requirements. It is understood the City of Joondalup require a minimum depth of 600mm below finished surface levels to be clear of stones larger than 150mm diameter. To accommodate this ripping, grading and importation of clean sand fill will be required.

A portion of the Burns Beach Road underpass apron currently extends into the Currambine Village Structure Plan area. At the time of development, the landowner will construct retaining walls on the POS and lot boundaries to accommodate the level differences. This will ensure that the underpass is accommodated entirely within the POS reserve.

3.8.3 Stormwater Drainage

Maunsell (consulting engineers) have prepared a Drainage Management Strategy for the Currambine Village Structure Plan area that has been based on the design information provided by the City of Joondalup and the Public Transport Authority. Outlined below is a summary of the proposed drainage, the full details and report are contained within **Appendix B**.

The Currambine Village Structure Plan area (Lots 9018 & 9019) is located towards the bottom of a catchment also comprising Lots 2259 and 2260, the Currambine Railway car park and the portions of Sunlander Drive, Citadel Way and Mistral Meander that front these properties (refer to Figure 2 in the Drainage Management Strategy).

The Drainage Management Strategy proposes to accommodate the additional runoff from the Currambine Village Structure Plan area and its associated catchment within an existing drainage sump (that will be enlarged to ensure sufficient capacity), located on the west side of Connolly Drive. Consideration will also be given to providing as much additional storage capacity as is reasonably possible in the Linear Park over and above that required and provide in the enlarged sump in Connolly Drive.

3.8.4 Sewer Reticulation

An existing 225mm diameter sewer line traverses the centre of the subject site from Citadel Way to Connolly Drive.

A portion of the existing 225mm diameter sewer line has been accommodated within the structure plan design (refer Plan 3). Where the sewer line is not in accordance with the design a new main and connection will be provided, with the redundant portion of the main isolated and removed.

Given the sewer line connects to a main in Connolly Drive, an easement will be provided throughout the required areas of the subject site to ensure the sewer line can be accessed.

3.8.5 Water Reticulation

The internal water main will be located within the proposed road reserve with connections to existing mains in Sunlander Drive, Mistral Meander and Currambine Boulevard.

The Water Corporation has advised that the current network feeding the Kinross Estate and the subject development combined will exceed the capacity and will require the extension of the 300mm diameter main in Burns Beach Road from Blue Mountain Drive to Sunlander Drive. The Water Corporation has listed this work for consideration for construction in a future capital works program. However, if not undertaken by the time development of the subject site, the work will be undertaken on a 'pre-funded' basis.

3.8.6 Power, Telecom & Gas

The subject land can be served from existing services. Additional connections/services may be required depending on internal requirements. This would be at the purchaser's expense.

Page 12 18 May 2005

Attachment 2 Page 13 of 16

4.0 IMPLEMENTATION

4.1 Adoption of the Structure Plan

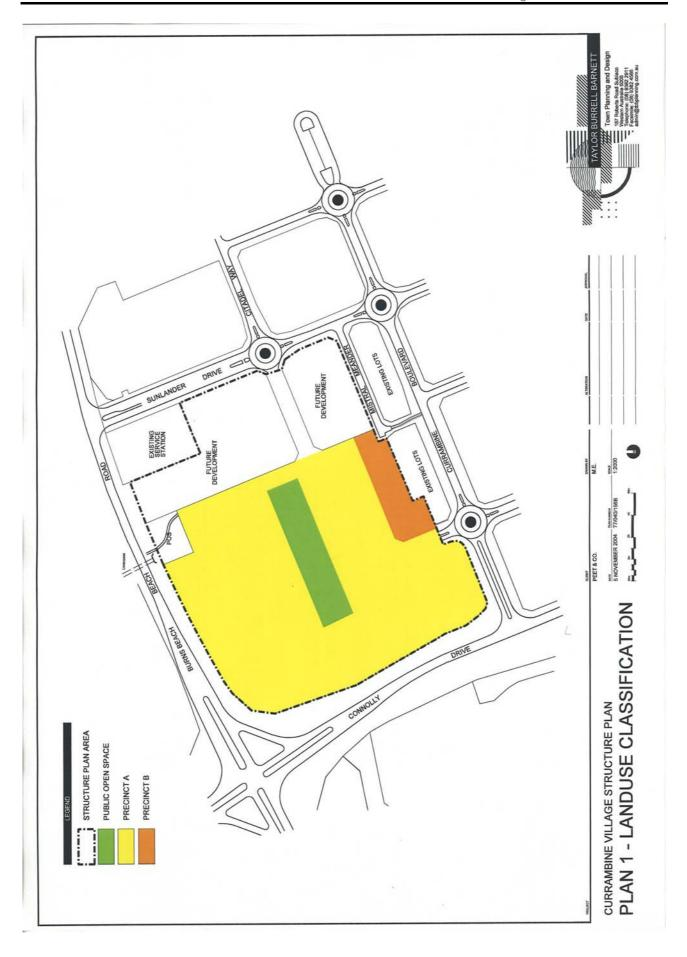
The Currambine Village Structure Plan has been prepared to fulfil the statutory requirements under the City of Joondalup District Planning Scheme No. 2 and the RD-Codes. It is requested that this document is endorsed by both the City of Joondalup and the Western Australian Planning Commission.

4.2 Development Approval

Where residential development complies with the requirements as per Part 1 of this Structure Plan an application for approval to commence development is not required.

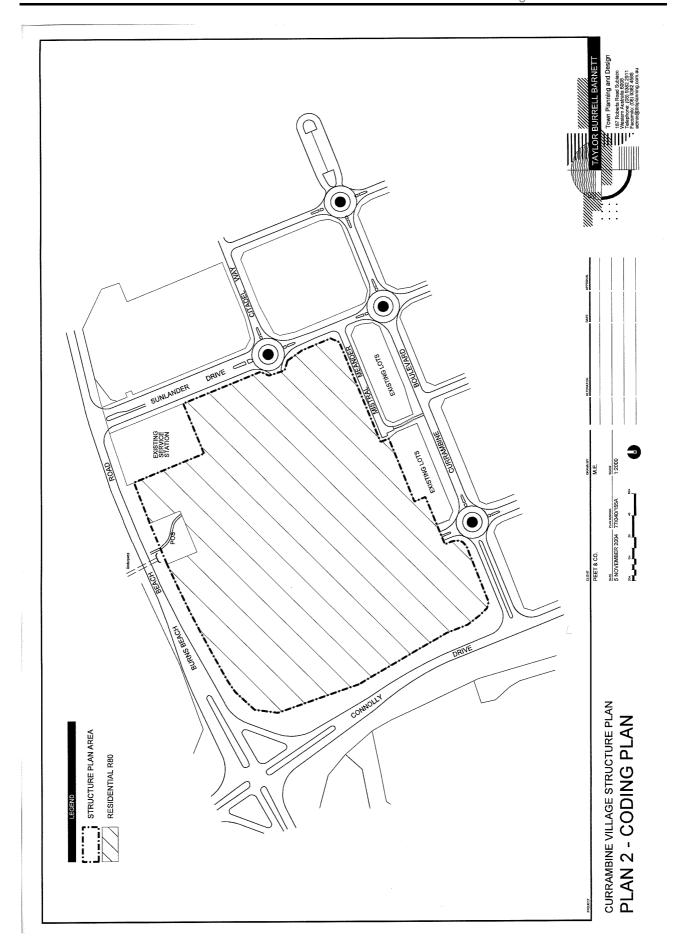
Page 13 18 May 2005

Attachment 2 Page 14 of 16



Page 14 18 May 2005

Attachment 2 Page 15 of 16

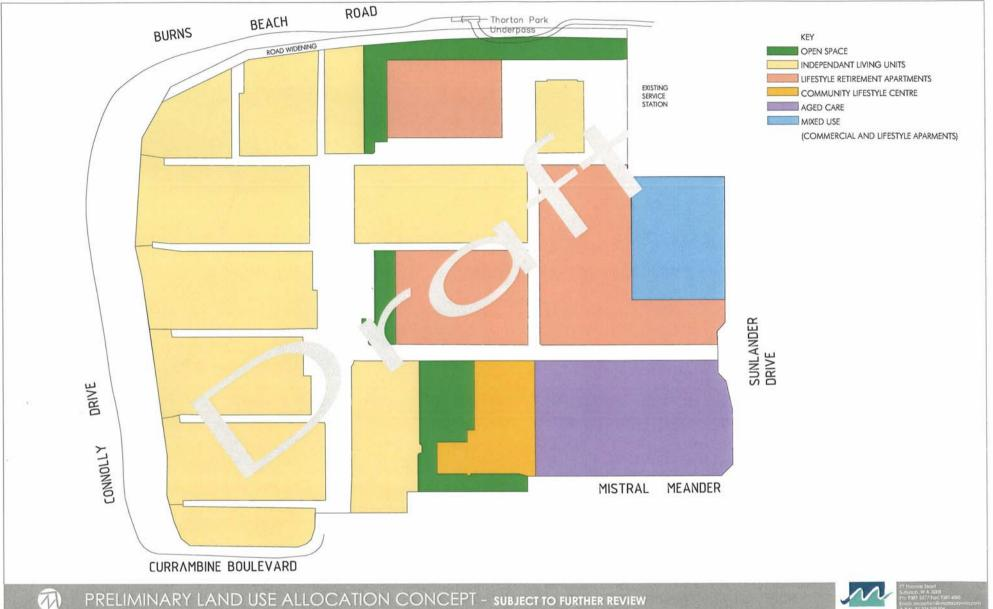


Page 15 18 May 2005

Attachment 2 Page 16 of 16



Page 16 18 May 2005



CURRUMBINE RETIREMENT ESTATE LOT 9018 & 9019 CNR BURNS BEACH ROAD CURRUMBINE DRIVE



ref: C278 CON 1A



Attachment 4 Page 1 of 3

TABLE 1 (CLAUSE 3.2) – THE ZONING TABLE

Abattoir	ZONES USE CLASSES	RESIDENTIAL	MIXED USE	BUSINESS	COMMERCIAL	CIVIC & CULTURAL	PRIVATE CLUBS/RECREATION	SERVICE INDUSTRIAL	SPECIAL RESIDENTIAL	RURAL
Aged or Dependent Persons' Dwelling	Abattoir	Х	Х	Х	Х	Х	Х	Χ	Х	Х
Amusement Facility/Parlour										
Ancillary Accommodation		Χ	Χ	D	D					
Aquaculture	•	D	Χ	Χ	Χ	Χ	Х	Χ		
Art Gallery		Χ	Χ	Χ	Χ		Х	Χ	Х	D
Bakery X D D D X X D X X D X X D X <td>Art Gallery</td> <td>Χ</td> <td>D</td> <td>Р</td> <td>Р</td> <td>Р</td> <td>Р</td> <td>Χ</td> <td>Х</td> <td>Α</td>	Art Gallery	Χ	D	Р	Р	Р	Р	Χ	Х	Α
Bakery X D D D X X D X X D X X D X <td></td> <td>Χ</td> <td>D</td> <td>D</td> <td>D</td> <td>Χ</td> <td>Х</td> <td>Р</td> <td></td> <td>Χ</td>		Χ	D	D	D	Χ	Х	Р		Χ
Beauty Parlour X P P P X D X X D D D N X X D D D D N X X D D D N X X D D P P P P P P P P P P P Y X	Bakery		D	D	D			D		Χ
Bed & Breakfast	Bank		Р	Р	Р		Х	Χ		Χ
Car Park X D P P P P P P N X X Car Wash X X D D X X P X X Caretaker's Flat/House D X X X D D D D D D D D X X X D D D D X	Beauty Parlour		Р	Р	Р		D			
Car Wash X X D D X X P X X Caravan Park A X	Bed & Breakfast		Р							
Caravan Park A X <t< td=""><td></td><td></td><td></td><td></td><td></td><td></td><td></td><td></td><td></td><td></td></t<>										
Caretaker's Flat/House D X	Car Wash									Χ
Cattery X X X X X X X D D Child Care Centre D D D D D D D X D X X D X										Χ
Child Care Centre D D D D D D X D X D X										
Cinema X X D D D X X X Cinema Complex X										
Cinema Complex X										Х
Civic Building D D D D P D X X X X X X D P D D X										Х
Club (Non-Residential) X X D P D D X X Communication Antenna D D D D D X X P D Communication Antenna D D D D X X D X D D X X D X D D X X D X <td colspan="2"></td> <td></td> <td></td> <td></td> <td></td> <td></td> <td></td> <td></td> <td>Х</td>										Х
Communication Antenna - Domestic P P D D X X P D Communication Antenna D D D D X X D X D D X D X D X D X D X										Х
Communication Antenna D D D X X D Concrete Batching Plant X <td></td> <td></td> <td></td> <td></td> <td></td> <td></td> <td></td> <td></td> <td></td> <td>X</td>										X
Concrete Batching Plant X										
Consulting Rooms D P P P D X X D X Convenience Store X D P P P X D D X X Corner Store X P P P X <td></td> <td></td> <td></td> <td></td> <td></td> <td>X</td> <td></td> <td></td> <td></td> <td></td>						X				
Convenience Store X D P P X D D X X Corner Store X P P P P X						X	X		X	X
Corner Store X P P P X X X X Costume Hire X D P P X X X X Department Store X X X D X							X			
Costume Hire X D P P X X D X X Department Store X X X X D X<										
Department Store X										
Drive In Theatre X										
Drive Through Food Outlet X X D D X X X X Dry Cleaning Premises X X D P X X P X X Education Establishment X D D D D D D D X X Equestrian Activity X										
Dry Cleaning Premises X X D P X X P X X Education Establishment X D D D D D D D X X Equestrian Activity X										
Education Establishment X D D D D D D X X Equestrian Activity X	<u> </u>									
Equestrian Activity X										
Equipment Hire X X D D X X D X X Fuel Depot X X X X X X X D X X D X X D X X D X X X D X X X X D X X X X P P X X P X										
Fuel Depot X D X X X X X D X X X X P P X X P X										
Funeral Parlour X X D D X X D X X Garden Centre X X P P X X P X X X X X P X<										
Garden Centre X X P P X X P X X Golf Course X X X X X D X X X Grouped Dwelling D D D D X X X X X Hairdresser X P P P X D X X X										
Golf Course X <th< td=""><td colspan="2"></td><td></td><td></td><td></td><td></td><td></td><td></td><td></td><td></td></th<>										
Grouped Dwelling D D D D X X X X X Hairdresser X P P P X D X X X										
Hairdresser X P P P X D X X X										
	•									
			D	D	D					

Attachment 4 Page 2 of 3

ZONES USE CLASSES	RESIDENTIAL	MIXED USE	BUSINESS	COMMERCIAL	CIVIC & CULTURAL	PRIVATE CLUBS/RECREATION	SERVICE INDUSTRIAL	SPECIAL RESIDENTIAL	RURAL
Hardware Store	Х	Х	D	Р	X	Х	D	Χ	Χ
Holiday Village/Resort	Х	X	X	X	Х	D	Χ	X	Х
Home Business – Category 1	Р	Р	Р	Р	Х	Х	Χ	Р	X X X
Home Business – Category 2	D	Р	Р	Р	X	Х	X	Р	X
Home Business – Category 3	Α	Р	Р	Р	X	Х	X	D	X
Hospital	X	X	D	D	D	X	X	X	X
Hotel	X	X	D	D	X	D	X	X	X X X X
Industry – Extractive	X	Х	Х	Х	Х	Х	X	X	X
Industry – General	X	Х	X	X	Х	Х	X	X	X
Industry – Hazardous	X	Х	X	X	Х	X	X	X	X
Industry – Light	X	X	X	X	Х	Х	Р	X	
Industry – Rural	X	X	X	X	Х	Х	D	X	X X X
Kindergarten	D	D	D	D	D	D	X	X	X
Landscape Supplies	X	X	X	X	X	X	D	X	X
Laundrette	X	X	Р	Р	X	X	Р	X	X
Laundry	X	X	D	D	X	X	Р	X	X
Liquor Store		X	D	Р	X	X	X	X	X
Lunch Bar	X	Р	Р	Р	X	X	D	X	X X X X X X X
Market (Retail)	X	X	D	D	X	X	X	X	X
Market Garden	X	X P	X P	X P	X D	X	X	X	X
Medical Centre						X		X	X
Milk Depot		X	X D	X D	X	D	D X	X	Λ ν
Motel Multiple Dwelling	X D	D	D	D	X	D	X	X	Λ ∨
Multiple Dwelling	X	Х	D	D	X	D		X	X
Night Club	D	D	D	D	D	Х	X	X	X
Nursing Home Office	X	Р	Р	Р	Х	X	<u>^</u> X	X	X
Open Air Display	X	Х	Х	Х	X	X	D	X	X
Park	D	D	D	D	D	D	D	D	D
Park Home Park	D	X	X	X	X	D	X	X	X
Place of Assembly	X	D	D	D	P	D	D	X	X
Place of Worship	X	D	D	D	P	D	D	X	X
Private Recreation	X	D	D	D	D	Р	X	X	X
Public Exhibition Facility	X	D	D	D	P	P	X	X	X
Reception Centre	X	D	D	Р	D	D	X	X	X
Recreation Centre	X	D	D	D	D	D	D	X	X
Residential Building	D	D	D	D	X	D	X	X	X
Restaurant		D	Р	P	D	D	X	X	A
Restricted Premises		X	X	D	X	X	X	X	X
Retirement Village		D	D	D	X	D	X	X	X
Rural Use	D X	X	X	X	X	X	X	X	P
Salvage Yard	X	X	X	X	X	X	D	X	X
Salvage Yard Service Station									_ ^

Attachment 4 Page 3 of 3

ZONES USE CLASSES		MIXED USE	BUSINESS	COMMERCIAL	CIVIC & CULTURAL	PRIVATE CLUBS/RECREATION	SERVICE INDUSTRIAL	SPECIAL RESIDENTIAL	RURAL
Shop	Χ	X*	X*	Р	Х	Χ	X	Χ	Χ
Showroom	Χ	Χ	Р	Р	Χ	Χ	Р	Χ	Χ
Single House	Р	Р	D	D	Χ	Χ	Χ	Р	Р
Special Place of Assembly	Χ	Χ	Χ	Χ	D	D	Χ	Χ	Χ
Sports Ground	X	Χ	Χ	Χ	D	D	Χ	Χ	Χ
Stables		Χ	Χ	Χ	Χ	D	Χ	Χ	Р
Storage Yard		Χ	Χ	Χ	Χ	Χ	D	Χ	Χ
Supermarket		Χ	Χ	Р	Χ	Χ	Χ	Χ	Χ
Take Away Food Outlet	Χ	Χ	Р	Р	D	D	Χ	Χ	Χ
Tavern	Χ	Χ	D	D	Χ	D	Χ	Χ	Χ
Theatre	Χ	Χ	Р	Р	D	D	Χ	Χ	Χ
Trade Display	Χ	Χ	Χ	Χ	Χ	X	D	X	Χ
Transport Depot		Χ	Χ	Χ	Χ	X	Р	X	Χ
Vehicle Repairs		Χ	Χ	Χ	Χ	Χ	D	Χ	Χ
Vehicle Sales/Hire Premises		Χ	D	D	Χ	Χ	Р	Χ	Χ
Vehicle Wrecking		Χ	Χ	Χ	Χ	Χ	Χ	Χ	Χ
Veterinary Consulting Rooms		Χ	Р	Р	Χ	Χ	Р	Χ	Α
Veterinary Hospital	Χ	Χ	D	D	Χ	Χ	Р	Χ	Α
Warehouse	Χ	Χ	D	Χ	Χ	Χ	Р	Χ	Χ

^{* -} refer to Clause 3.5.2 and/or Clause 3.6.3 for further information

For Zones which have not been listed in this table refer to:

- 3.11 The Centre Zone
- 3.12 The Urban Development Zone
- 3.17 The Special Use Zone

REVOCATION OF CURRAMBINE VILLAGE STRUCTURE PLAN SUMMARY OF SUBMISSIONS FROM ADVERTISING (CLOSED 5 OCTOBER 2006)

NO	NAME OF SUBMITTOR	DESCRIPTION OF AFFECTED PROPERTY	SUBMISSION SUMMARY	OFFICER'S COMMENTS
1	K Tan	2 Currambine Boulevard Currambine 6028	No objection; wishes to know what will be developed in future.	There are currently no details of the proposed future predominantly aged person's development on the site other than the concept plan attached to the Council report. However, under DPS2, aged persons' dwellings and a retirement village are "D" uses that require Council's approval, which may or may not include referral of the proposal to adjoining landowners for comment. Given that the subject site is extensive (5.2 hectares), highly visible and attracted significant discussion at Council when the proposal was previously considering for advertising, it is likely that a development application on this site would be advertised for public comment in due course.
2	A Minhaj	19 Currambine Boulevard Currambine 6028	No objection; wants single storey development, to protect privacy.	Any development provisions on residential land not contained within structure plans are covered by the provisions of the R-Codes. Two storey residential development is approvable under the current provisions of the R-Codes and within the limits of the City's relevant height policy. Privacy provisions are also included in the R-Codes to ensure a reasonable level of privacy for adjoining properties.
3	P Mah	15 Tryal Place Currambine 6028	Supports the proposal; requests retention of the existing brick wall.	There is a portion of high brick fencing located at the corner of Connolly Drive and Currambine Boulevard that extends for a portion of the length of the southern and western boundaries. The new landowner may wish to retain the fence, however the City could not require its retention as part of the future development of the site.
4	I Hudson	11 Tryal Place Currambine 6028	Objects on the basis of loss of views of trees beyond Kinross which will devalue her property; requests tree planting on her side of the street to improve outlook.	The subject land is private property that is to be eventually developed and existing views from surrounding properties will be altered Property valuations are not an issue on which the City officers are qualified to comment. Planting of verge trees is done by the City, or in conjunction with private development in some cases. The developer will however need to provide a landscape plan to the City for approval during the development approval stage. This plan would include any landscaping on road verges adjacent to the site which will be assessed in line with the City's overall plans.