




# Yellagonga Integrated Catchment Management Plan

201-4-5-2019



Please formally acknowledge the City of Joondalup and the City of Wanneroo if you use any of the content contained within the *Yellagonga Integrated Catchment Management Plan* 2015-2019.

Suggested citation:

City of Joondalup and City of Wanneroo, 2014, Yellagonga Integrated Catchment Management Plan 2015-2019, Perth, WA.

# **CONTENTS**

CON	TENTS	8	3
ABBF	REVIA	TIONS	4
EXEC	CUTIVE	ESUMMARY	5
1.0		INTRODUCTION	7
	1.1	YELLAGONGA REGIONAL PARK	7
	1.3	BACKGROUND	11
	1.4	YELLAGONGA INTEGRATED CATCHMENT MANAGEMENT PI 2019	
	1.5	STRATEGIC CONTEXT	14
2.0		YELLAGONGA CATCHMENT AREA	15
	2.1	INTRODUCTION	15
	2.3	HYDROLOGY	15
	2.4	WATER QUALITY	19
	2.5	BIODIVERSITY	24
	2.6	THREATENING PROCESSES	26
3.0		IMPLEMENTATION PLAN	33
	3.1	KEY FOCUS AREAS	33
	3.2	YICM PLAN 2015-2019 PROJECTS	34
	3.3	REPORTING AND REVIEW	35
4.0		PROJECT DETAILS	36
	4.1	JOINT PROJECTS	36
	4.2	INDIVIDUAL PROJECTS	48
	Appe	endix 1 – Key Achievements of YICM Plan 2014-2019 2009-2014	63
	Appe	67	
5.0		REFERENCES	72

# **ABBREVIATIONS**

ANZECC Australian and New Zealand Environment Conservation Council

ASS Acid Sulphate Soils

CCW Conservation Category Wetlands

CoJ City of Joondalup

CoW City of Wanneroo

DEC Department of Environment and Conservation

DER Department of Environment Regulation

DoW Department of Water

DPaW Department of Parks and Wildlife

DPS2 District Planning Scheme No. 2

ECU Edith Cowan University

EWR Ecological Water Requirements

EWSP East Wanneroo Structure Plan

LBS Local Biodiversity Strategy

LEP Local Environment Plan

LPP Local Planning Policy

MRS Metropolitan Region Scheme

NCCARF National Climate Change Adaptation Research Facility

WAPC Western Australian Planning Commission

WCP Water Conservation Plan

YICM Yellagonga Integrated Catchment Management

YRPM Yellagonga Regional Park Management

# **EXECUTIVE SUMMARY**

Yellagonga Regional Park is one of eleven eight regional parks within the Perth Metropolitan area and lies on the Swan Coastal Plain located approximately 20km north of Perth. Yellagonga Regional Park consists of a wetland chain including, from north to south, Lake Joondalup, Beenyup Swamp, Walluburnup Swamp and Lake Goollelal.<sup>1</sup>

The Yellagonga Regional Park (the Park) is jointly managed by the Department of Parks and Wildlife, and the Cities of Joondalup and Wanneroo (the boundary of which passes through these wetlands). Land tenure is also vested in the Conservation Commission of Western Australia and the Western Australian Planning Commission.

The Park's co-managers, the Cities of Joondalup and Wanneroo and the Department of Parks and Wildlife (DPaW) recognise that land use practices in the surrounding catchment, from both past and present activities, can have detrimental effects on the wetlands of the Yellagonga Regional Park and that it is the shared responsibility of the Park co-managers to address the threats impacting the health of the Yellagonga Catchment Area. Impacts include water quality and quantity entering the wetlands and threats to the ecological integrity and biodiversity of the Park.

In order to maintain and enhance the amenity, recreational, educational, scientific, and conservation values of Yellagonga Regional Park, for present and future generations, the Yellagonga Integrated Catchment Management Plan 2009-2014 (YICM Plan) was developed to provide a comprehensive and integrated approach to managing the Park. The Plan was developed following extensive consultation with and guidance from a Community Reference Group and Technical Working Group.

Part 1 of the YICM Plan document detailed the research and information collected during the development of the Plan and provided an assessment of both the Park and Catchment Area. Part 2 of the Plan was developed as an Implementation Plan with projects to be delivered within the Catchment to mitigate the key threatening processes and issues identified affecting Yellagonga Regional Park.

Following implementation of the Plan a detailed review of the Yellagonga Integrated Catchment Management Plan 2009-2014 was undertaken in April 2014 whereby progress made in delivering projects within the Plan was assessed. Following this review the Cities of Joondalup and Wanneroo commenced development of the Yellagonga Integrated Catchment Management Plan 2014–2019.

This Yellagonga Integrated Catchment Management Plan (YICM Plan) 2014–2019 provides a holistic and strategic direction for the two Cities to continue to implement a wide range of initiatives aimed to conserve the ecological values of the Yellagonga Regional Park.

Extensive historical and technical information regarding the Yellagonga Catchment Area is contained within the YICM Plan 2009-2014 Part 1 Technical Report. This new YICM Plan

\_

<sup>&</sup>lt;sup>1</sup> CALM *et al* (2003)

2015-2019 builds on the previous YICM Plan 2009-2014 with a focus on the implementation process with new and ongoing projects being identified that will be implemented over the life of the Plan.

A range of threats to the long-term viability of Yellagonga Regional Park remain, including the drying climate trend, poor water quality, invasive flora and fauna species, wildfires, disease spread, urban encroachment, remaining traditional stormwater drainage, habitat degradation and fragmentation.

Significant progress has been achieved over the past five years to address the key threats to the Park. Key achievements include:

- Regular water quality monitoring and collation of water quality data.
- The delivery of wide ranging community education and ecotourism initiatives.
- Coordinated pest animal control and conservation maintenance schedules.
- Further policy and plan development to direct management actions within the Yellagonga Catchment such as the City of Joondalup's City Water Plan and the City of Wanneroo's Local Planning Policy 4.4: Urban Water Management.

However in order to provide ongoing, conservation gains across the Yellagonga Catchment Area further long term management strategies are required as well as commitment and collaboration from the two Cities and the Department of Parks and Wildlife. The Yellagonga Integrated Catchment Management Plan 2009-2014 provides the Park's co-managers with detailed direction required to manage the Catchment Area in a sustainable manner to ensure the long term protection of the Park for future generations.

The YICM Plan 2015-2019 will be implemented by the Cities of Joondalup and Wanneroo with significant input and liaison with the DPaW.

# 1.0 INTRODUCTION

#### 1.1 YELLAGONGA REGIONAL PARK

Yellagonga Regional Park (henceforth referred to as "the Park") is one of eleven eight Regional Parks within the Perth Metropolitan area and lies on the Swan Coastal Plain located approximately 20km north of Perth.

There are a diversity of interests associated with the Yellagonga Catchment and Regional Park – from residential landowners to those with commercial enterprises and those who use this area for personal recreation, aesthetic enjoyment, historical and Aboriginal / European cultural heritage — both Aboriginal and European, and those who appreciate the Park for its intrinsic environmental values.

In order to maintain and enhance amenity, recreational, scientific, educational and conservation values of the Park for present and future generations, an integrated catchment approach has been undertaken to provide a comprehensive and integrated approach to managing the Park.

# 1.1.2 Yellagonga Catchment Area

All water bodies, whether a wetland, lake or river, receive water from the surrounding area. This area from which water flows into the water body is known as the catchment. Effective management of a water body requires management of the surrounding catchment. Integrated catchment management is about balancing use of the land, water and biological resources within a catchment, in a sustainable manner, by encouraging co-operation and co-ordination at all levels of government, in collaboration with the whole community on management of these resources.<sup>2</sup>

By taking an integrated catchment management approach, the Cities of Joondalup and Wanneroo and the DPaW recognise that activities outside of the Park and its wetland area will impact on the ecological integrity and biodiversity of the Park, particularly through the movement of groundwater, surface water and stormwater. Any land use within the catchment will impact to some extent on the quality and quantity of water entering the Park's wetlands, as well as impacting on floristic and faunal communities within the Park. The catchment has a diverse range of land uses comprised of residential developments, market gardens, aged care, grassland, orchards, poultry farms, horse agistment, pine tree lots, plant nurseries and various commercial developments (car yards, service stations, shopping centres etc), all of which can impact on the Park.

The Park consists of a wetland chain including, from north to south, Lake Joondalup, Beenyup Swamp, Walluburnup Swamp and Lake Goollelal.<sup>3</sup>

-

<sup>&</sup>lt;sup>2</sup> Bunny and Mouritz (1995)

<sup>&</sup>lt;sup>3</sup> CALM *et al* (2003)



Figure 1 Location of the Yellagonga Regional Park<sup>4</sup>

The health of the Park and its wetlands is of high importance to both the local and wider communities as well as the stakeholders and organisations responsible for the management of the Park. The Park is identified as having significant regional value, particularly for:

- Providing habitat for flora and fauna including iconic local species such as the Longnecked Turtle, Carnaby's Black-Cockatoo and Graceful Sun-moth;
- Improving ecological function such as air quality, carbon capture, and soil health;
- Decreasing erosion, salinity, water pollution and noise pollution; and
- Providing opportunity for recreational and cultural experiences.

In order to maintain and enhance amenity, recreational, scientific, educational and conservation values of the Park for present and future generations, an integrated catchment approach has been undertaken to provide a comprehensive and integrated approach to managing the Park.

\_

<sup>&</sup>lt;sup>4</sup> CALM *et al* (2003)

# 1.1.3 Tenure and Management Arrangements

The Yellagonga Regional Park is composed of land that is owned or managed by a number of different bodies including the Department of Parks and Wildlife (DPaW), City of Joondalup, City of Wanneroo, Conservation Commission of Western Australia and the Western Australian Planning Commission. There is also a small portion of land that remains privately owned with individual landholders responsible for the management of their own property. <sup>5</sup>

The DPaW is responsible for managing areas of the Park vested in the Conservation Commission of Western Australia as well as land owned by the WA Planning Commission under a management agreement and for the overall coordination of the Park's management in accordance with the Yellagonga Regional Park Management (YRPM) Plan 2003-2013. The Cities of Joondalup and Wanneroo manage areas of the Park that are vested in them in accordance with the Management Zones outlined within the YRPM Plan 2003-2013.

While the land tenure for the Park is varied (see Figure 2), the integrated management of the Park is shared by the DPaW and the Cities of Joondalup and Wanneroo. The comanagement of the Park is guided by the YRPM Plan 2003-2013. Additionally a Memorandum of Understanding between the City of Joondalup and City of Wanneroo was developed under the YICM Plan 2009-2014 which outlines the key responsibilities for the two Cities in regard to the implementation of integrated catchment management activities.

In addition, there are a number of community groups, including conservation groups who have input into the management of the Park.

\_

<sup>&</sup>lt;sup>5</sup> CALM *et al* (2003)

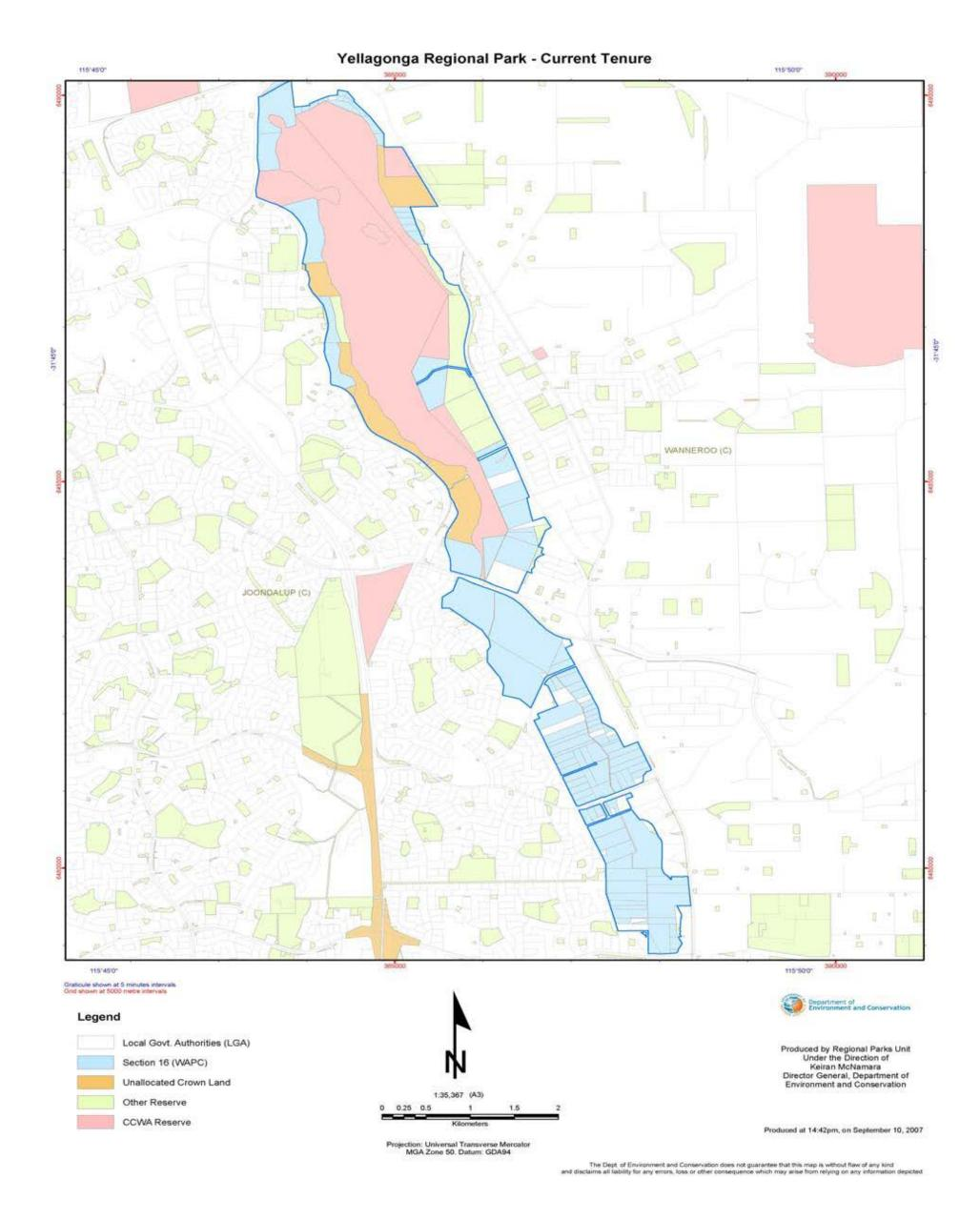


Figure 2 Land Tenure in Yellagonga Regional Park

#### 1.3 BACKGROUND

This current Yellagonga Integrated Catchment Management (YICM) Plan 2015-2019 has been developed within the context of the previous YICM Plan 2009-2014 and the Yellagonga Regional Park Management (YRPM) Plan 2003-2013. The sections below provide background information on these previous plans and how they relate to the current YICM Plan 2015-2019.

# 1.3.1 Yellagonga Regional Park Management Plan 2003-2013

The YRPM Plan 2003-2013 was developed by the then Department of Conservation and Land Management (now DPaW) and the Cities of Joondalup and Wanneroo, "to provide broad direction for the protection and enhancement of the conservation, recreation and landscape values of Yellagonga Regional Park". One of the 'High Priority' strategies proposed in the Management Plan was the preparation of an integrated catchment management plan which was to be consistent with the overall direction of the YRPM Plan 2003-2013. <sup>6</sup>

The YICM Plan 2015-2019 addresses the activities being undertaken within the catchment that affect the Park, while management of the Park itself is guided by the YRPM Plan 2003-2013.

The YRPM Plan 2003-2013 is still considered current in its content and management strategies and therefore is still being utilised to guide the management of the Yellagonga Regional Park.

### 1.3.1 Yellagonga Integrated Catchment Management Plan 2009-2014

The development of the YICM Plan 2009-2014 and associated catchment management projects was initiated through a Partnership Agreement between the Cities of Joondalup and Wanneroo, who jointly funded the project, and involved considerable input from the community and key stakeholders. This included two community workshops and the establishment and involvement of a Community Reference Group and a Technical Working Group. Key stakeholders included Friends of Yellagonga, Edith Cowan University, the then Department of Environment and Conservation (now DPaW) and the Department of Water (DoW).

Key outcomes from the community consultation process that informed the development of the YICM Plan 2009-2014 were the identification of key threats (see Figure 3) and the development of a community vision (see Figure 4). Further details of the community consultation process and outcomes can be found in the YICM Plan 2009-2014.

-

<sup>&</sup>lt;sup>6</sup> CALM *et al* (2003), pp.1-2

#### KEY THREATS TO YELLAGONGA REGIONAL PARK IDENTIFIED IN THE YICM PLAN 2009-2014

- 1. Contaminants
- 2. Inappropriate infrastructure
- 3. Urbanisation (development and planning)
- 4. Climate change and hydrology
- 5. Weeds
- 6. Impacts of introduced animals and pests
- 7. Lack of community education and awareness
- 8. Incidences of vandalism and rubbish dumping
- 9. Habitat destruction and fragmentation
- 10. Lack of understanding of fauna populations
- 11. Disease

Figure 3 Key threats identified in the YICM Plan 2009-2014

#### VISION STATEMENT

That activities in the catchment will support and give rise to:
"the conservation and rehabilitation of an endemically bio-diverse, quality, and sustainably managed Regional Park with the necessary infrastructure for the enjoyment and education of the whole community."

Figure 4 Vision Statement developed for the YICM Plan 2009-2014 by the Community Reference Group

The YICM Plan 2009-14 comprised two parts. Part 1 provided a technical report on the research and information collected during the two-year planning process and provided an assessment of the health of the Park and the Catchment Area. Part 2 provided an Implementation Plan and included 18 projects to be implemented within the Catchment over the life of the Plan to mitigate the key threatening processes and issues identified within the Yellagonga Regional Park.

With the implementation of the YICM Plan 2009-2014 scheduled for completion at the end of the 2013-2014 financial year, a review of the Plan and its implementation has been undertaken. This review has measured progress towards the completion of projects, identified key achievements and has guided the development of the YICM Plan 2015-2019.

Substantial progress has been made in implementing projects within the YICM Plan 2009-2014. Full details of the progress of projects are provided in Appendix 1.

# 1.4 YELLAGONGA INTEGRATED CATCHMENT MANAGEMENT PLAN 2015-2019

Following the implementation and review of the YICM Plan 2009-2014 a new Plan to guide management of the Yellagonga Catchment has been developed. The YICM Plan 2015-2019 builds on the progress made during implementation of the previous Plan and provides further management recommendations to ensure the long term protection of the Yellagonga Regional Park with a focus on addressing the current and future impacts of climate change.

### 1.4.1 Aim and Objectives of the Plan

The aim of the YICM Plan 2015-2019 is to provide a holistic and long-term strategic plan to improve catchment health and protect the diverse values of the Park.

The objectives of the YICM Plan 2015-2019 are:

- Objective 1: To build upon the achievements, experiences and outcomes of the YICM Plan 2015-2019 and continue to implement an integrated and effective approach to catchment management.
- Objective 2: To work in partnership with key stakeholders to improve catchment management and protect and enhance the ecological values of the Yellagonga Regional Park.
- Objective 3: Ensure positive environmental, social and economic outcomes for the Yellagonga Regional Park and its wetlands.
- Objective 4: Consider the long term protection of the Yellagonga Regional Park with a focus on addressing the current and future impacts of climate change.

# 1.4.2 Scope of the Plan

The YICM Plan 2009-2014 aims to build upon the outcomes of the previous Plan to provide a guide for continuing to implement an integrated catchment management approach for the Yellagonga Catchment Area. As such the YICM Plan 2015-2019 will:

- Continue to use the outcomes of the original community consultation process and technical review of scientific literature to inform its implementation;
- Provide a brief overview of the Yellagonga Catchment and its environmental condition;
- Outline key achievements from the implementation of the YICM Plan 2009-2014;
- Identify new and ongoing projects that continue the integrated catchment management approach; and
- Provide opportunity for stakeholder and community input into the delivery of projects within the YICM Plan 2015-2019.

Responsibility for implementation of the YICM Plan 2015-2019 lies primarily with the Cities of Wanneroo and Joondalup. The DPaW is a key partner in the delivery of a number of projects within the Plan that relate to the health of ecosystems within Yellagonga Regional Park. The implementation of the Plan will be more effective if strong partnerships with other government bodies including DPaW, educational institutions and the local community are

maintained.

In 2013 the Yellagonga Catchment Working Group, comprised of representatives from the Cities of Joondalup and Wanneroo and DPaW, was established to assist communications and commitment in working collaboratively on the YICM Plan. The Yellagonga Catchment Working Group focuses on key projects requiring collaboration from the three managing agencies.

#### 1.4.3 Structure of the Plan

The YICM Plan 2015-2019 is comprised of four sections.

Section 1 Introduction - provides an introduction to the Plan including aim and objectives, background to the Plan's development, scope and strategic context to the Plan.

Section 2 Yellagonga Catchment Area - provides an overview of the Yellagonga Catchment and its hydrology, water quality, biodiversity and threatening processes. However it does not replace the extensive literature review contained within the YICM Plan 2009-2014.

Section 3 Implementation Plan – outlines five Key Focus Areas of the Plan, identifies issues and objectives and details a project-based implementation framework with specific catchment management projects to be implemented over the life of the Plan to achieve the stated objectives. These include joint projects, delivered in partnership by the Cities of Joondalup and Wanneroo, and individual projects that are implemented by either the City of Joondalup or the City of Wanneroo.

Section 4 Project Details – details each of the projects identified in Section 3 including project description, scope and approach.

### 1.5 STRATEGIC CONTEXT

The management of the Yellagonga wetlands catchment and the implementation of the YICM Plan 2015-2019 needs to consider the strategic context in which it operates including international legislation, Federal policy and legislation, State policy and legislation, regional policy and local law and policy. Details of the relevant local, State and Federal plans and strategies are provided in Appendix 2.

# 2.0 YELLAGONGA CATCHMENT AREA

#### 2.1 INTRODUCTION

The Park catchment lies on the Swan Coastal Plain and is located approximately 20 km north of central Perth. The surface water catchment area impacting on the Park is estimated to cover an area of approximately 4000 hectares. The catchment is linked to the Park by surface flows via drainage infrastructure and groundwater flows. The catchment encompasses land on either side of the Park located in the Cities of Joondalup and Wanneroo and includes medium to high-density residential, commercial and light industrial development interspersed with green areas. Lakes Joondalup and Goollelal, and the swamps Beenyup and Walluburnup, are the receiving aquatic environments for water from this catchment via surface and groundwater flows.

Climate of the Swan Coastal Plain is described as being Mediterranean characterised by long hot dry summers and a shorter period of wet winter months. The annual mean maximum temperature is 24.4°C and the annual mean minimum temperature is 12.1°C. The hottest months are January (average of 31.7°C) and February (average of 31.9°C). The mean annual rainfall is 772.8mm with the wettest months being June (160.1mm) and July (156.8mm).<sup>8</sup>

Soils and geology of the Perth metropolitan north-west corridor have been described by McArthur and Bartle (1975-76). They describe the Park and catchment as lying over quaternary deposits known as the Spearwood Dune System, which presents as a low hilly and undulating landscape. The wetlands and surrounding catchment lies predominantly over Spearwood sand with some areas of Karrakatta limestone and Karrakatta sand. The Spearwood sands consist of some limestone outcrops with shallow brown soils and the Karrakatta limestone is characterised by bare limestone or shallow siliceous or calcareous sand over limestone. The Karrakatta sand is yellow and limestone usually lies beneath this layer. <sup>9</sup>

A brief outline of the features of the Yellagonga Catchment and Regional Park are detailed below. Full details of the key components of the Yellagonga Catchment can be found in the YICM Plan 2009-2014 Part 1 Technical Report.

# 2.3 HYDROLOGY

# 2.3.1 Groundwater flow and levels

Groundwater flows from northeast to southwest across the Swan Coastal Plain towards the Indian Ocean. <sup>10</sup> Inputs into the groundwater from land uses many kilometres to the east could eventually see impacts on the Park's wetlands. While a groundwater catchment boundary has not been developed, strategies can still be developed to address potential land use impacts on groundwater - particularly given the high groundwater recharge rates

<sup>&</sup>lt;sup>7</sup> Ove Arup and Partners (1994)

<sup>&</sup>lt;sup>8</sup> Bureau of Meteorology (2014)

<sup>&</sup>lt;sup>9</sup> McArthur and Bartle (1975-76)

<sup>&</sup>lt;sup>10</sup> Department of Environment (2004)

found on the Gnangara Mound. The highest recharge rates occur over the Gnangara Mound, and range from 15-20 percent, reaching as high as 40 percent of rainfall as total net recharge, <sup>11</sup> which highlights the rapidity that any contaminants from landuse over the Gnangara Mound may leach to groundwater.

Steep groundwater gradients occur to the east and west of the lake system and are steepest on the west side of the wetland system, becoming shallow heading west towards the ocean.<sup>12</sup> Given the relatively slow rate of groundwater flow, residence time of groundwater has implications for pollutant concentrations held within the lake systems.

#### 2.3.2 Surface Water

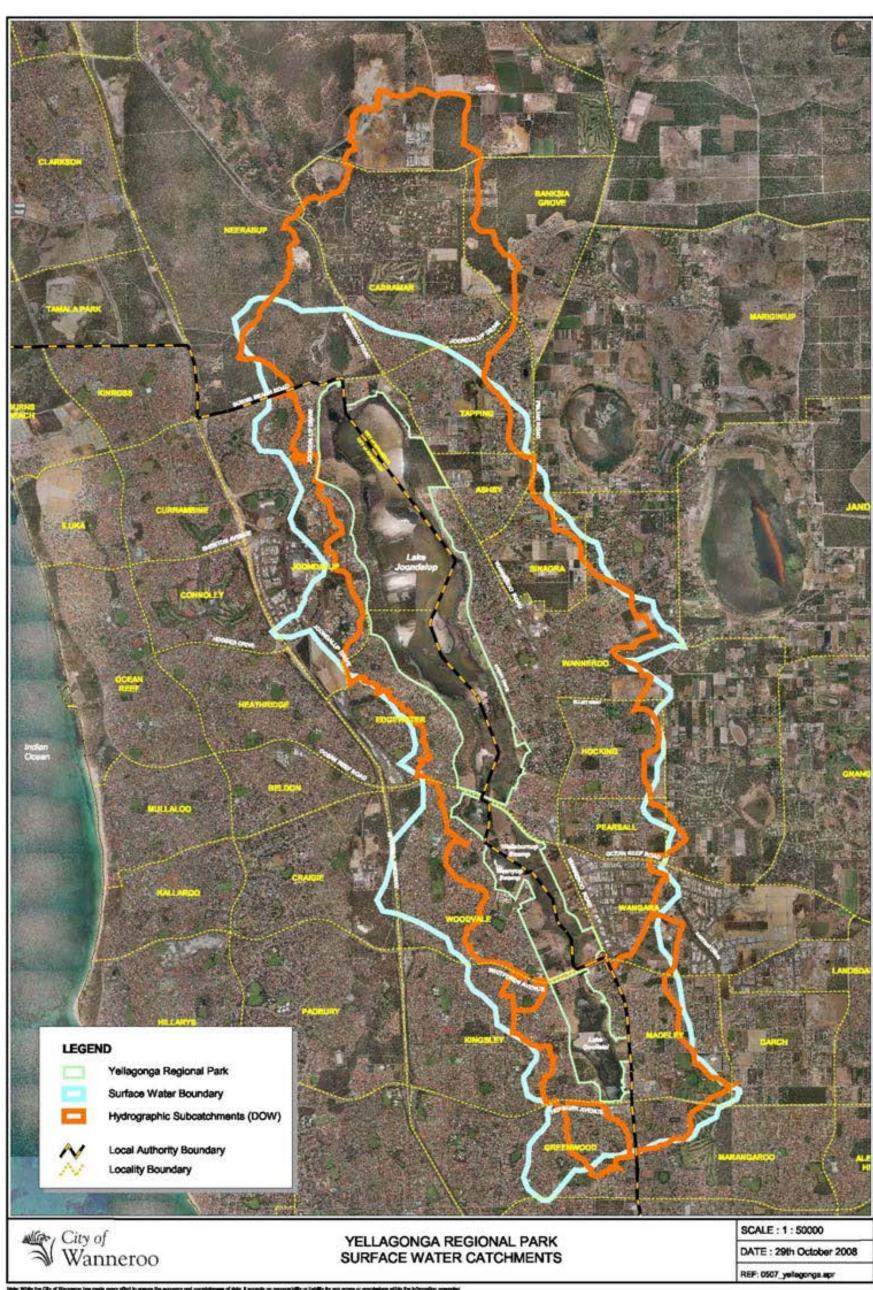
Wetlands on the Swan Coastal Plain are generally surface expressions of an unconfined aquifer with water levels reflecting the rising and falling groundwater levels. <sup>13</sup> In the past, Lakes Joondalup and Goollelal have fluctuated and followed natural cycles of drying and filling, displaying patterns of long-term seasonal fluctuations according to climatic conditions. <sup>14</sup> However in more recent times, Hamann (1992) suggests the wetlands are not exact surface expressions of the Gnangara groundwater system due to seasonal fluctuations in wetland depth that does not match seasonal changes in the groundwater table. The research has suggested that since urbanisation post 1975, an increasing volume of surface water has entered the wetlands via impervious and cleared surfaces, resulting in deeper lake systems. The drying climate trend however, indicates that there will be reduced surface water expression from groundwater and rainfall. Figure 5 provides an indicative surface water catchment boundary and the three Department of Water hydrographic subcatchments for Yellagonga Regional Park.

<sup>&</sup>lt;sup>11</sup> Department of Water (2008a)

<sup>&</sup>lt;sup>12</sup> Congdon (1979)

<sup>&</sup>lt;sup>13</sup> Allen (1976)

<sup>&</sup>lt;sup>14</sup> Hamann (1992)



hide Wide to City of Reviews has made every shall be expressed an expression of side. I except an expression of being to any every of antidates with At authors, with integers, and topographs side for any expression or expression in the LANCONTE.

At incharacter, in the Antidates of the companies to any expression of the LANCONTE.

At incharacter, it is invalidated this companies to expression to the Tay CEPT of MATTIR.

Surface flow through the Park's wetlands moves from south to north, but, as this habitat is now separated by roads dividing it into three sections; culverts and tunnels have been constructed to enable the surface water flow to mimic the natural hydrological regime. Water drains from Lake Goollelal into Walluburnup Swamp via a culvert under Hocking Road and Whitfords Avenue and flows north into Beenyup Swamp. Ocean Reef Road bisects Lake Joondalup into north and south sections. Flow between the two sections only occurs during the winter months via a culvert. There is no surface outflow from this wetland chain but outflow occurs via groundwater in an east to west direction. <sup>15</sup>

#### 2.3.3 Drainage

In a natural system, rainfall would infiltrate directly to groundwater with limited overland flow to wetlands. However, urbanisation has resulted in constructed roads and other impervious surfaces, with traditional piped drainage networks and altered topography causing a significant alteration to the natural hydrological regime. For the Park's wetlands, urbanisation has resulted in increased surface water run-off through drainage networks, bringing with it polluted water. <sup>16</sup>

In the current climate of diminished rainfall, increased evaporation and a reduction in recharge to groundwater, impervious surface contributions can be viewed as vital arterial flows for many wetlands, however the wetland ecology would require uncontaminated water entering the lakes.

#### 2.3.4 Stormwater Drains

Stormwater drains are known to contribute significant nutrient loads into wetlands. There are 36 drainage outfalls into the Park, including piped outfalls, swales, sumps, and constructed wetlands. The City of Wanneroo (CoW) manages 22 drains, and the City of Joondalup (CoJ) manages 14. Main Roads Western Australia also manages drains and sumps along Wanneroo Road. Several of these drains feed directly into City of Wanneroo drains, which eventually lead to the Park's wetlands.

The City of Joondalup upgraded all outfalls within the City's boundaries that discharged directly into the Yellagonga Wetlands prior to the previous YICM Plan 2009-2014. This involved redirecting outfalls away from the wetlands with filtering systems. Although the remaining stormwater catchment points are sumps that do not discharge directly into the Park's wetlands, the City has identified the upgrade of these sumps in the Stormwater Drainage Program – Sump Beautification Program to consider for best environmental outcome.

Wangara Sump has been identified as the highest priority for upgrade amongst all stormwater infrastructure on the eastern side of Yellagonga Regional Park. The upgrade of the Wangara Sump is being split into 2 stages, with stage 1 having been constructed and stage 2 currently in the design phase as of the time of writing this reviewed Plan.

The City of Wanneroo commenced the retrofitting of stormwater infrastructure in 2009, beginning with the Wangara Industrial Area. Further upgrades to the stormwater

<sup>16</sup> Kobryn (2001)

-

<sup>&</sup>lt;sup>15</sup> Ove Arup and Partners (1994)

infrastructure are scheduled to commence over the next few years within the surface water catchment of the Yellagonga wetlands.

#### 2.4 WATER QUALITY

#### 2.4.1 Pollutants

Contaminants such as heavy metals, surfactants, hydrocarbons, nutrients, suspended solids, litter and pesticides are common substances in urban wetlands. <sup>17,18,19</sup> Pollutants and contaminants enter the Park's wetlands via stormwater run-off, groundwater flow and, to a lesser extent, rainfall.

Key water quality issues arising from pollutants that can impact on the Park's wetlands include:

- Nutrient enrichment resulting in eutrophication, algal blooms and midge outbreaks.
- Pollutants from toxicants (heavy metals, petroleum products, pesticides and herbicides, industrial and household chemicals) can cause compromised immune systems for wetland fauna, mutations, hormone disruption, reproductive interference, poisoning, injury, and death.
- Pollutants bound to sediments can be re-released in water leading to the mobility of these contaminants throughout food chains with unknown effects of bio-accumulation on wetland fauna. For example heavy metals are mobilised under acidic conditions.
- Sedimentation and suspended solids reduce light penetration leading to restricted plant growth and smothering of flora and fauna.
- Litter is unsightly and can reduce light reaching some plants, with unknown effects of dyes and chemicals from printed materials, and possible choking / ingestion hazards for some wetland fauna such as freshwater turtles and avian fauna.

The legacy issues of past land uses are considered to have an ongoing adverse impact on the Park's wetlands; these include market and commercial gardens, poultry industries and septic tanks. See Figures 6 and 7.

\_

<sup>&</sup>lt;sup>17</sup> Davis *et al* (1993)

Bunny and Mouritz (1995)

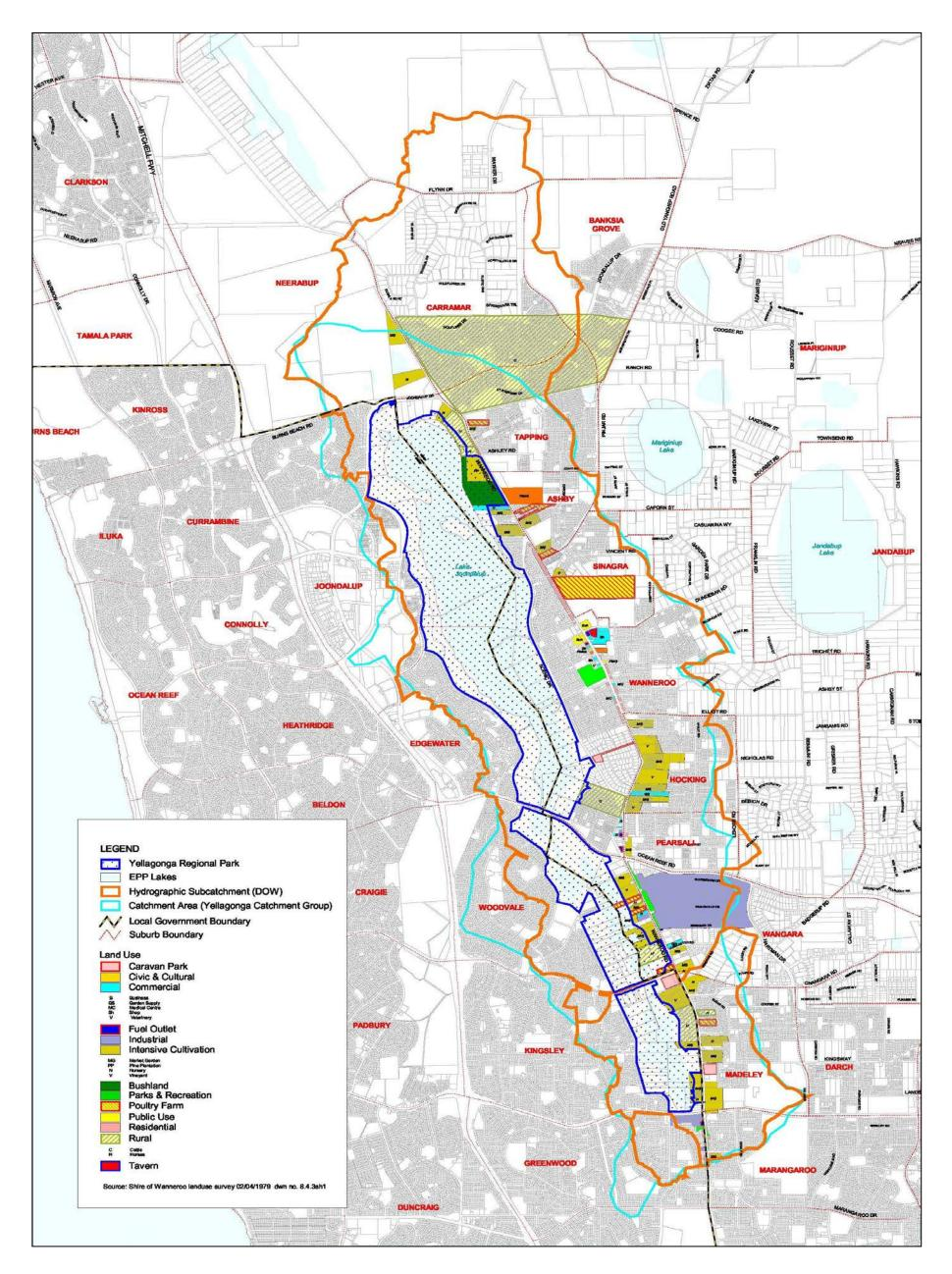


Figure 6 Past Land Uses to the East of Yellagonga Regional Park in 1979

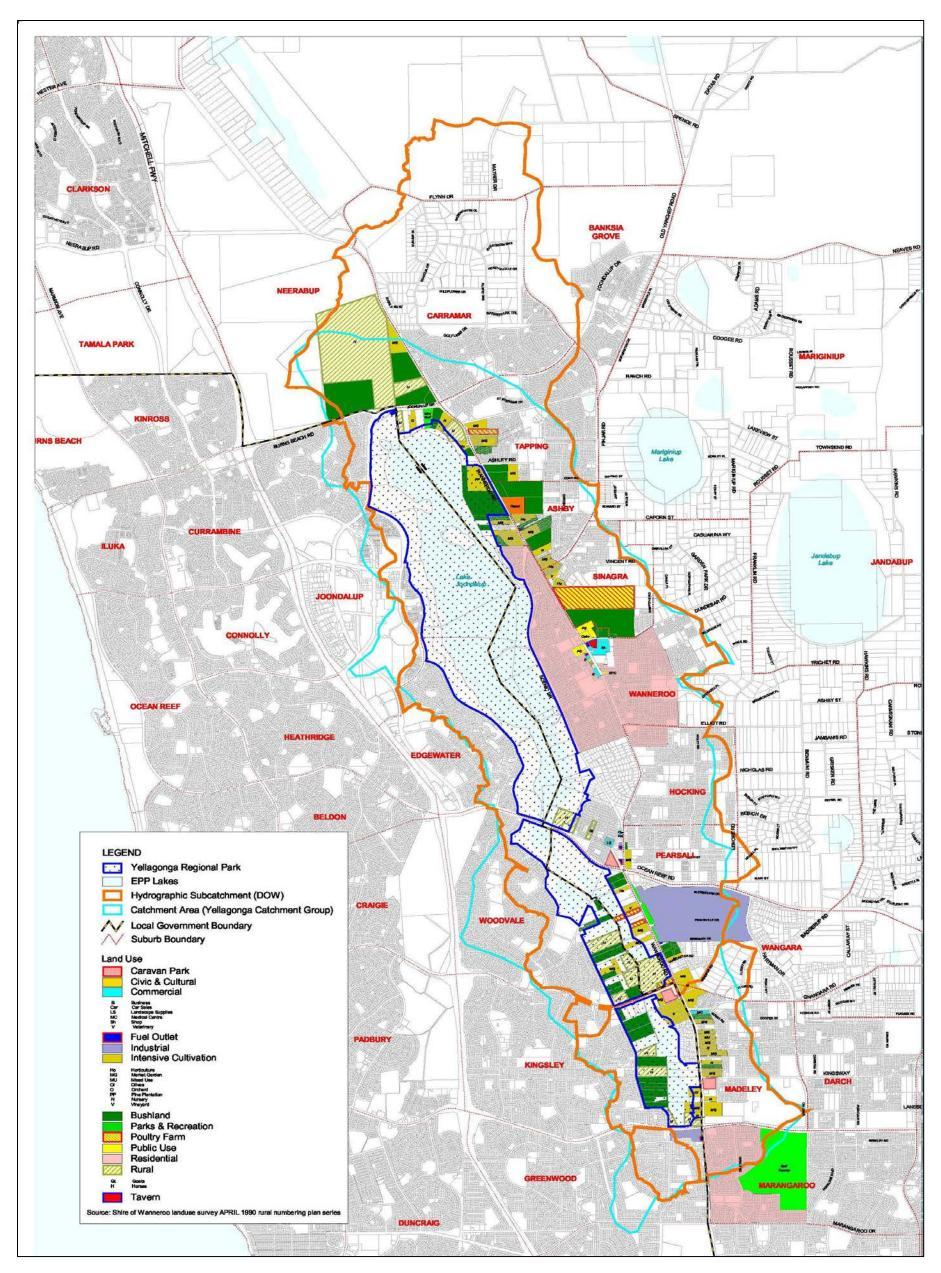


Figure 7 Past Land Uses to the East of Yellagonga Regional Park in 1990

The Wangara Industrial Area is a current land use that may potentially have an adverse impact on the water quality of the Park's wetlands. Untreated stormwater has been draining into a compensating basin on the boundary of Walluburnup Swamp. The stormwater drainage infrastructure in this industrial area is in the process of being retrofitted in order to filter and redirect stormwater away from the Yellagonga Wetlands. Other present land uses include market gardens, septic tanks, diverse commercial uses, residential areas and the high use major and minor roads, which surround the Park. Some drainage subcatchments accommodate significantly more potentially polluting land uses than others as indicated in Figure 8. Pollutants potentially arising from these land uses can also enter the Yellagonga wetlands via groundwater movement.

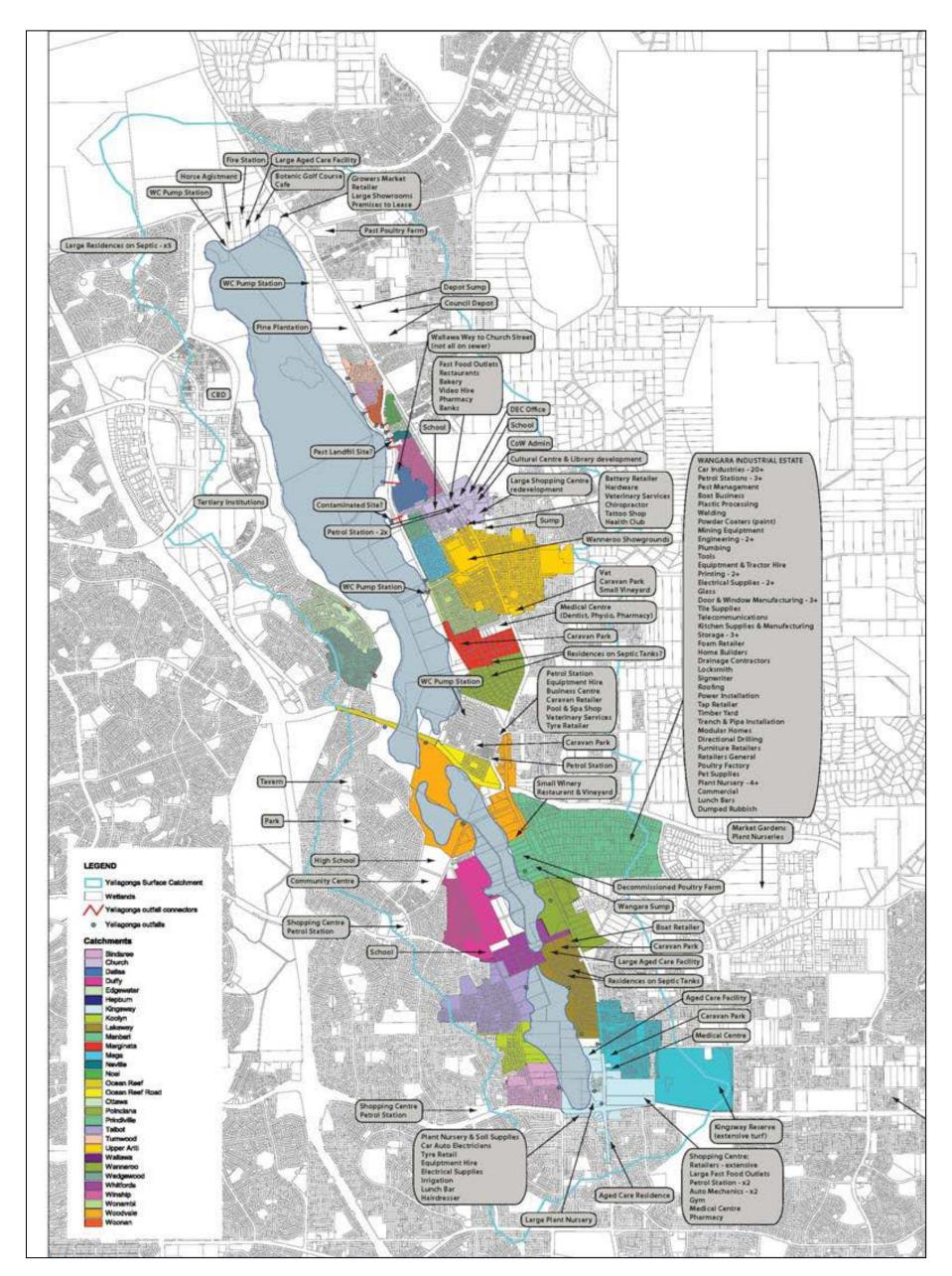


Figure 8 Drainage Sub-catchments in the Yellagonga Catchment Mapped 2008

# 2.4.2 Monitoring

Further research and monitoring programs of surface and groundwater quality have been undertaken in the Park and in the surrounding catchment by the Edith Cowan University Centre for Ecosystem Management for the YICM Plan 2009-2014 Water Quality Monitoring Program and the Midge Steering Group Partnership research projects.

The monitoring and research have continued to indicate high concentrations of nutrients and heavy metals in the surface and groundwater of the Yellagonga Wetlands that have exceeded the Australian and New Zealand Environment Conservation Council (ANZECC) guideline values (risk to environment). Groundwater has been identified as a major source of nutrients and some metals into the Yellagonga Wetlands, particularly through Beenyup Swamp.

The source of metals around a drain site north of Whitfords Avenue has been identified as being from acid sulphate soils and also from Lake Goollelal where low water levels have resulted in some acidification of the Lake's sediments.

On the ground initiatives have commenced following recommendations from the Edith Cowan University Centre for Ecosystem Management including a site specific acid sulphate soils investigation. Other recommendations to improve water quality that are under consideration include:

- A vegetated bund in the southern section of Lake Joondalup.
- Artificial water maintenance of Lake Goollelal.

The Yellagonga Water Quality Monitoring Program is proposed to continue in the YICM Plan 2015-2019 to provide consistent and comprehensive water quality data, analyses and recommendations upon which sound management decisions can be made.

#### 2.5 BIODIVERSITY

# 2.5.1 Flora

The vegetation communities within the Park have been identified as nine wetland communities (consisting of sedgelands, woodlands, open and closed forests) and five dryland communities (consisting of open and closed forest as well as woodlands). Much of the remnant vegetation has been altered with only a small area identified as in pristine condition in the northern-most section of the Park found in the *Melaleuca rhaphiophylla / Eucalyptus rudis* closed forest community. Weeds remain a key threat in the Park.<sup>20</sup>

Three types of emergent vegetation exist within the park – *Baumea articulata, Schoenoplectus validus* and the introduced giant reed *Typha orientalis* which is a key threat to native rush communities – particularly in Lake Joondalup and Walluburnup Swamp.<sup>21</sup>

Fringing vegetation around the wetlands is fragmented, with some decline in *Eucalyptus rudis* and *Melaleuca rhaphiophylla* observed at Lake Goollelal as well as Lake

<sup>21</sup> CALM et al (2003)

\_

<sup>&</sup>lt;sup>20</sup> Regeneration Technology (2002)

Joondalup<sup>22</sup>. Weed invasion is also evident in the understorey, such as the highly invasive introduced grasses Kikuyu (Pennisetum clandestinum), Buffalo (Stenotaphrum secundatum) and Couch (Cynodon dactylon).<sup>23</sup>

A high proportion of the dryland vegetation that once surrounded the Park has been cleared in order to support past and existing land uses such as agriculture and residential development. Tuart-Jarrah-Marri (Eucalytus gomphocephala - Eucalyptus marginata -Corymbia calophylla) open forest exists as a patchy distribution in the west with some open forest to the north east of Lake Joondalup, with scattered Tuarts to the east of Walluburnup and Beenyup Swamps and northeast of Lake Goollelal. Banksia, Jarrah and Marri exists in an open forest along much of the southeastern shore of Lake Joondalup with large areas cleared for recreational landscape along the eastern shores of Walluburnup and Beenyup Swamps and Lake Goollelal. 24

#### 2.5.2 Fauna

A formal register of fauna in the Park does not currently exist, however, it is known that within the surface water catchment boundary, at least seven sites with threatened fauna have been identified and many others further east of the boundary have been listed by the DPaW. Two sites have been identified with threatened fauna within the Park.

Three snake species have been sighted in the Park - Tiger snake (Notechis scutatus). Carpet python (Morelia spilota) and Dugite (Pseudonaja affinis). 25 Five lizard species have also been identified in the Park (Bamford and Bamford, 1990); the Australian Scincid lizard (Ctenotus fallens), Striped skink (Ctenotus leseurii), Yellow- bellied skink (Hemiergis peroni) and Lerista praepedita, as well as the Bobtail lizard (Tiliqua rugosa).

The Oblong turtle (Chelodina colliei - formerly oblonga) exists within the lake systems. In temperate wetlands, freshwater turtles are top end predators and their overall health and presence is important in wetland ecology. Six frog species previously occurred in the Yellagonga Park, 26 including the Sandplain froglet (Crinia insignifera), Glauert's froglet (Crinia glauertii), Moaning frog (Helioporous eyrei), Western banjo frog (Limnodynastes dorsalis), Slender tree frog (Litoria adelaidensis) and the Western bell frog (Litoria moorei).<sup>23</sup>

Mammals that have been sighted in the Park include the Western Grey Kangaroo (Macropus fuliginosus), the Western Brush Wallaby (Macropus Irma), Southern Brown Bandicoot or Quenda (Isoodon obesulus fusciventer), Brush-tailed Possum (Trichosurus vulpecula), Echidna (*Tachyglossus aculeatus*) and Rakali or native Water-rat (*Hydromys chrysogaster*). Foxes, rabbits and feral cats are pest mammals present in the Park and are discussed in 2.6.9 Introduced Animals.<sup>23</sup>

Four fish species have previously been observed in the Yellagonga lake systems - two native and two exotic species. These include the native Swan River Goby (Pseudoglobius olorum)<sup>27</sup> and the Pygmy Perch (Edelia vittata).<sup>28</sup> The exotic fish being

<sup>&</sup>lt;sup>22</sup> Department of Water (2008b)

<sup>&</sup>lt;sup>23</sup> CALM *et al* (2003)

Regeneration Technology (2002)

<sup>&</sup>lt;sup>25</sup> Australian Government (2014)

Bamford and Bamford (1990)

<sup>&</sup>lt;sup>27</sup> Bamford and Bamford (1990)

Gambusia affinis<sup>27</sup> and the European Carp (Cyprinus carpio).<sup>29</sup>

The Park is important as a summer refuge and breeding habitat for many resident and trans-equatorial migratory water bird species. Over 120 avian species have been recorded in the Park. Bekle (1997) identified at least 37 water bird species during 1991-1993 (from the families: Anatidae, Podicipedidae, Anhingidae, Phalacrocoracidae, Pelecanidae, Ardeidae, Plataleidae, Rallidae, Scolopacidae, Recurvirostridae and Charadriidae). Combined results of surveys suggest there may be a decline in water bird species utilising the Park's wetlands. In addition to the water bird species found in the Park, there were 47 species of terrestrial birds identified in the park by Bamford and Bamford (1990).

Kinnear and Garnett (1997a) identified 121 macro-invertebrate taxa excluding the segmented worms (Annelida). The dominant groups were the ten-legged animals (from the order Decapoda such as shrimps and the small crustaceans) and true flies (from the order Diptera such as midges). Considerable variability was found in distributions of macro-invertebrates throughout the wetlands, both spatially and temporally, but the greatest diversity and abundances of macro-invertebrates were typically found at South Lake Joondalup and Beenyup Swamp.

#### 2.6 THREATENING PROCESSES

### 2.6.1 Climate Change

#### Current Climate Change

The climate of south-west Western Australia has been undergoing significant change in recent decades. These changes include increased temperatures, increase in sea levels, decrease in rainfall, more intense storm events and increased storm surge.

The long term trend in WA's average temperature has been steadily increasing since the 1950's. Overall, temperature has risen approximately 0.8°C in this time (Climate Commission, 2011). Temperatures appear to be experiencing greater extremes in recent years. The mean number of days over 35°C between 1944–2014, was 27.5, however between 1981–2010 it was 28.5 and in 2012 there were 41.<sup>31</sup>

The south-west of WA has had a 15% reduction in rainfall since the mid-1970s. This is a result of fewer winter low pressure systems, more prevalent high pressure systems and, since 2000, a decrease in the rainfall associated with each system.<sup>32</sup>

These changes have already impacted on the Yellagonga catchment and as a result management responses will have to adapt accordingly.

# Future Climate Change

Climate change is expected to continue into the future (see Table 1). While the extent of change is dependent on both the amount of greenhouse gases that continue to be emitted

<sup>&</sup>lt;sup>28</sup> WAWA (1995)

<sup>&</sup>lt;sup>29</sup> CALM *et al* (2003)

<sup>&</sup>lt;sup>30</sup> Bekle (2007)

Bureau of Meteorology (2014)

<sup>&</sup>lt;sup>32</sup> IOCI (2010)

and how the environment responds to changing temperatures it can generally be expected that:

In 2070 the Yellagonga catchment will have hotter, drier and windier summers with the number of days over 35°C nearly doubling. Winters will be drier, warmer and less windy as a result of fewer low pressure systems.<sup>33</sup>

YELLAGONGA CATCHMENT CLIMATE IN 2070 <sup>34</sup>
2.7°C ① TEMPERATURE
EXTREME HEAT DAYS ① from 28 to 54
19% ∜ RAINFALL
7% 企 POTENTIAL EVAPORATION
WIND SPEED ☆ 8% IN SUMMER ↓14% IN WINTER
2.0%   ♣ RELATIVE HUMIDITY
1.4% 企 SOLAR RADATION

Table 1 Climate Change Scenario for the Yellagonga Catchment in 2070<sup>35</sup>

### Climate Change Impacts

Predicting the exact scale and nature of climate change at a local level and the resulting impacts is challenging and will depend on the response of local climate systems and the level of future greenhouse gas emissions. The Yellagonga wetlands are situated within the south-west corner of Western Australia, a global biodiversity hotspot and an area particularly vulnerable to climate change.

Expected climate change impacts for Yellagonga wetlands are summarized in Table 2 adapted from the 2011 Report Card on Climate Change and Western Australian Aquatic Ecosystems developed through the National Climate Change Adaptation Research Facility. <sup>36</sup>

<sup>33</sup> City of Joondalup (2014)

Climate Change projections for Perth in 2070 compared to 1990 under a high emissions scenario (A1FI). The projections have been generated using data from 23 climate models and global warming estimates from the IPCC Fourth Assessment Report 2007.

<sup>&</sup>lt;sup>35</sup> CSIRO (2007) <sup>36</sup> NCCARF (2011)

Key Stressors	Anticipated Physical and Chemical Changes	Potential Ecological Consequences
Reduced rainfall	Reduced water entering aquatic ecosystems via rain, surface runoff or	Overall reduction in biodiversity.
Reduced runoff	groundwater inflow.	Progressive change from aquatic to terrestrial species and habitats.
Declining groundwater	Less internal water movement.	Local shifts in species composition.
Increased	Increased average and maximum water temperatures.	Sensitive species may be lost due to changes in water availability,
temperature Changes to	Increased evapotranspiration due to higher temperatures.	temperature, and water quality. Increase in temperature tolerant species, existing pests and exotic
seasonality		warm-water species.
	Changes in rates of chemical processes and equilibria.	Potential extinctions of endemic species unable to cope with the rate of
	Reduction in extent, depth and volume of wetlands and waterways.	change, especially those with poor dispersal mechanisms or in habitats affected by human activity.
	Permanent systems becoming more seasonal and seasonal systems becoming episodic or disappearing.	Plant productivity will be affected by changes in temperature, water quality and higher CO <sub>2</sub> concentrations.
	Altered water regime (e.g. delayed onset of winter filling, premature drying, extended dry spells, and unseasonal rainfall due to cyclonic activity).	Potential increase in algal blooms, anoxia and fish kills. Potential increase in midges and mosquitoes.
	Changes to water quality due to changing quantity and quality of inflows.	Potential disruption of reproductive cycles of biota. Changes to seasonal migration triggers. Depletion of seed and egg banks.
	Acidification through oxidation of acid sulphate soils (due to reducing water levels) and associated release of metals.	Altered nutrient and carbon cycles.
	Increased fire risk (frequency and intensity).	
Table 2 Ex	pected Climate Change Impacts and Potenti	al Ecological Consequences for Vellagonga

Table 2 Expected Climate Change Impacts and Potential Ecological Consequences for Yellagonga Wetland (Adapted from NCCARF, 2011)

# 2.6.2 Declining Water Levels

Variability is seen in wetland water levels along the Swan Coastal Plain as part of natural cycles of seasonal and annual water fluctuations. However, a drying climate and over abstraction of groundwater from the Gnangara Mound has resulted in declining groundwater levels. Landuse to the east of the Park includes intensive horticultural industries and, in addition, many private bores exist to the east of the Park.

Declining water levels have been shown to alter vegetation compositions (diversity and structure) as well as their biomass. Both native and exotic vegetation that are well adapted to water level variability have been found to predominate, although there appears to be a greater propensity for invasions of monospecific exotic vegetation under declining water levels.<sup>37</sup> Declining water levels can reduce the vegetated and lake habitat for the array of wildlife that depends on it.

#### 2.6.3 Water Contaminants

Contaminants impacting on the water quality of the Yellagonga Wetlands are a key threatening process and addressed in 2.3 Hydrology and 2.4 Water Quality.

#### **2.6.4 Weeds**

Weeds are undesirable plants and may include exotic plants or native Australian plants from the Eastern States<sup>38</sup> and may also be known as environmental or declared weeds. Given the highly altered landscape of the Yellagonga catchment, invasion of weeds from the catchment into the Park is an ongoing problem. In addition, given the extent of weed growth in the Park, propagation of weeds from within the Park also pose a threat to the ecological integrity of the Park. Weeds produce structural and compositional changes to the vegetation, degrade fauna habitat, and threaten persistence of fauna within the Park. Weeds also invade disturbed habitat, dominating post-fire succession and, in turn, promote susceptibility to fire re-occurrence.

#### 2.6.5 Acid Sulphate Soils

Acid sulphate soils (ASS) are found naturally in the environment and are common around coastal areas, although they do occur inland. Coastal ASS are the result of historic sea level rises, in particular sea level rises during the Holocene (within the last 10,000 years), where sulphate in the seawater mixed with land sediments containing iron-oxides and organic matter forming extensive areas of iron sulfides. When these iron-sulfide rich soils and sediments come into contact with air (for example, through dewatering, excavation, lowered water table etc), the iron sulfides react with water and oxygen to form iron compounds and sulfuric acid.<sup>39</sup>

<sup>&</sup>lt;sup>37</sup> Hudon (2004)

<sup>&</sup>lt;sup>38</sup> Keighery (2002) <sup>39</sup> DEC (n.d)

In Western Australia, ASS typically occurs in water-logged conditions with soil types that include peat, pale grey Bassendean / Spearwood sands, or coffee rock and also in dark organic rich soils / muds. Soils of the Park and catchment are described as Potential Acid Sulphate Soils, with soils around the Park predicted to be Class 1 'High Risk ASS' occurring within 3m of the soil surface.

Disturbance of ASS results in acidification of surface waters, groundwater aguifers and the soil. Acidification enhances the mobility of metals, 40 in particular, aluminium and arsenic, which are highly toxic to wetland flora and fauna with potential impacts on human health. Acidic conditions in surface and groundwater can cause damage to infrastructure such as retaining walls, boardwalks, private dwellings as well as death of aquatic organisms in acidified wetlands.

A site specific ASS investigation is being undertaken for the Cities of Joondalup and Wanneroo, however more extensive ASS investigations are proposed in this YICM Plan 2015-2019 to make progress on groundtruthing of acid sulphate soils and develop management strategies as required.

# 2.6.6 Dieback and Other Plant Pathogens

Dieback is a disease caused by the introduced soil-borne water mould Phytophthora cinnamomi and destroys many Australian native plant species in forests, woodlands and heathlands. Phytophthora is listed as a key threatening process to Australian biodiversity under the Environment Protection and Biodiversity Conservation Act (1999).<sup>41</sup> The pathogen is spread mostly by human activity and by water movement, and at present, there is no means to eradicate the pathogen. Control of *Phytophthora* is affected by limiting its spread, utilising various methods that prevent the transfer of soil particles, for example washing / scraping hiking boots, camping gear, vehicle tyres and using dedicated wash-bay facilities.

A number of plant species have been identified in the Park as being susceptible to Phytophthora dieback including Jarrah (Eucalyptus marginata), Banksia sp. and Grass trees (Xanthorrhoea sp.).

Pathogen management within the Park is to be monitored through the Local Biodiversity Project proposed in this YICM Plan 2015-2019 which includes the City of Joondalup Pathogen Management Plan.

#### 2.6.7 Wildfires

Excessive wildfires commonly caused by arson can devastate the Park's vegetation particularly when the frequency of fires reduces adequate time for natural regeneration. Fauna have nowhere to escape the effects of fire, with loss of life and habitat, increasing their vulnerability to predation and decline. Past practices from Aboriginal burning may not have produced marked changes to ecosystem composition around wetlands. 42 however today, weed invasion post-fire is an ongoing issue for the Park. Fire also affects soil, which in turn may impact on water quality in wetlands.

<sup>&</sup>lt;sup>40</sup> Van der Welle *et al* (2007) <sup>41</sup> Vear and Dell (2004)

<sup>&</sup>lt;sup>42</sup> Bickford and Gell (2005)

Fire management within the Park is to be monitored through the Local Biodiversity Project proposed in this YICM Plan 2015-2019 which includes the City of Joondalup Fire Management Plan. The City of Wanneroo currently manages bushfire through the City's Fire Protection Officers who assess fuel loads in the City's reserves and write prescriptions and undertake prescribed burns accordingly. The DPaW are responsible for fuel loads and fire management in its management areas.

### 2.6.8 Habitat Destruction and Fragmentation

On the Swan Coastal Plain, much of the natural landscape has been cleared for urban development with natural habitat, including wetlands, now existing as small islands in a sea of urbanisation. The Park is separated by Ocean Reef Road and Whitfords Avenue and exists as three areas of natural habitat. While the terrestrial buffer for the most part is greater than 100m, much of this is highly altered with large areas dedicated to grassed parkland. The provision of adequate terrestrial buffers of natural vegetation is vital for overall health and functioning of wetland ecology.

The three separate areas of the Park are surrounded by roads and residential development which has resulted in limited or no opportunities for terrestrial animals to disperse between habitats, restricting contributions into the gene pool or 'rescue' for declining populations.<sup>43</sup> Wide-ranging animals are those that are typically vulnerable as fragmentation often results in smaller habitats that cannot provide for all their needs, and these animals are the ones killed as they attempt to cross roads seeking alternative habitat.<sup>43</sup>

#### 2.6.9 Introduced Animals

Occasional sightings of foxes are made in the vicinity of and within the Park along with rabbits and wild cats. The European red fox (Vulpes vulpes) is a non-selective feeder and survives well in a fragmented environment, and particularly well in the urban environment.44 Cats also pose a significant threat to the fauna within the Yellagonga Regional Park, whether they are classified as domestic, stray or wild/feral.

While the fox is a declared animal and must be controlled by the land-owner or a local government under the Agriculture and Related Resources Protection Act 1976, they need to be removed simultaneously with cats and rabbits. Although foxes and cats are non-selective feeders, both prefer rabbits. Foxes appear to exert some predatory / competitive control over wild cats and, if only foxes are removed, wild cats will slip into this ecological niche. 45 Further to their introduced status, the interconnectivity between all three species drives the need for simultaneous control. A fox control program facilitated by DPaW has been implemented in coordination with the two Cities and the Yellagonga Regional Park Community Advisory Committee.

Unleashed dogs also negatively impact native fauna populations as they have the potential to chase, disturb and harm wildlife within the Park.

Other introduced animals in the Park include the European honey bee (Apis mellifera), the Silver Gull (Larus novaehollandiae), Pigeons (Family - Columbidae) and Geese (Family -

<sup>&</sup>lt;sup>43</sup> Noss and Csuti (1997)

<sup>44</sup> Saunders *et al* (1995) 45 Risbey (2000)

Anatidae). It is also likely that the Argentine Ant (*Linepithema humile*) is still present. The European honey bee presence within the Park is predicted to have a detrimental impact on native flora and fauna.<sup>46</sup>

The Regional Parks Pest and Problem Animal Control Plan (DEC, 2006) provides recommendations for control methods for major pest and problem animals.

# 2.6.10 Vandalism and Rubbish Dumping

While the majority of people who recreate within the Park appreciate the environmental and cultural values of the area, the issues of graffiti, dumping of rubbish and other forms of vandalism occur throughout the Park. The DPaW and the two Cities manage graffiti and rubbish removal on an ongoing basis.

Community initiatives such as interpretive signage, information brochures and tours have been designed to raise community awareness of the conservation significance and value of the Park and encourage the responsible use of the area.

<sup>46</sup> CALM et al (2003)

# 3.0 IMPLEMENTATION PLAN

# 3.1 KEY FOCUS AREAS

Five Key Focus Areas have been developed to address the key issues in the Yellagonga Catchment. The Key Focus Areas and key issues were developed based on the key threats identified in the YICM Plan 2015-2019 and consideration of the achievements, improved knowledge and outcomes as a result of implementing the YICM Plan 2009-2014. In addition, objectives have been developed for each of the Key Focus Areas and are provided below.

KEY FOCUS AREA	KEY ISSUES	OBJECTIVES
Water Quality	Water contaminants Inappropriate stormwater infrastructure	Improve the water quality of the Yellagonga Wetlands  Reduce opportunities for pollutants in water to enter the Yellagonga Wetlands
Urban Planning and Development	Soil contamination Acid sulphate soils Inappropriate stormwater infrastructure	Ensure that integrated catchment management is considered in the land use planning decisions of both Cities  Protect the Yellagonga Wetlands from the impact of soil contamination  Reduce opportunities for pollutants to enter the Yellagonga Wetlands
Water Quantity	Climate change Reduced water levels Increasing water consumption	To ensure the availability of water for environmental uses within the Yellagonga Wetlands  To encourage water conservation within neighboring land uses and the community
Biodiversity	Climate change Risk of pathogens spreading Invasive flora and fauna species Increased incidence and intensity of wildfires Habitat fragmentation and degradation Lack of scientific data on flora and fauna species	To conserve and enhance the biodiversity of the Yellagonga Regional Park to ensure healthy habitats for wildlife Reduce incidences of wildfires within Yellagonga Regional Park Reduce the incidence of weeds and pest animal species in Yellagonga Regional Park Avoid the spread of pathogens and disease within Yellagonga Regional Park
Community and Partnerships	Level of community awareness of the conservation needs of Yellagonga Regional Park Incidences of rubbish dumping and vandalism	Improve the community's awareness and understanding of the Yellagonga Catchment  Reduce negative uses of Yellagonga Regional Park

Table 3 Key Focus Areas of the Plan and their Key Issues and Objectives

#### 3.2 YICM PLAN 2015-2019 PROJECTS

In order to achieve the aim and objectives of the YICM Plan 2015-2019, projects have been identified for each of the five Key Focus Areas. These projects will be implemented over the life of the Plan and will be subject to annual monitoring and review. Some of the projects are joint projects between the two Cities and others are individual projects. Each project has a recommended priority based on the below schedule:

- High priority project commencement in 2014-2015 2015-2016.
- Medium priority project commencement in 2015-2016-2017.

A summary list of the projects along with their relevant Key Focus Areas and priority for implementation is provided in Table 4 to Table 6.

# 3.2.1 Joint Projects

PROJECT TITLE	KEY FOCUS AREA	PRIORITY
Water Quality Monitoring and Improvement Program	Water Quality	High
Vegetated Bund Construction	Water Quality	High Med
Water Conservation Project	Water Quantity	High
Midge Steering Group Partnership Research	Water Quality/ Biodiversity	High
Acid Sulphate Soils Management	Water Quality/ Urban Development	High Med
Local Biodiversity Project	Biodiversity	High Med
Strategic Partnerships	Community and Partnerships	Medium

Table 4 Joint projects to be Undertaken in Partnership between the Cities of Joondalup and Wanneroo

# 3.2.2 Individual Projects

# City of Wanneroo

PROJECT TITLE	KEY FOCUS AREA	PRIORITY
Yellagonga Ecotourism and Community Awareness Program	Community and Partnerships	Medium
Stormwater Management Plans	Water Quality	High
Contaminated Sites	Water Quality	High
Conservation Maintenance and Capital Works	Biodiversity/ Water Quality	High
Local Planning Framework	Urban Planning and Development	High
Planning Framework for the East Wanneroo Structure Plan	Urban Planning and Development	High

Table 5 Individual Projects to be undertaken by the City of Wanneroo

# City of Joondalup

•		
PROJECT TITLE	KEY FOCUS AREA	PRIORITY
Yellagonga Ecotourism and Community Awareness	Community and Partnerships	Medium
Stormwater Management	Water Quality/ Water Quantity	Medium
Conservation Maintenance Schedule	Biodiversity/ Water Quality	High
Climate Change Strategy 2014 - 2019	Water Quality/ Water Quantity/ Biodiversity	High
Review of the City's Local Planning Strategy and Local Planning Scheme	Urban Planning and Development	Medium

Table 6 Individual Projects to be undertaken by the City of Joondalup

# 3.3 REPORTING AND REVIEW

Annual reviews of the YICM Plan 2015-2019 will identify the progress and efficacy of projects, and have the ability to adapt to emergent issues, reconsidering the priority and scope of projects to ensure major benefits for the Yellagonga Catchment are achieved in the first five years of implementation.

A major five-year review of the YICM Plan will identify further action needed to address additional and emergent threats in the catchment. These additional action areas will inform the subsequent incarnation of the Plan.

The two Cities will have shared responsibility for undertaking the review processes.

# 4.0 PROJECT DETAILS

#### 4.1 JOINT PROJECTS

Joint projects will be undertaken in partnership between the Cities of Joondalup and Wanneroo.

# Water Quality Monitoring and Improvement Program

# **Existing Project**

#### **Project Description**

There are a number of water quality issues arising from groundwater and surface water inputs. These include nutrient enrichment resulting in eutrophication, algal blooms and midge outbreaks; and toxicants such as heavy metals, petroleum products, pesticides, herbicides and industrial / household chemicals.

Monitoring and mapping of water quality entering into Yellagonga wetlands is vital to continued understanding of the movements and concentrations of contaminants.

Edith Cowan University Centre of Ecosystem Management has undertaken surface and groundwater quality monitoring and reporting for the two Cities since 2010. The monitoring provides details on the health of the water quality and recommendations to improve water quality are provided.

The Water Quality Monitoring Program is undertaken in liaison with the Midge Steering Group Partnership Research which shares the same goal of improving water quality.

# **Project Objectives**

- Increase the understanding of contaminant inputs into Yellagonga wetlands.
- Provide data upon which sound management decisions can be made.
- Reduce negative impacts within the Yellagonga Catchment associated with poor water quality.

# Scope

#### The project will:

- Continue scientific monitoring and investigations of groundwater and surface water in the Yellagonga Catchment and Park.
- Support scientific and education programs aimed at identifying and mitigating sources of contaminants.
- Collate, analyse and share data between managing authorities.
- Provide recommendations for on ground actions to improve water quality.
- Investigate septic tank decommissioning opportunities in Kingsley, in conjunction with the Water Corporation.
- Investigate the opportunity of physical algal bloom removal.
- Identify the extent of the non-native species Typha orientalis at South Lake

Joondalup for potential revegetation of native species to improve water quality (this is linked to the Local Biodiversity Project). Seek funding opportunities if the revegetation project is feasible to implement.

# Targets / Timeframes

Quarterly monitoring of surface water and groundwater conducted and the Cities to receive annual reporting of water quality of the Yellagonga Wetlands by the end of June each year. Annual water quality reporting is to be provided to Elected Members by September each year.

**Project Partners** 

Edith Cowan University



# **Vegetated Bund Construction**

# **New Project**

#### **Project Description**

The construction of a vegetated bund at a southern section of Lake Joondalup was a key recommendation from the Water Quality Mapping and Monitoring Program undertaken as part of the YICM Plan 2009-2014.

In the context of stormwater drainage in the natural environment, a vegetated bund (also referred to as a flow directing bund) is a constructed vegetated mound ensuring water has a longer path to flow before it is discharged. This is to enable physical and biological treatment to occur such as uptake of excess nutrients into vegetation and sediment. The purpose of the recommended vegetated bund is to redirect polluted water flow around the bund to reduce the level of nutrients (phosphorous and nitrogen) entering the bulk of Lake Joondalup north of Ocean Reef Road. The vegetation of the bund also takes up nutrients. Exceeded levels of nutrients and metals have been recorded through the annual Water Quality Mapping and Monitoring Program.

Added benefits of a vegetated bund planted with appropriate local native vegetation include further conservation enhancement, habitat for wildlife leading to enhanced biodiversity.

# **Project Objectives**

- Improve the quality of water through Beenyup Swamp and Lake Joondalup.
- Enhance the local native vegetation south of Lake Joondalup.
- Provide enhanced habitat for wildlife.

#### Scope

# The project will:

- Investigate the feasibility of a vegetated bund (including the construction process) based on information from Edith Cowan University.
- Seek input from all key stakeholders including community groups and government agencies in relation to the vegetated bund.
- Assess costs involved and prepare grant funding if required.
- Involve collaborative planning and design of the vegetated bund with both Cities, the DPaW and relevant stakeholders, if the vegetated bund is feasible.
- Seek consultancy services if required.
- If feasible, deliver the construction, planting and initial maintenance of the vegetated bund.
- If the vegetated bund is feasible, include water quality monitoring before and after the vegetated bund construction.

#### Targets / Timeframes

Completion of the vegetated bund by December 20167 if identified as a viable project.

# Project Partners

Department of Parks and Wildlife Edith Cowan University



### **Water Conservation Project**

## **New Project**

#### **Project Description**

The Yellagonga Wetlands are a groundwater dependant system and impacted by the drying climate trend. Continued reduced rainfall and use of groundwater has the potential to significantly impact on the Yellagonga Wetlands and threaten its future existence. In order to conserve this important wetland region and its inhabitants, a priority focus on water conservation is required, particularly groundwater consumption through bore water abstraction.

Reports provided by Edith Cowan University for the Yellagonga Water Quality Monitoring Program recommended that the preferred minimum water level for the Yellagonga Wetlands be managed and that options for the artificial water maintenance of Lake Goollelal be investigated to avoid acid sulphate soil exposure and contamination caused as a result of drying of the lake. Artificial water maintenance has also been recommended to reduce nutrient enrichment and midge outbreaks which are exacerbated by shallow warm water.

## **Project Objectives**

- Ensure future survival of the Yellagonga Wetlands through water conservation.
- · Provide healthy wetland habitat for wildlife.
- Minimise the risk of acid sulphate soil exposure.
- Minimise nutrient enrichment and midge outbreaks

#### Scope

# The project will:

- Liaise with the Department of Parks and Wildlife, Department of Water and the Water Corporation to:
  - o Identify the preferred minimum water level guidelines for the management of the Yellagonga Wetlands.
  - Investigate options and feasibility for the artificial water maintenance of Lake
     Goollelal and consideration for Lake Joondalup further into the future.
  - Undertake an investigation into achieving higher minimum lake water levels through decreasing groundwater use, environmentally sensitive stormwater drainage and the feasibility of artificial water maintenance for Lakes Goollelal and Joondalup. Any subsequent recommendations from these investigations are to be considered and implemented in partnership with all key stakeholders.
- Address Community groundwater consumption by:
  - o Identifying residential and commercial bore locations in the Yellagonga Catchment and establishing a community and industry water efficiency education program for suburbs within the Yellagonga Catchment in liaison with the Department of Water.

- Address City groundwater consumption by:
  - Monitoring bores within the Yellagonga Catchment and relevant adjacent areas to identify usage patterns and reduce consumption at these bores. This can be achieved through the City of Joondalup Groundwater Monitoring Program and the City of Wanneroo Water Conservation Plan.
  - o Implementation of the City of Joondalup *City Water Plan 2012–2015* and the City of Wanneroo *Water Conservation Plan* including the following strategies:
    - Operating within the allocation limits and license conditions of the groundwater extraction licenses issued by the Department of Water.
    - Optimise irrigation efficiency across both Cities, by improving irrigation system performance and irrigation scheduling.
    - Implement water saving practices and technologies that will result in a reduction in groundwater use.
    - Utilise groundwater in a more efficient manner while maintaining the usefulness and attractiveness of public open spaces.
  - Adhering to current and future license allocations as specified by the Department of Water.

#### Targets / Timeframes

- Investigate the feasibility for the artificial water maintenance of Lake Goollelal by December 2015.
- Identify the preferred minimum water level guidelines for the management of the Yellagonga Wetlands in liaison with the Department of Water by December 2016.
- Yellagonga Catchment community and industry water efficiency education program to be established by December 2015.
- City of Joondalup City Water Plan projects delivered in accordance with the Council approved City Water Plan and annual progress reports presented to Council by December each year.
- City of Wanneroo Water Conservation Plan projects delivered in accordance with the Council approved City Water Conservation Plan and annual progress reports presented to Council by December each year.

#### **Project Partners**

Department of Parks and Wildlife / Department of Environmental Regulation

Department of Water

## Midge Steering Group Partnership Research

# Existing Project (previously titled Scientific Investigations)

## **Project Description**

The City of Joondalup, City of Wanneroo and the Department of Parks and Wildlife, have a formal agreement for managing midge within the wetlands of the Yellagonga Regional Park. This agreement was formalised with the Midge Management Strategy Partnership Agreement. A Midge Steering Group, established as part of the partnership agreement, comprises representatives of each partner agency.

The Agreement is designed to encourage an effective and sustainable partnership for the purpose of managing nuisance midge within the wetland system of the Yellagonga Regional Park. The key objective is:

3.1 For control and management of nuisance midge within the wetland system of the Yellagonga Regional Park, through funding midge larval and water monitoring, nuisance reduction using pesticide application when required, other intervention strategies, research projects in an effort to better understand the factors contributing to the seasonal midge plagues and public information and education.

This Midge Steering Group Partnership Research project identified in this Plan focuses on the research component. The Midge Steering Group Partnership have organised numerous research projects of the Yellagonga Wetlands undertaken by Edith Cowan University Centre for Ecosystem Management to identify methods of:

- 1. Improving water quality within Lake Joondalup.
- 2. Reducing dependence on short term chemical treatments for the management of nuisance midge swarms.

Varied research projects have been developed since 2007 which have continued to indicate excessive quantities and key sources of nutrient inputs into the wetland system. Groundwater has been identified as a likely major source of nutrients into the Yellagonga Wetlands particularly through Beenyup Swamp. Since 2009 this research project has been undertaken in coordination with the YICM Water Quality Mapping and Monitoring Program.

The Midge Steering Group Partnership Research is undertaken in liaison with the Water Quality Monitoring Program which shares the same goal of improving water quality.

#### Project Objectives

- To better understand the factors contributing to the seasonal midge plagues.
- Identify ways to improve water quality of the Yellagonga Wetlands.
- To consequently reduce midge outbreaks and the requirement of short term chemical treatments for the control of midge.

#### Scope

The Midge Steering Group will organise research projects that:

• Facilitate a better understanding of the factors contributing to seasonal midge plagues within the wetland system of the Yellagonga Regional Park.

- Assist in understanding the nutrient contributors within the catchment.
- Evaluate alternate intervention strategies for control of midge.

Research will be undertaken in coordination with the Water Quality Monitoring Program.

# Targets / Timeframes

Review of the Midge Management Strategy Partnership Agreement undertaken by June 2015. The review of the Midge Management Strategy Partnership Agreement shall consider alternate treatment options that are available for the control of midge.

# **Project Partners**

The Midge Steering Group comprises of the Cities of Joondalup and Wanneroo and the Department of Parks and Wildlife.



# Acid Sulphate Soils Management

# **Existing Project**

# **Project Description**

Soils of Yellagonga Regional Park and Catchment Area are described as Potential Acid Sulphate Soils. If disturbed, acid sulphate soils can release heavy metals into groundwater and contribute to poor water quality and contamination.

To ensure disturbed acid sulphate soils do not negatively impact on the wetlands of Yellagonga Regional Park, the identification and management of disturbed acid sulphate soils is important.

The Water Conservation Project investigation of artificial water maintenance also aims to reduce the risk of acid sulphate soil exposure from the drying of Lake Goollelal.

# **Project Objectives**

- Identify any extent of disturbed acid sulphate soils in the Yellagonga Catchment.
- Develop management strategies to manage impact of any disturbed acid sulphate soils on Yellagonga Regional Park.

### Scope

## The project will:

- Continue development of an Acid Sulphate Soil Management Plan for Site Goollelal (identified through the Water Quality Monitoring Program).
- Investigate a feasible process to identify any likely areas of acid sulphate soil disturbance in the Yellagonga Catchment.
- Assess the extent of acid sulphate soil disturbance to develop management strategies.

Develop rehabilitation plans for the Cities of Joondalup and Wanneroo managed areas where acid sulphate soils are impacting upon Yellagonga Regional Park.

#### Targets / Timeframes

Acid Sulphate Soil Management Plan for Site Goollelal developed by December 2016.

Rehabilitation Plans in place where required (i.e. where acid sulphate soils have been confirmed as impacting on Yellagonga Regional Park) by June 2019.

#### **Project Partners**

Department of Parks and Wildlife.

#### **Local Biodiversity Project**

# **New Project**

#### **Project Description**

Within the Yellagonga Catchment Area there are numerous issues that have the potential to adversely impact on the Park's biodiversity values; these include altered fire regimes, weeds, pest animals, pathogens / disease and poor water quality.

While some of these threats are addressed through conservation maintenance schedules and site specific projects managed by the two Cities, Department of Parks and Wildlife and the Friends of Yellagonga, further work is required to address the key threats to the biological diversity of the Yellagonga Regional Park.

#### Project objectives

- Implement best practice fire management for the Park.
- Reduce the incidence of weeds in the Park.
- Reduce the occurrence of pest animals in the Park.
- Reduce the impact of water pollutants including exceeded levels of metals and other toxicants on wetland fauna.
- Avoid the spread of pathogens and disease within the Park.
- Increase the populations of local native flora.
- Provide optimal habitat for a diversity of wildlife.
- Enhance water quality through biofiltration.

## Scope

#### The project will:

- Seek funding opportunities to undertake fauna and flora surveys in collaboration with the DPaW. These surveys are to include:
  - o local native and migratory fauna (including Rakali and Quenda);
  - pest animal sightings;
  - vegetation condition;
  - impact of exceeded levels of metals and other toxicants on fauna where possible; and
  - o information to guide key performance indicators of native fauna composition and recommendations (if any) of appropriate native fauna species reintroduction.
- Identify and plan for sites requiring local native flora revegetation / weeding works guided by findings from surveys, conservation maintenance teams, Yellagonga Regional Park Community Advisory Committee and Edith Cowan University recommendations. This includes weed management of key weed species such as Typha orientalis, Kikuyu, Buffalo and Couch grasses.

- Seek collaborative opportunities to partner with key stakeholders on revegetation goals.
- Implement the Conservation Maintenance Schedules of the two Cities and the DPaW in liaison with the co-managers and the Friends of Yellagonga Regional Park.
- Identify how the following City of Joondalup Management Plans are implemented within the Park and assess any gaps, through the YICM Annual Review process:
  - o Fire Management Plan
  - o Weed Management Plan
  - Pathogen Management Plan.
- Identify how the following City of Wanneroo Management Plans are implemented within the Park and assess any gaps, through the YICM Annual Review process:
  - Weed Management Policy
  - Pathogen and fire management matters, through their inclusion in specific Management Orders, and tenders for natural areas for individual conservation reserves.
- Continue coordination of pest animal management including fox, feral cat, rabbit and European honey bee in liaison with the Department of Parks and Wildlife.

# Targets / Timeframes

Flora and fauna surveys undertaken in priority areas of Yellagonga Regional Park by December 2018.

City of Joondalup Fire Management Plan developed by December 2015.

City of Joondalup Weed Management Plan developed by December 2015.

City of Joondalup Pathogen Management Plan annual progress reporting conducted in June of each year.

City of Wanneroo Weed Management Policy review will take place biannually and Policy updated accordingly.

#### **Project Partners**

Department of Parks and Wildlife.

# Strategic Partnerships

# New Project

# **Project Description**

Keeping up to date with developments in the area of integrated catchment management will ensure that the Cities are implementing best practice approaches in managing the Yellagonga Wetlands. There are a number of government and non-government groups and educational and research organisations within Western Australia and Australia that focus on building the capacity of local government to manage wetland areas and reduce impacts from the wider catchment.

The Cities should investigate opportunities to partner with stakeholders, industry groups and research institutions to enable the Cities to build capacity and gain information relating to best practice approaches to integrated catchment management planning.

The Friends of Yellagonga Regional Park are a group of local conservation volunteers that make a valuable contribution towards the conservation of biodiversity by helping to protect, preserve and enhance the site. The Friends of Yellagonga Regional Park conduct a variety of activities such as planting local endemic species, removal of introduced species and site maintenance. The Cities support and encourage the Friends Group through the provision of training, information and financial assistance.

Information sharing regarding Yellagonga Regional Park is conducted with the community by both Cities liaising with the Yellagonga Regional Park Community Advisory Committee facilitated by the Department of Parks and Wildlife which includes participation by representatives of the Friends of Yellagonga Regional Park.

#### **Project Objectives**

To ensure that the Cities are well informed of developments in integrated catchment management.

To achieve conservation goals for the Park in collaboration with key stakeholders.

#### Scope

# The project will:

- Increase support for the City in implementing integrated catchment management activities.
- Increase knowledge of best practice approaches to integrated catchment management.
- Seek collaborative opportunities to partner with key stakeholders on conservation initiatives for the Park.

#### Targets / Timeframes

Regular updates of YICM Plan projects provided by both Cities at the Yellagonga Regional Park Community Advisory Committee meetings held quarterly.

# **Project Partners**

Relevant State government agencies.

#### 4.2 INDIVIDUAL PROJECTS

Individual Projects will be undertaken separately by the relevant individual City.

## **CITY OF JOONDALUP PROJECTS**

# Yellagonga Ecotourism and Community Awareness

### **New Project**

# **Project Description**

The City of Joondalup has completed the initiatives outlined in the Yellagonga Community Awareness Program 2009–2014 including the Yellagonga School Program, World Wetlands Week initiatives and Water Quality Awareness programs. Other initiatives have included various projects to prevent hand feeding of wildlife, increase awareness of the issues of the long-necked turtles, pest animals and disease, encourage responsible pet ownership, promote sustainable gardening, investigate greener business accreditation programs and enhance community fire-watch.

The City has also provided ecotourism experiences through free tours and activities focused on fauna, Aboriginal cultural heritage, wetland ecology and birdwatching. An updated Yellagonga Regional Park Travelsmart map and interpretive signage have also been produced.

Future Yellagonga community awareness and ecotourism initiatives are to be delivered through the City of Joondalup's *Think Green* Environmental Education Program (EEP). These initiatives will target local residents and the broader community with an aim to enhance appreciation of the conservation significance of this important local wetland region.

The Project's objectives and scope, outlined below, are specific to activities delivered in the Yellagonga Catchment.

#### **Project Objectives**

- Develop and implement initiatives and projects that aim to increase the community's understanding of environmental issues affecting the Yellagonga Catchment.
- Increase the community's access to ecotourism experiences by delivering biodiversity and cultural heritage related initiatives within the Yellagonga Catchment Area.
- Reduce adverse community impacts on the Yellagonga Wetlands through the provision of information and resources addressing the key threats to the area.

#### Scope

The project delivery for Yellagonga Regional Park will include:

- 'Nightstalk' Fauna Tours.
- Aboriginal Cultural Heritage and Bushtucker Tours.
- Other tours and presentations to raise community awareness of the Park e.g. birdwatching and flora tours.
- Sustainable gardening community workshops to encourage reduced water and

fertiliser use and native plantings adjacent the Yellagonga Wetlands.

- Yellagonga school and community educational resources available on the City's website.
- Ongoing distribution and displays of existing and new brochures and posters to raise awareness of key Yellagonga conservation issues.

# Targets / Timeframes

Think Green Environmental Education Program delivered in accordance with agreed timeframes.

# **Project Partners**

Relevant tour guides, community groups, State government agencies.



# Stormwater Management

# **Existing Project**

# **Project Description**

Urbanisation has resulted in many impervious surfaces, with traditional piped drainage networks and altered topography, which has significantly changed the natural hydrological regime in the Yellagonga Wetlands. The direct discharge of stormwater into wetlands via piped outfalls is considered to be an ongoing source of pollution into these systems.

The City of Joondalup has completed an upgrade of all its outfalls in the Yellagonga Catchment as part of the implementation of the YICM Plan 2009-2014. To further improve the quality of water infiltrating to groundwater the City is delivering upgrades to sump infrastructure through the Stormwater Drainage Program - Sump Beautification Project. The project aims to further improve biofiltration of City sumps and increase amenity.

The City has identified a number of sumps adjacent to the Yellagonga Wetlands that require improvement or upgrading, these include those located in Edgewater, Joondalup, Kingsley and Woodvale.

# **Project Objectives**

- Manage quality and quantity of stormwater in the Yellagonga Catchment, prior to reaching Yellagonga Wetlands.
- Protect Yellagonga Wetlands from contaminants.
- Improvement of sumps adjacent the Yellagonga Wetlands within the City of Joondalup to effectively manage water quality and quantity.

#### Scope

The sumps will be assessed, ranked and prioritised based on criteria such as environmental impact, flooding risk and visual improvement. The Program for upgrading of sump infrastructure will occur in accordance with the City of Joondalup Stormwater Management Policy.

#### Targets / Timeframes

- Sump Beautification Project selection of sites to be completed by December 2015.
- Review of the City's Stormwater Management Policy by 2015.

#### **Project Partners**

Department of Water.

## **Conservation Maintenance Schedule**

# **Existing project**

## **Project Description**

The City of Joondalup has management responsibility for over 500 hectares of natural bushland contained within 108 reserves. The bushland is comprised of coastal vegetation, remnant bushland fragments in urban areas, and small areas of wetland vegetation. The City of Joondalup also undertakes extensive detailed surveys of their bushland as part of the Local Biodiversity Program. The bushland is prioritised for management according to the condition and ecological values of the site. The City of Joondalup managed sites in Yellagonga Regional Park include Neil Hawkins Park and a small section of bushland to the south and Picnic Cove Park. The majority of Yellagonga Regional Park is managed by the Department of Parks and Wildlife particularly through its conservation maintenance program.

The City's Conservation Maintenance Schedule includes the planning and implementation of conservation works to ensure its two sites within Yellagonga Regional Park are maintained and enhanced to achieve quality recreational amenity, optimal vegetation condition and wildlife habitat.

Shared information and coordination of conservation works are undertaken through the Yellagonga Regional Park Community Advisory Committee facilitated by the Department of Parks and Wildlife.

# **Project Objectives**

- Maintain habitat for wildlife.
- Protect and enhance local native flora.
- Maintain recreational parks to a high standard.

#### Scope

The project will implement a Conservation Maintenance Schedule that ensures regular programmed visits to all sites.

## Targets / Timeframes

Conservation maintenance activities implemented in accordance with the approved Conservation Maintenance Schedule. The Conservation Maintenance Schedule reviewed annually.

#### **Project Partners**

Department of Parks and Wildlife.

# Climate Change Strategy 2014-2019

# **New Project**

# **Project Description**

Planning for the future impacts of climate change is an important emerging issue for local government. Climate change affects a number of areas that local government is responsible for managing including infrastructure, health services, water management, emergency management and the natural environment.

The effects of climate change will vary in scale and nature across the globe but will impact on temperature, rainfall, intensity and frequency of extreme weather events, wind strength and patterns, and ocean temperatures and currents. In regards to the Yellagonga Wetlands water availability will continue to decline with reduced rainfall which will have a significant impact on the health and viability of the wetland areas.

The development and implementation of the City's Climate Change Strategy will assist the City to minimise and prepare for these impacts while increasing the resilience of the community and the natural environment. The Climate Change Strategy identifies a number of projects that will contribute to reducing the impact of future climates on the Yellagonga Wetlands including:

Project 1.4	Rainfall Monitoring and Stormwater Management
Project 1.5	Review of the Stormwater Management policy
Project 3.1	Water Recycling Feasibility Study
Project 3.2	Rain Sensor Program
Project 3.3	Parks Redevelopment Program
Project 4.1	Yellagonga Integrated Catchment Management Plan Review
Project 4.4	City of Joondalup Fire Management Plan
Project 5.9	City Water Plan
Project 6.1	Mosquito Monitoring Program

#### **Project Objectives**

- Ensure relevant projects within the Climate Change Strategy that contribute to the resilience of the Yellagonga Wetlands are implemented.
- Ensure the implementation of the Climate Change Strategy takes into consideration the likely impacts on the Yellagonga Wetlands.

#### Scope

The relevant projects will be implemented in accordance with the Climate Change Strategy Implementation Plan and progress will be assessed on an annual basis.

#### Targets / Timeframes

Climate Change Strategy projects are to be delivered as per the Council approved Climate Change Strategy and annual progress reports presented to Council by June each year.

#### **Project Partners**

Relevant State government agencies.

# Review of the City's Local Planning Strategy and Local Planning Scheme

# Existing project

# **Project Description**

Local Governments have scope to recognise and promote integrated catchment management through local planning processes including Local Planning Strategies and local planning policies developed under Local Planning Schemes.

The City's Local Planning Strategy (LPS) outlines the vision and strategic planning direction for the City over the next 15 to 20 years. The City's District Planning Scheme is the document that controls how land may be used within the City of Joondalup. The City is currently finalising its Local Planning Strategy and undertaking a review of the current *District Planning Scheme No. 2* (DPS2) with a view of putting in place a new Local Planning Scheme. The strengthening of integrated catchment management considerations into the next Local Planning Strategy will ensure that specific measures can be incorporated into the provisions of a local planning policy developed under the new Local Planning Scheme.

## **Project Objectives**

- Ensure the City's next Local Planning Strategy adequately recognises and addresses impacts to the Yellagonga Wetlands.
- Ensure that integrated catchment management is considered in the City's land use planning decisions.

# **Project Scope**

#### The project will include:

- Consideration of integrated catchment management principles and the impacts of development on the Yellagonga Wetlands in the next review of the City's Local Planning Strategy.
- Refer to the City's Stormwater Management Policy to set integrated catchment management standards for subdivision and planning approval processes to address the impacts of development on the Yellagonga Wetlands.

#### Targets / Timeframes

New Local Planning Strategy developed by 2019.

## **Project Partners**

Relevant State government agencies.

#### **CITY OF WANNEROO PROJECTS**

# Yellagonga Ecotourism and Community Awareness Program

## **New Project**

## **Project Description**

Environmental education across the community is vital to promote ownership and appreciation of the local environment. The Yellagonga Ecotourism and Community Awareness Program will develop discrete education initiatives, targeting schools, residents, communities, and visitors to the City, to address key environmental issues and encourage greater environmental stewardship by the community.

# **Project Objectives**

- Increase the community's understanding of contaminant inputs into Yellagonga wetlands.
- Provide data upon which sound management decisions can be made.
- Reduce number of negative incidences associated with poor water quality.

# Scope

## The project will:

- Organise and run Catchment Education Days that provide local excursions and inclass activities for local schools.
- Engage the 'Beyond Gardens' team and arrange seminars and workshops that aim to encourage native landscaping and reduce fertiliser use in residential gardens.
- Identify key tourism features of Yellagonga Regional Park and investigate the development of a "Yellagonga Regional Park" information brochure for the City of Wanneroo.
- Implement the Wangara Industrial Area education and awareness program.
- Develop and implement an education and awareness program that targets industries with the potential to contaminate groundwater and stormwater that enters the wetlands.
- Develop Catchment tours to highlight threats and issues.
- Seek funding to promote and run events in Yellagonga Regional Park.
- Organise and run other community events that benefit the wetland such as night stalks, spring guided walks, and winter planting days.

#### Targets / Timeframes

Community events and Ecotourism initiatives will be organised on a case by case basis throughout the year. Feedback on the number and type of events will be provided through the annual report to Council for YICM Plan projects.

Preparation of the education and awareness program for targeted industries will commence by December 2015, with implementation of the program being ongoing and dependent on available resources.

# Project Partners

Department of Parks and Wildlife.



# **Stormwater Management Plans**

# **Existing Project**

## **Project Description**

Urbanisation has resulted in many impervious surfaces, with traditional piped drainage networks and altered topography, which has significantly changed the natural hydrological regime in Yellagonga Wetlands. The direct discharge of stormwater into wetlands via piped outfalls is considered to be an ongoing source of pollution into these systems. Some drainage sub catchments consist of potentially greater polluting land uses than others, such as industry, poultry farming and horticultural practices.

The City of Wanneroo has recently commenced the upgrade of its stormwater infrastructure within the Yellagonga catchment. This initial work is to be continued with additional works being carried out within the remaining stormwater catchments that lead into the Yellagonga wetlands.

The YICM Plan has detailed many of the early elements required in the development of a Stormwater Management Plan for the Yellagonga catchment. These include:

- a) Stakeholder involvement and analysis of sub-catchments.
- b) Identification of catchment characteristics, condition and practices.
- c) Identification of the values of the receiving environment Yellagonga Regional Park.
- d) Identification of the stormwater threats.
- e) Identification of priority sub-catchments for upgrade.

Formal and detailed management of the stormwater infrastructure within the Yellagonga catchment area has been set out within the City of Wanneroo's Infrastructure Directorate's 10 Year Plan. The process will now be completed over the course of a number of years, with details of the process outlined in the scope of this project.

# **Project Objectives**

- Manage quality and quantity of stormwater in the Yellagonga catchment, prior to reaching Yellagonga wetlands.
- Protect Yellagonga wetlands from contaminants.
- Upgrade all appropriate infrastructure in the catchment to effectively manage water quality and quantity.
- Complete Gap Analysis and stormwater drainage catchment study by 30 June 2015.
- Consider a phased role out of the outcomes of the stormwater catchment study, subject to funding allocations.

#### Scope

The project will produce a Stormwater Management Plan for each sub-catchment within the Yellagonga catchment following the process outlined in the Department of Water's Stormwater Management Manual for Western Australia. Each Stormwater Management Plan will:

- Identify management objectives.
- Identify the management options.
- Develop management actions.
- Include an Implementation Plan.

In addition to the works to be carried out within the individual sub-catchments, the following is to be completed over the course of the project as a whole:

- Summarise past design strategies and extent to which they were implemented.
- Identify shortcomings/failings in previous strategies.
- Implement recommendations of the Gap Analysis and Stormwater Drainage Study.
- Monitor water quantity and quality of water entering the Wangara Sump.

## Targets / Timeframes

Appoint a consultant to complete a Gap Analysis and Stormwater Drainage Catchment Study by June 2015. The Gap Analysis Study will identify individual actions that will need to be prioritised for further implementation of the project.

#### **Project Partners**

Nil



## **Contaminated Sites**

# **Existing Project**

## **Project Description**

Historical and existing land uses may result in contamination of soils throughout the Yellagonga catchment. For example, the previous use of persistent pesticides or inappropriate disposal of industrial compounds may have an adverse effect on the quality of the groundwater entering the wetlands.

Lot 9005 Motivation Drive, Wangara has been classified as "Possibly contaminated, investigation required" by the Department of Environment Regulation (DER). Other suspected sites in the Yellagonga catchment on the Wanneroo side are yet to be classified by the DER.

Site investigations, involving sampling and analysis, have commenced for the City of Wanneroo owned contaminated site at Lot 9005 Motivation Drive, Wangara.

# **Project Objectives**

- Identify any contaminated sites owned or managed by the City of Wanneroo in the Yellagonga catchment.
- Remediate City owned or managed contaminated sites in the Yellagonga Catchment.

# Scope

# The project will:

- Collate classification of City owned or managed potentially contaminated sites in the Yellagonga catchment.
- Engage consultants to conduct sampling and analysis of contaminated sites classified by the Department of Environment and Conservation (DEC) as requiring further investigation.
- Develop plans for remediation works if necessary.

#### Targets / Timeframes

Appoint a consultant to investigate and assess the next stage of contaminated site investigations for Lot 9005 Motivation Drive in the 2014/2015 financial year.

## **Project Partners**

Department of Environmental Regulation.

# **Conservation Maintenance and Capital Works**

# **Existing Project**

## **Project Description**

The City of Wanneroo has over 140 conservation reserves under its control including 32 kilometres of Coastal reserves, numerous Wetland reserves and Bushland reserves. In all approximately 2,500 hectares of land are under management. In 2003, a Biodiversity Assessment was carried out on 94 conservation reserves in the City of Wanneroo, which highlighted the management needs of these reserves to maintain or improve biodiversity values.

It was recognised that in order to manage the City of Wanneroo's conservation areas in an environmentally responsible manner that staffing numbers needed to increase and formalised procedures be developed to reflect these environmental responsibilities.

The Capital Works component of this project will include the installation of infrastructure such as fencing and controlled access, wetland bank stabilization, control of exotic flora species and planting and revegetation works.

The maintenance of reserves within the Yellagonga catchment includes pest and weed management, removal of dead trunks and trees for fire management purposes, and extensive revegetation works.

### **Project Objectives**

- Ensure that natural areas are maintained and enhanced.
- Improve and maintain habitat for local wild life.
- Protect unique and diverse flora for future generations.
- Rehabilitate key aspects of the Regional Park and its catchments.

## Scope

# The project will:

- Maintain and improve biodiversity values of conservation reserves and other natural areas within the Regional Park and associated catchments.
- Develop staff infrastructure that meets the above objectives.
- Ensure constant improvement on existing maintenance schedules and arrange regular programmed visits to all sites.
- Rehabilitate key areas within the Regional Park and surrounding catchments by undertaking the following:
  - Revegetation.
  - Pest and weed control.
  - Habitat creation and development of fauna protection areas.

# Targets / Timeframes

Maintenance Schedules for Conservation Reserves are to be reviewed monthly and aim to ensure that all Conservation Reserves are attended to once per fortnight to ensure hazards

are identified and actioned in a timely manner.

Capital Works are to aim to reduce the percentage cover of invasive species such as Typha and reintroduce displaced native vegetation in order to increase species richness over time. No timeframe is set due to the ongoing nature of the works.

Other targets include the reclamation of dryland turf areas for return to historical riparian fringe ecosystem. No timeframe is set due to the ongoing nature of the works.

**Project Partners** 

Nil



# **Local Planning Framework**

# **Existing Project**

# **Project Description**

The City's Local Planning Framework refers to the various planning instruments which collectively guide the future land use and development in the district. The main elements of the current Framework are the District Planning Scheme No.2 (DPS 2), Local Planning Policies (LPP's) and Structure Plans prepared under DPS 2.

A new Framework is now being prepared that involves the preparation of a Local Planning Strategy, review of DPS 2 and its associated LPP's, and a review of a number of other City strategies and policies which are now considered dated.

# **Project Objectives**

- To provide input into the preparation of the new Local Planning Framework aimed at
  ensuring that the new Framework has proper regard to, and includes appropriate
  measures for, the protection of the environmental values of Yellagonga Regional
  Park, particularly in respect to the planning and control of land use and development
  in the surface and groundwater catchment of the Yellagonga wetlands.
- Achieve sustainable development and use of land across the City of Wanneroo through integrated land use planning.
- Formalise and strengthen policy statements and positions in order to guide land use planning and provide certainty to developers and users of land.
- Ensure that the City's Planning Framework can provide positive environmental outcomes for the City's natural environments.

#### Scope

The Local Planning Framework will assist in reporting on the ability of new developments to meet the City's community aspirations and promises as set out in the Local Planning Framework. The key elements of the new Framework are:

- New Local Planning Strategy.
- New Local Planning Scheme No. 3.
- New and revised Local Planning Policies.

## Targets / Timeframes

To have final versions of the Local Planning Scheme No. 3 and the Local Planning Strategy endorsed by the Western Australian Planning Commission by June 2018. However, this is approximate and actual timing of the projects will depend on a range of factors.

## **Project Partners**

Department of Planning.

# Planning Framework for the East Wanneroo Structure Plan Area

# **New Project**

## **Project Description**

In January 2011, the East Wanneroo Structure Plan (EWSP) was released by the State planning agencies. The EWSP has identified areas of current rural and State Forest land (which is generally located to the east of the existing residential areas stretching from Hocking / Pearsall in the south to Banksia Grove in the north) as potential urban and industrial land uses. Most of this land is expected to fall within the broader groundwater catchment of the Yellagonga wetlands.

Over coming years, further detailed planning of this area will be done to eventually enable it to be developed for urban and industrial uses. This detailed planning will result in the preparation of a Planning Framework specifically for the EWSP area, which will include District and Local Structure Plans, which will ultimately guide the future development of this area.

# **Project Objectives**

To provide input into the preparation of the Planning Framework for the EWSP area aimed at ensuring that the new framework has proper regard to, and includes appropriate measures for, the protection of environmental values of the Yellagonga Regional Park, particularly in respect to the planning and control of land use and development within the broader groundwater catchment area that encompasses the Yellagonga wetlands.

# Scope

Key elements of the new Planning Framework which the above input will be important for are:

- New land use zonings under the Regional and Local Planning Schemes.
- New District Structure Plans.
- New Local Structure Plans.
- Environmental studies and Management Plans prepared in support of, and in order to alleviate impacts of the above planning elements.

#### Targets / Timeframes

Rezoning of areas from their existing land uses to Urban under the Metropolitan Region Scheme (MRS) should occur by December 2016, with approval of District Structure Plans in the East Wanneroo area to be completed by December 2018. However, this is approximate and actual timing of the projects will depend on a range of factors.

# **Project Partners**

Department of Planning.

# Appendix 1 – Key Achievements of YICM Plan 2014-20192009-2014

## **Joint Projects**

- Management Framework and Memorandum of Understanding
  - A Memorandum of Understanding and Management Framework were developed at the beginning of the YICM Plan to ensure commitment from both Cities to deliver the Plan.
- Water Quality Mapping and Monitoring Program
  - Surface water of the Yellagonga Wetlands has been sampled on a monthly basis to determine nutrient and metal levels since 2010 to collate regular water quality data and assess the condition.
  - Further groundwater bores were installed by the City of Joondalup to enable the commencement of the groundwater monitoring program in 2012.
  - o Annual reporting of issues and recommendations to executive management.
  - Recommendations to research further major pollutant source points and to improve water quality, have been investigated or implemented to determine nutrient and metal levels.
  - A four year review is underway of all the research undertaken for the Water Quality Mapping and Monitoring Program.

# Scientific Investigations

- Completion of the research project: Nutrients Entering and Leaving Beenyup Swamp over the Periods of Water Flow and analysis of metal samples taken in association with this project. Reporting of issues and recommendations to executive management.
- The Midge Steering Group in partnership with external stakeholders undertook investigations regarding the installation of 'floating vegetated islands' at Lake Goollelal as a potential water quality improvement initiative.

#### Acid Sulphate Soils

- A three stage site specific acid sulphate soils investigation has been undertaken and arrangements for seeking consultancy services to develop an acid sulphate soils management plan for this area is in process.
- Yellagonga Resource Allocation Strategy
  - A gap analysis and Resource Allocation Strategy schedule was prepared in liaison with the Department of Parks and Wildlife. The tasks of this schedule have been reallocated under future projects.

#### **City of Joondalup Individual Projects**

- Yellagonga Community Awareness Program including delivery of:
  - Yellagonga School Program of free fauna and wetland ecology excursions/ incursions and educational resource materials.
  - World Wetlands Week Program of community displays, promotion of the Park at the annual WA Wetland Management Conference and community tours.
  - Water Quality Awareness Program including the completion of the Green Frog Drain Stencilling Program in collaboration with the Friends of Yellagonga and education of stormwater pollution including catchment model demonstrations.
  - Prevention of Hand-feeding Wildlife Campaign including improved signage, explanatory brochures and posters.
  - Turtle Awareness campaign including residential deliveries of brochures raising awareness of the long-necked turtle vulnerabilities and support available and successful applications of road signage.
  - Responsible Pet Ownership campaign has involved the production and delivery of flyers to promote the wildlife conservation significance of the Park and responsible management of cats and dogs.
  - Sustainable Gardening Workshops to encourage local native plantings and reduced fertiliser and water use for areas adjacent the Park.
  - o Community Fire-watch Program involving research and distribution of arson targeted wildfire data of the Park to Neighbourhood Watch coordinators.
  - Picnic Cove interpretive signage was completed to promote the Yellagonga catchment and wildlife.

#### Yellagonga Ecotourism

o Continuation of ecotourism initiatives including evening fauna spotting, bird watching and Aboriginal cultural heritage tours.

## Stormwater Management Plans

- All outfalls within the City's boundaries that discharged directly into the Yellagonga Wetlands were upgraded by 2009 and only future sump upgrades were required. Sump upgrades have been undertaken at Neil Hawkins Park and Lakeway Drive.
- A new Stormwater Management Policy was adopted by Council in August 2012

## Local Biodiversity

- Biodiversity linkages reflecting plant communities and soil types between the Yellagonga Wetlands and the coast have been planted through the lconic Landscaping Project.
- o A Pathogen Management Plan was completed in 2013 to be implemented

within City managed areas of the Park.

#### Conservation Maintenance Schedule

 Conservation maintenance of the two City managed sites within the Park, Neil Hawkins Park (including bushland south) and Picnic Cove, included weed mapping, ongoing weeding, planting, fencing and litter removal and nesting box installation for Carnaby's Black Cockatoos.

#### Water Plan

The City of Joondalup monitors and reports monthly on its groundwater use to ensure allocations set by the Department of Water and the targets outlined in the City Water Plan are met. Further water efficiency projects that benefit the Yellagonga Wetlands include soil moisture monitoring, a bore maintenance program, a rain sensor program and irrigation upgrades.

## **City of Wanneroo Projects**

# • Stormwater Management Plans

- Stage 1 of the Wangara Sump upgrade has been completed, with stage 2 of the upgrade in the design process.
- Design stage of the Church Street Drain has been completed.
- Stormwater infrastructure within Luisini Park has been completed as a part of the upgrade to stormwater infrastructure within the eastern surface water catchment area of Lake Joondalup.

#### Green Frog Stenciling

 The Green Frog Stenciling program was completed in 2011 with support from the Friends of Yellagonga.

#### Local Biodiversity

The City of Wanneroo's Local Biodiversity Strategy (2011-16) was adopted by Council on 3 May 2011. The Local Biodiversity Strategy (LBS) sets targets for the protection of native vegetation complexes within the City. For wetlands, the LBS states that all vegetation associated with wetlands in good or better condition should be protected.

## Water Management Strategy

- The City's Public Open Space Policy was adopted in 2010 and includes provisions relating to urban water management issues and water sensitive urban design. This translates to an increase in the quality of water entering the catchment through stormwater.
- The City's Urban Water Management Policy was adopted by Council in 2013. This Policy ensures that development within the City optimises the use and management of urban water resources such as rainwater, stormwater, groundwater, drinking water and wastewater. This provides assurance that the water entering the wetlands through the ground is not contaminated by development further up catchment.

- Water Conservation Plan
  - The City's Water Conservation Plan was endorsed by Council on 7 February 2012. This Plan allows the City to achieve water use efficiency by improving water usage and management.



# **Appendix 2- Strategic Context**

#### **Local Context**

# City of Wanneroo

The Building a Future Together - Strategic Community Plan 2013/14 – 2022/23 is the City of Wanneroo's long-term vision capturing the aspirations of the community and describing the City's objectives. It also provides strategic guidance to the City regarding priority focus areas and direction and informs the Corporate Business Plan. This is also the key document for Council to track and report back to the community on progress. The Plan includes four pillars, one of which is 'Environment'. The aspiration identified for the Environment pillar is for 'A healthy and sustainable natural and built environment'.

The development and implementation of the Yellagonga Integrated Catchment Management Plan 2015-2019 will help the CoW achieve this aspiration. Other CoW strategic documents, policies and local laws that are relevant to the YICM Plan 2015-2019 are listed in Table 7.

## **Local Biodiversity Strategy 2011–2016**

Implementation of the Local Biodiversity Strategy will help integrate biodiversity protection into land use planning, commit to ongoing action and proposes new projects to improve biodiversity conservation in the City of Wanneroo.

#### Local Environment Plan (LEP) 2009-2014

Strategies of the LEP provide the benchmark for operational plans, projects, and proposals. The intent of the LEP is to ensure that the City's operations meet the community's standards for environmental performance, and to effectively manage the impact and behaviour of those stakeholders whom the City can influence.

#### **Smart Growth Strategy**

The Smart Growth Strategy was developed to more effectively manage growth in the City, in both new and existing suburbs. The strategy has six key principles, one of which is Long Term Health of the Environment.

#### **Local Planning Policy 4.1: Wetlands (2010)**

The objectives of the Policy are to ensure development within the City of Wanneroo appropriately protects and manages the environmental attributes of wetlands and also recognises the value and benefit of wetlands to the local environment and community.

#### **Local Planning Policy 4.8: Tree Preservation Policy (2006)**

To provide a mechanism to protect significant trees of the City within the following specified areas: vacant land and bushland which will be subject to future development; and existing and proposed public open space reserves.

#### Animals Local Law 1999 and Animals (Amendment) Local Law 2008

Provides for the regulation, control and management of the keeping of animals within the City of Wanneroo. The effect of this local law is to establish the requirements with which owners and occupiers of land within the district must comply in order to keep animals and provides the means of enforcing the local law.

Table 7 City of Wanneroo local law and policy relevant to the YICM Plan 2015-2019

# City of Joondalup

Joondalup 2022: Strategic Plan 2012–2022 is the City's long-term strategic planning document; outlining its commitment to achieving the vision and aspirations of its community and regional stakeholders. One of its key focus areas is the natural environment which contains the aspirational outcome:

The City is a global leader in adaptive environmental management. It works closely with the community to protect and enhance the natural environment, while celebrating and showcasing its natural assets to the world.

The development and implementation of the Yellagonga Integrated Catchment Management Plan 2015-2019 will help the CoJ achieve this aspirational outcome. Other CoJ strategic documents, policies and local laws that are relevant to the YICM Plan 2015-2019 are listed in Table 8.

## **Biodiversity Action Plan 2009–2019**

The Plan has been developed to ensure the value of its natural assets are recognised and to provide direction for the City's biodiversity management activities over the next ten years.

#### **Environment Plan 2014-2019**

Guides the City's strategic response to local environmental pressures. The purpose of the Plan is to ensure that the City's operations are delivered in an environmentally sustainable manner and that the City takes measures to effectively influence positive environmental behaviours within the community.

#### **Climate Change Strategy 2014-2019**

Provides guidance to the City's climate change management activities and has a dual purpose of both mitigation (to continue to reduce greenhouse gas emissions to minimise the severity of climate change) and adaptation (to implement strategies to ensure the City is prepared and able to adapt to current and future impacts of climate change).

# **Sustainability Policy**

The objective of the policy is to outline the City's commitment to integrating sustainable practices into all local government functions and services.

#### **Stormwater Management Policy**

The objective of the policy is to ensure stormwater is managed to protect environmental, social and economic values and to facilitate the integration of water sensitive design principles into planning and development within the City of Joondalup.

#### Animals Local Law 1999 and Animals (Amendment) Local Law 2010

Provides for the regulation, control and management of the keeping of animals within the City of Joondalup. The effect of this local law is to establish the requirements with which owners and occupiers of land within the district must comply in order to keep animals and provides the means of enforcing the local law.

Table 8 City of Joondalup Local Law and Policy Relevant to the YICM Plan 2015-2019

# **Regional Context**

Regional policy documents relevant to the management of the Yellagonga catchment are identified in Table 9.

#### **Bush Forever (2000) Department of Planning**

The aim is to provide a policy and implementation framework that will ensure bushland protection and management issues in the Perth Metropolitan Region are appropriately addressed and integrated with broader land use planning and decision-making.

#### Bushland Policy for the Perth Metropolitan Region (State Planning Policy No.2.8) (2010)

The aim of the policy is to provide a policy and implementation framework that will ensure bushland protection and management issues in the Perth Metropolitan Region are appropriately addressed and integrated with broader land use planning and decision-making.

#### **Draft Gnangara Sustainability Strategy (2009)**

A cross-government initiative working on an action plan that will ensure the sustainable use of water for drinking and commercial purposes and to protect the environment.

Table 9 Regional Policy Relevant to the YICM Plan 2015-2019

#### **State Context**

State legislation and policy documents relevant to the management of the Yellagonga catchment are identified in Table 10.

#### **Environmental Protection Act 1986**

Provides for the prevention, control and abatement of pollution and environmental harm, for the conservation, preservation, protection, enhancement and management of the environment and for matters incidental to or connected with the foregoing.

#### Wildlife Conservation Act 1950

Provides for the conservation and protection of wildlife.

#### Planning and Development Act 2005

Provide for a system of land use planning and development in the State and for related purposes.

#### Water Resources (State Planning Policy 2.9) (2006)

Provides clarification and additional guidance to planning decision-makers for consideration of water resources in land use planning strategy.

## Better Urban Water Management Framework (2008)

Facilitates better management of urban water resources by ensuring an appropriate level of consideration is given to the total water cycle at each stage of the planning system and provides guidance on the implementation of State Planning Policy 2.9 Water Resources.

# Securing Western Australia's water future – A position paper (2013)

Sets out a proposed legislative and policy framework to help deliver new water management solutions in Western Australia.

Table 10 State Policy and Legislation Relevant to the YICM Plan 2015-2019

#### **National Context**

National legislation and policy documents relevant to the catchment management are identified in Table 11.

#### **Environment Protection and Biodiversity Conservation Act 1999 (EPBC Act)**

Is the Australian Government's central piece of environmental legislation. It provides a legal framework to protect and manage nationally and internationally important flora, fauna, ecological communities and heritage places.

Threat abatement plan for disease in natural ecosystems caused by Phytophthora cinnamomi, Commonwealth of Australia (2014)

This national threat abatement plan came into force on 31 January 2014 and addresses the key threatening process 'Dieback caused by the root-rot fungus *Phytophthora cinnamomi*, which is listed under the Commonwealth *EPBC Act*.

## Australia's Biodiversity Conservation Strategy 2010 – 2030, Commonwealth of Australia (2010)

The Strategy is a guiding framework for biodiversity conservation for all sectors - government, business and the community. The Strategy sets out priorities which will direct efforts to achieve healthy and resilient biodiversity and provide us with a basis for living sustainably.

Australia's Biodiversity and Climate Change. A strategic assessment of the vulnerability of Australia's biodiversity to climate change. Commonwealth of Australia (2009)

Is an assessment of the vulnerability of Australia's biodiversity to climate change, commissioned by the Australian Government to help increase our understanding of how to help Australia's rich biodiversity adapt to climate change.

#### Australia's Native Vegetation Framework, COAG (2012)

This Framework is a joint initiative of the Australian, state and territory governments and outlines a coordinated national approach to native vegetation management and provides a mechanism through which the native vegetation management commitments agreed to by all Australian governments can be progressed.

Table 11 National Policy and Legislation Relevant to the YICM Plan 2015-2019

## **International Context**

International policy documents relevant to catchment management are identified in Table 12.

#### Japan Australia Migratory Birds Agreement (Australia Treaty Series 1981 No.6) (JAMBA)

The JAMBA agreement lists terrestrial, water and shorebird species which migrate between Australia and Japan. The agreement requires the parties to protect migratory birds and includes provisions for cooperation on the conservation of threatened birds.

#### China Australia Birds Agreement (Australian Treaty Series 1988 No.22) (CAMBA)

The CAMBA agreement lists terrestrial, water and shorebird species which migrate between Australia and China. The agreement requires the parties to protect migratory birds.

# Republic of Korea-Australia Migratory Bird Agreement 2007 (ROKAMBA)

The ROKAMBA formalises Australia's relationship with the Republic of Korea in respect to migratory bird conservation and provides a basis for collaboration on the protection of migratory shorebirds and their habitat.

# The Convention on the Conservation of Migratory Species of Wild Animals (1983) (Bonn Convention)

Is an intergovernmental treaty that aims to conserve terrestrial, aquatic and avian migratory species throughout their range. Migratory species which are native to Australia and are included in the appendices to the Bonn Convention.

# The Convention on Wetlands of International Importance (1971) (Ramsar Convention)

Is an intergovernmental treaty that provides the framework for national action and international cooperation for the conservation and wise use of wetlands and their resources. Australia currently has 65 wetlands of international importance listed under the Ramsar Conventions (Yellagonga is not one of them).

Table 12 International Legislation Relevant to the YICM Plan 2015-2019

# 5.0 REFERENCES

Allen, A.D., 1976, The Swan Coastal Plain – Hydrogeology of superficial formation in *Groundwater resources of the Swan Coastal Plain*, Carbon, B.A. (Ed), CSIRO Division of Land Resources Management, pp 12-33.

Australian Government, 2014, *Atlas of Living Australia*, accessed on 6 May 2014: <a href="http://biocache.ala.org.au/explore/your-area#31.7840219|115.80041510000001|12|ALL SPECIES.">http://biocache.ala.org.au/explore/your-area#31.7840219|115.80041510000001|12|ALL SPECIES.</a>

Bamford, M.J. and Bamford, A.R., 1990, Yellagonga Regional Park: A preliminary survey of the vertebrate fauna'.

Bekle, H., 2007, 'Birds,' in *Yellagonga wetlands;* in *A study of the water chemistry and aquatic fauna*, Kinnear, A and Garnett, P (Eds), Research Report No. 1 Centre for Ecosystem Management, Edith Cowan University, Perth Western Australia, pp. 89-112.

Bickford, S and Gell, P., 2005, Holocene vegetation change, Aboriginal wetland use and the impact of European settlement on the Fleurieu Peninsular, South Australia, *The Holocene*, **15**, pp. 200-215.

Bunny, B.J. and Mouritz, M., 1995, *Urban integrated catchment management*, City of Canning, Perth Western Australia.

Bureau of Meteorology, 2014, *Monthly summary climate statistics for Perth Airport Weather station*, accessed on 11 April 2014:

http://www.bom.gov.au/climate/averages/tables/cw 009021.shtml.

City of Joondalup, 2014, *Draft Climate Change Strategy 2014-2019*, Perth, Western Australia.

Climate Commission, 2011, *The Critical Decade: Western Australia climate change impacts*, Climate Commission.

Congdon, R., 1979, *Hydrology, nutrient loading and phytoplankton in Lake Joondalup: a feasibility study*, Department of Environment and Conservation, Perth, Western Australia, Bulletin 67.

Commonwealth Scientific and Industrial Research Organisation (CSIRO), 2007, Climate Change in Australia – Technical Report, CSIRO.

Davis, J.A. Rosich, R.S. Bradley, J.S. Growns, J.E. Schmidt, L.G. and Cheal, F., 1993, Wetland Classification on the basis of water quality and invertebrate community data, In *Wetlands of the Swan Coastal Plain (vol 6.)* pp.242, Water Authority of Western Australia and the Environmental Protection Authority.

Department of Conservation and Land Management and the Cities of Joondalup and Wanneroo, 2003, Yellagonga Regional Park Management Plan 2003-2013, prepared for the

Conservation Commission of Western Australia, Perth Western Australia.

Department of Environment, 2004, *Perth Groundwater Atlas*, Second Edition, Perth Western Australia.

Department of Environment and Conservation, n.d., What are acid sulfate soils? Acid Sulfate Soils, Fact Sheet 1.

Department of Water, 2008a, *Perth Regional Aquifer Modeling Systems (PRAMS) Model Development: Hydrology and Groundwater Modelling*, Report No. HG 20.

Department of Water, 2008b, 'Review of Ministerial Conditions on the groundwater resources of the Gnangara Mound,' Draft, Department of Water, Water Allocation Branch, Perth.

Hamann, J.A., 1992, Lake level changes within the Yellagonga Regional Park: A historical perspective, Honours thesis, Edith Cowan University, Perth Western Australia.

Hill, A.L., Semeniuk, C.A., Semenuik, V and Del Marco, A., 1996, *Wetlands of the Swan Coastal Plain (vol 2B)*, Water and Rivers Commission, Department of Environmental Protection, Perth.

Hudon, C., 2004, 'Shift in wetland plant composition and biomass following low-level episodes in the St. Lawrence River: Looking into the future,' *Canadian Journal of Fisheries and Aquatic Sciences*, **61**, pp. 603-617.

Indian Ocean Climate Initiative (IOCI), 2010, WA Rainfall – What the past can tell us, and what the future may hold, IOCI.

Keighery, G., 2002, 'The enemy within: native environmental weeds of Western Australia,' in 13<sup>th</sup> Australian Weeds Conference – Papers and Proceedings, H. S. Jacob, J. Dodd, J.H. Moore (Eds), Plant Protection Society, Perth, pp. 93-95.

Kinnear, A and Garnett, P., 1997a, 'Macroinvertebrates' in *Yellagonga wetlands;* in *A study of the water chemistry and aquatic fauna*, Kinnear, A and Garnett, P (Eds), Research Report No. 1 Centre for Ecosystem Management, Edith Cowan University, Perth Western Australia, pp. 63-88.

Kobryn, H.T., 2001, Land use changes and the properties of stormwater entering a wetland on a sandy coastal plain in Western Australia, PhD Thesis, Murdoch University, Perth.

McArthur, W.M and Bartle, G.A., 1975-76, Landforms and soils and the Perth metropolitan north-west corridor – Western Australia, Land Resources Management series No. 5. Department of Lands and Survey and the CSIRO Division of Land Resources Management.

National Climate Change Adaptation Research Facility (NCCARF), 2011, Report Card of Climate Change and Western Australian Aquatic Ecosystems, Eds. K. Kauhanen, J. Chambers and F. D'Souza.

Noss, R.F and Csuti, B., 1997, 'Habitat fragmentation,' in *Principles of conservation biology* (2<sup>nd</sup> edn), G.K. Meffe and C.R. Carroll, Sinauer Associates Inc (Eds), Massachusetts, pp.

269-307.

Ove Arup and Partners, 1994, *Yellagonga Regional Park – Drainage Study*, Unpublished Report, Perth Western Australia.

Regeneration Technology, 2002, 'Weed control and revegetation plan,' Report prepared for Department of Conservation and Land Management.

Risbey, D.A., 2000, *The impact of cats and foxes on small terrestrial vertebrates and the control of feral cats on Heirisson Prong*, PhD Thesis, Murdoch University, Perth, Western Australia.

Saunders, G., Coman, B., Kinnear, J and Braysher, M., 1995, *Managing vertebrate pests:* Foxes, Australian Government Publishing Service, Canberra.

Van der Welle, M.E.W., Roelofs, J.G.M, Op den Camp, H.J.M and Lamers, L.P.M., 2007, 'Predicting metal uptake by wetland plants under aerobic and anaerobic conditions,' *Environmental Toxicology and Chemistry*, **26**, pp. 686-694.

Vear, K. and Dell, B. (eds), 2004, Arresting Phytophthora Dieback: The Biological Bulldozer, World Wild Fund for Nature (WWF) Australia and Dieback Consultative Council, Perth, WA.

Western Australia Water Authority, 1995, 'Review of proposed changes to environmental conditions,' Gnangara Mound Groundwater Resources (Section 46), Water Authority of Western Australia.

Western Australian Planning Commission, n.d., *Bush Forever site* 299, accessed on 11 April 2008: <a href="http://www.wapc.wa.gov.au/Publications/251-299.pdf?id=1117">http://www.wapc.wa.gov.au/Publications/251-299.pdf?id=1117</a>.

Western Australian Planning Commission (WAPC), 2005, Western Australia Tomorrow. Population Projections for Planning Regions 2004 to 2031 and Local Government Areas 2004 to 2021, accessed on 2 April 2014: <a href="http://www.planning.wa.gov.au/dop\_pub\_pdf/wa\_tomorrow.pdf">http://www.planning.wa.gov.au/dop\_pub\_pdf/wa\_tomorrow.pdf</a>.

Whitely, J.D., 2004, Autocatalyst-derived platinum group elements in the roadside environment: Occurrence, mobility and fate, PhD Thesis, Murdoch University, Perth, Western Australia.

### **Draft Yellagonga Integrated Catchment Management Plan 2015-2019 Community Consultation Summary**

This summary table focuses on key comments from the Draft Yellagonga Integrated Catchment Management (YICM) Plan 2015-2019 community consultation feedback received by the City of Joondalup in December 2014 that required a response or amendment. All public comments have been noted and further analysis detail can be viewed in the Draft YICM Plan 2015-2019 Analysis – Community Feedback (Attachment 3).

Feedback Form Question/ Section	ID	Comment	City Response
What changes or improvements would you recommend for the Draft Yellagonga Integrated Catchment Management Plan 2015-2019?	GT	"To maximise the bird watching infrastructure such as introduction of bird hides & signage as at Herdsman, Lake Monger, Claremont & Bibra lakes. This would undoubtedly be beneficial for promotion of ecotourism & enhancement of educational programs."	An investigation to determine the viability of a bird hide and associated signage installation will be discussed with the Yellagonga Catchment Working Group.
What changes or improvements would you recommend for the Draft Yellagonga Integrated Catchment Management Plan 2015-2019?	JF	"I understand that the City of Joondalup spends vast amounts of funding on the reduction of Mosquitos in the Joondalup water body. I further understand that the extreme hazards in regards to the spread of diseases from these Mosquitos."  "I suggest in regards to climate change in years to come the recourse of Lake Joondalup may not be there for future generations if actions are not taken to move in other directions other then monitoring programs."	Midge swarms arising from the Yellagonga wetlands can be a nuisance to nearby residents when in high numbers but are not a public health risk and do not spread disease. Mosquito activity is monitored by the City around the Yellagonga wetlands due to the public health risks associated with these disease carriers. When high level breeding is seen and located, localised treatment can occur.  Ongoing monitoring of water quality and water levels guide management actions. The YICM Plan 2015-2019 projects of Water Conservation, Vegetated Bund and Water Quality Monitoring and Improvement Program all include actions to

Feedback Form Question/ Section	ID	Comment	City Response
			address water levels or water quality.
Do you have any further comments about the Draft Yellagonga Integrated Catchment Management Plan 2015-2019?	JF	"I suggest that the management plan should encompass a study in regards to a future dredging operation on Lake Joondalup."  "I suggest a small portion to stimulate existing fish life and in turn reducing the current mosquito issue somewhat"  "I further understand due to lack of understanding in regards to dredging. There will be at first unease about the thought of such an operation."  "I would like to see an approach to state and federal bodies to fund a study of this nature in a small area."	Dredging may have an adverse impact on the wetland ecosystem. This comment will be referred to the Department of Parks and Wildlife.
What changes or improvements would you recommend for the Draft Yellagonga Integrated Catchment Management Plan 2015-2019?	WM	"Typha control which would help with fire management."	Typha control is addressed within Conservation Maintenance Schedules of the Cities of Joondalup and Wanneroo and the Department of Parks and Wildlife. This comment will be discussed with the two Cities and Department of Parks and Wildlife through the Yellagonga Catchment Working Group. Detail regarding weed management of <i>Typha orientalis</i> , kikuyu, buffalo and couch grasses has been added to the scope of the Local Biodiversity Project and the Water Quality Monitoring and Improvement Project.

Feedback Form Question/ Section	ID	Comment	City Response
What changes or improvements would you recommend for the Draft Yellagonga Integrated Catchment Management Plan 2015-2019?	DoW	"We would like to learn more about the following projects and look for opportunities to partner where appropriate.  • The joint Water Quality Monitoring Program (the Department of Water currently monitors water quality at lakes Goollelal and Joondalup as part of our groundwater management commitments for the Gnangara Mound set by the Minister for the Environment.)  • The joint Strategic Partnerships  • The City of Joondalup and City of Wanneroo Yellagonga Ecotourism and Community Awareness project (the Department of Water is interested in promoting awareness around the links between water use and wetlands like Lakes Goollelal and Joondalup.)  • The City of Joondalup Climate Change Strategy 2014-2019 (the Department of Water has developed a climate tool for the selection of future climate projections for Western Australia. The Department will use the tool in water resource assessment to inform modelling and provide advice on various aspects of water planning. The tool could potentially help inform the plan's climate change strategy.)"	Liaison has been initiated with the Department of Water through the Yellagonga Catchment Working Group. Opportunities to partner with the Department of Water on the suggested projects and the Water Conservation Project will be pursued through this Working Group.  The Department of Water conduct annual water quality monitoring at Yellagonga Regional Park. The City of Joondalup and the Department of Water share information regarding water quality monitoring and will investigate opportunities to integrate the two water quality monitoring programs.  The Department of Water climate tool is not currently publically available. The City of Joondalup will liaise with the Department of Water in regards to projected climate change models for Yellagonga Regional Park.

Feedback Form Question/ Section	ID	Comment	City Response
What changes or improvements would you recommend for the Draft Yellagonga Integrated Catchment Management Plan 2015-2019?	DPa W	"Fertiliser use in market gardens to the east of the Park should be considered for targeted education in the City of Wanneroo Project 'Yellagonga Ecotourism and Community Awareness Program'. These market gardens may be an avenue for nutrient enriched groundwater to enter the Yellagonga wetlands."	This comment has been forwarded to the City of Wanneroo.
2013-2019!	DPa W	"In Section 1.1.3 it should be clear that the Department of Parks and Wildlife manages both land vested in the Conservation Commission of Western Australia as well as land owned by the Western Australian Planning Commission under a management agreement."	Section 1.1.3 has been amended to refer to the Department of Parks and Wildlife being responsible for managing land vested in the Conservation Commission of WA as well as land owned by the WA Planning Commission under a management agreement.
		"In Section 2.6.7 reference should be made to the Department of Parks and Wildlife having responsibility for fuel loads / fire management in the areas it manages."	Section 2.6.7 has been amended to include the Department of Parks and Wildlife being responsible for fuel loads and fire management in the areas that it manages.
		"In Executive Summary and section 1.1, there are eleven Regional Parks in the Perth metro area."	The Executive Summary and Section 1.1 have been amended to refer to eleven regional parks within the Perth Metropolitan area.
Do you have any further comments about the Draft Yellagonga Integrated	DPa W	"Unfortunately State Government funding is steadily being reduced to most Government Departments and funding has not been allocated for most of the projects listed with the Department of Parks and Wildlife as a project partner, except	The Draft YICM Plan 2015-2019 identifies the Department of Parks and Wildlife as a project partner and generally refers to liaison with them. The Yellagonga Catchment Working Group is an opportunity to progress required collaborative projects of the three agencies. Future budget

Feedback Form Question/ Section	ID	Comment	City Response
Catchment Management Plan 2015-2019?		for midge management / research. Funding will need to be secured if the Cities require a financial contribution from the Department of Parks and Wildlife."	planning occurs at these meetings to enable the Department of Parks and Wildlife as well as the two Cities to request budgets well in advance of proposed project implementation.
What changes or improvements would you recommend for the Draft Yellagonga Integrated Catchment Management Plan 2015-2019?	MH	"I agree that all areas of impaction on the catchment area have been considered in the draft plan but I would have liked to see more data collection of current native flora and fauna and proposed benchmarks with key performance indicators for preservation and possible re introductions of native flora and fauna health and diversity."  "I think the whole purpose of preventing further decline in the catchment area and rehabilitating where possible is to attract and retain native flora and fauna."	Fauna and flora surveys are identified within the scope of the Local Biodiversity Project. This suggested scope detail (e.g. key performance indicators for preservation) for this collaborative project will be discussed with the two Cities and the Department of Parks and Wildlife through the Yellagonga Catchment Working Group.
Do you have any further comments about the Draft Yellagonga Integrated Catchment Management Plan 2015-2019?	МН	"I agree strongly with the statement in the plan that further work is required to address key threats to the biological diversity of Yellagonga and I also agree with the statement to seek funding opportunities to undertake flora and fauna surveys."	Funding of flora and fauna surveys will be discussed with the two Cities and the Department of Parks and Wildlife through the Yellagonga Catchment Working Group.

Feedback Form Question/ Section	ID	Comment	City Response
What changes or improvements would you recommend for the Draft Yellagonga Integrated Catchment Management Plan 2015-2019?	RR	"Can we outrule new septic tanks and give existing ones a deadline for removal? Can the Cities decide not to encroach any further with buildings towards the lakes?"	Comments noted and to be investigated further with the City of Joondalup, City of Wanneroo and the Water Corporation. An addition has been made to the scope of the Water Quality Monitoring and Improvement Program to investigate septic tank decommissioning opportunities in Kingsley east of Lake Goollelal.
	RR	"Can we monitor bores in the catchment area and make sure that not more than approved water is abstracted?  Can we decide not to approve new bores in the catchment area?"	Monitoring and regulations associated with bore usage occur within both Cities and will be investigated further through the Water Conservation Project and with the Department of Water and Water Corporation.
	RR	"What will the impact of the initiative by the Department of Water be to pump desal water into the superficial aquifier? Should improve the groundwater level? Was this in any way already considered?""	This suggestion will be discussed with the Department of Water through the Yellagonga Catchment Working Group.
	RR	"Can we improve the signage not to feed animals? Seems lot of people cannot read smaller signs."	The City of Joondalup has improved the signage regarding not feeding animals and provided explanatory brochures and posters (What Happens if I Feed Wild Birds? / Let Wildlife Feed Itself) in its management areas, particularly Neil Hawkins Park. Improved signage in the other management areas of Yellagonga Regional Park has been noted for discussion with the Yellagonga Catchment Working Group.

Feedback Form Question/ Section	ID	Comment	City Response
Do you have any further comments about the Draft Yellagonga Integrated Catchment Management Plan 2015-2019?	RR	"On page 7 it says the original Australians and Europeans appreciate the Park. Well, there are people from many other nations to do the same. Can we be a bit more sensitive about this item?"	Section 1.1 refers to the Aboriginal and European cultural heritage rather than specifying the nations of those who appreciate the Park. The relevant sentence has been restructured to make this clearer.
General Comment	DB	"Pg16 The highest recharge rates occur over the Gnangara Mound, and range from 15-20 percent, reaching as high as 40 percent of rainfall as total net recharge, 11 which highlights the rapidity that any contaminants from landuse over the Gnangara Mound may leach to groundwater."  "This should be emphasised in education initiatives. How quickly does excess fertiliser watered into a lawn at Madeley reach the lake system via the groundwater?"	Comment noted. The City of Joondalup has been implementing a Yellagonga School Program and other community initiatives and raising awareness of the issue of excess fertiliser / nutrients entering the Yellagonga wetlands. The City of Joondalup encourages reduced fertiliser use through catchment model demonstrations, posters, signage, brochures, gardening workshops and drain stencilling programs.
	DB	Pg25 "with large areas cleared for recreational landscape along the eastern shores of Walluburnup and Beenyup Swamps and Lake Goollelal" "Why not revegetate some areas as that would reduce the rate of infiltration and also improve aesthetics and provide food and habitat for	Revegetation has occurred, however ongoing revegetation is being addressed through the Conservation Maintenance Schedules of the two Cities, the Department of Parks and Wildlife and Friends of Yellagonga Regional Park. Further revegetation suggestions will be discussed in regards to the Local Biodiversity Project with the Yellagonga Catchment Working Group.

Feedback Form Question/ Section	ID	Comment	City Response
		Carnabys etc ?"	
	DB	"Pg 41. Midge steering group It would be good to see a control bait method discovered that doesn't kill everything every year. Control the factors that cause the midge plagues and use baits infrequently that only target midges."	The Midge Steering Group is continually investigating midge control methods that avoid adverse effects on the wetland ecosystem however Temephos is currently the only chemical registered in Australia to target midge larvae. Midge treatment is only administered based on constantly high midge counts, results of adult and larval midge surveys combined with public complaints. Winter midge species generally do not require treatment.
			An application for a minor use permit for S-Methoprene (identified as a lower impact alternative treatment) at Lake Goollelal has been submitted by the Department of Parks and Wildlife to the relevant authority. It is anticipated that a trial using S-Methoprene will be undertaken at Lake Goollelal during the 2015/16 midge season, subject to receiving the approval for this.
			Research and management actions are also undertaken to reduce nutrient enrichment e.g. stormwater drainage retrofitting and community education.

Feedback Form Question/ Section	ID	Comment	City Response
	DB	"Pg 39 – refers to acid sulphate soils and water maintenance. The historical record shows that Lake Goollelal dried out in the 1970s and at other times without any reported catastrophic acidification. If it dried out again wouldn't there be an acid problem only if the lake surface was disturbed such that the sulphate soils were exposed. At what depth are the sulphate soils?"	
General Comment	MQ	"query whether the boundaries should be moved further east to cover the considerable growth of industrial activity in the suburb of Darch?" (reference to Figure 5 Indicative Surface Water Catchment Boundary)	The Indicative Surface Water Catchment Boundary is based on the physical catchment characteristics such as surface water runoff and topography. However, concerns regarding the industrial activity in the suburb of Darch in the context of land use impact on water quality and land use boundary will be discussed further with the City of Wanneroo (e.g. initiatives linked to the Wangara Industrial Area community education approach).

Feedback Form Question/ Section	ID	Comment	City Response
	MQ	"the State Government's (Department of Parks and Wildlife) role should be more specifically circumscribed within the plan"	The Draft YICM Plan 2015-2019 is a joint project of the Cities of Joondalup and Wanneroo. The Department of Parks and Wildlife manage Yellagonga Regional Park in accordance with the Yellagonga Regional Park Management Plan. The Yellagonga Catchment Working Group has been established to ensure the three management agencies progress management actions collaboratively. All comments specific to the Department of Parks and Wildlife will be raised through the Yellagonga Catchment Working Group.
	MQ	"In the context of midge controlwhere the algae bloom in which the larvae breed was removedthis is physically time consuming as people in rowboats on the lake do this removal". "I would be happy to work with the Department of Corrective Services to secure Repay WA workers to undertake this role."	An investigation into the viability of this type of physical removal of algae and potential Repay WA support will be discussed with the Yellagonga Catchment Working Group in conjunction with the Midge Steering Group. An investigation into the viability of algal bloom removal has been added to the scope of the Water Quality Monitoring and Improvement Program.
	MQ	I understand that S-methoprene, a larval growth inhibitor that is currently registered in Australia for use to target mosquitoes, is contemplated to be used at from Lake Goollelal in 2015." "Studies undertaken elsewhere indicate that S-methoprene is likely to have less environmental impact than the spray currently used.	An application for a minor use permit for S-Methoprene (identified as a lower impact alternative treatment) at Lake Goollelal has been submitted by the Department of Parks and Wildlife to the relevant authority. It is anticipated that a trial using S-Methoprene will be undertaken at Lake Goollelal during the 2015/16 midge season, subject to receiving the approval for this.

Feedback Form Question/ Section	ID	Comment	City Response
	MQ	"I note and welcome the notion of "rehabilitation" is central to the vision statement in the plan but query how is meeting that objective be sheeted home to the Department of Parks and Wildlife and other State Government agencies?"	The Department of Parks and Wildlife is involved in active rehabilitation through their Conservation Maintenance Schedule (including revegetation, weed/ pest control and maintenance) which is separate from the Draft YICM Plan 2015-2019. However, the Department of Parks and Wildlife conservation maintenance is reported through the Yellagonga Regional Park Community Advisory Committee.
	FY	"The main polluters should be targeted by industry type e.g. paint shops, car repairs, printers, chicken processors, chicken hatcheries, nurseries and market gardens. This list needs to be prioritised and some direct effort be made by the Cities as the bodies responsible. Benchmarks could be set and reported against"	This suggestion will be addressed further by the Yellagonga Catchment Working Group particularly within the context of the Ecotourism and Community Awareness Programs and water related projects of the YICM Plan 2015-2019.
General Comment	FY	"Tenure and Management Arrangements. The City of Joondalup manages a relatively small area of land – Neil Hawkins Park on the Western side while the City of Wanneroo has a large extensive area on the Eastern side with several ovals, recreational centre, and cleared, lawned and mowed areas. It's important that the values of Yellagonga as a natural area be enhanced by the City of Wanneroo as custodian of a large area of open land on the East which is the natural nesting area for turtles and bee eater birds."	Comment noted and will be discussed with the City of Wanneroo. Ongoing revegetation is being addressed through Conservation Maintenance Schedules of the two Cities and the Department of Parks and Wildlife and Friends of Yellagonga. Further revegetation suggestions are to be discussed in regards to the Local Biodiversity Project with the Yellagonga Catchment Working Group.

Feedback Form Question/ Section	ID	Comment	City Response
	FY	"Shopping Centres and drive in food outlets should be sited well away from wetlands. Plenty of bins need to be provided so the extra rubbish doesn't end up in the Lakes."	Comment noted and will be discussed with the City of Wanneroo.
	FY	"Effects from previous land uses such as poultry farms and market gardens will over time work their way through the system. It is important that new sources not be allowed to take their place such as washing cars in the street and irrigated parks that are rarely used."	Comment noted and will be discussed with the City of Wanneroo. The Green Frog Drain Stencilling Program has been implemented in areas adjacent to the Yellagonga wetlands to educate people about pollutants entering roadside drains and the wetlands from activities such as washing cars in the street.
	FY	"The Wangara Industrial Area should be a particular focus of the City of Wanneroo. It's important that the City maintain a presence and check that all industries have a high standard of pollution control. Some industries have more pollution potential than others and need special attention. It is much easier to prevent the pollution in the first place than deal with it once it has entered the ground water and thence to the wetlands."	The City of Wanneroo Ecotourism and Community Awareness Program includes the implementation of the Wangara Industrial Area Education and Awareness Program.
	FY	"While monitoring and research of the wetland is important to understand the results of previous pollution practices it is of greater importance to monitor present pollution practices and put	This comment will be investigated further under the current scope of the Water Quality Monitoring and Improvement Program.

Feedback Form Question/ Section	ID	Comment	City Response
		approximate amounts of heavy metals, organic compounds, phosphates and nitrates to the various sources and practices that are happening now. This could be a focus of Edith Cowan University research.	
	FY	Subdivisions using septic tanks and leach drains have been banned however older subdivisions such as that occurring east of Lake Goollelal are directly adding to the pollution problem."	An addition has been made to the scope of the Water Quality Monitoring and Improvement Program to include investigation of septic tank decommissioning opportunities in Kingsley east of Lake Goollelal.
	FY	"Weeds remain a key threat in the Park", particularly Typha orientalis which chokes out native reeds and reduces biodiversity. Comments by birdwatchers were that birds are more plentiful and varied in Baumea articulata ecosystems than Typha"  "Weeds such as Kikuyu, buffalo grass and couch grass are present in the wetland understorey in large amounts at present because they have never been controlled or eliminated using a once or twice spray treatment. Just as they were actively introduced by farmers for their livestock they can be actively removed and replaced with the original biodiversity. Fire and a spray program is the most efficient way to do it as demonstrated by what happened to the wetland area South of Neil Hawkins Park – completely	Ongoing weed control is being addressed through the Conservation Maintenance Schedules of the two Cities, the Department of Parks and Wildlife and Friends of Yellagonga Regional Park. Weed management of <i>Typha orientalis</i> , Kikuyu, Buffalo and Couch grasses has been added to the scope of the Local Biodiversity Project and the Water Quality Monitoring and Improvement Project.

Feedback Form Question/ Section	ID	Comment	City Response
		cleared of exotic grasses and native plants have regrown in abundance. While a big effort with targeted spraying was needed for the first two years now very little spot spraying is required due to the bank of weed seeds being used up. It is important that regular maintenance occur or the weeds will gradually return."	
		"The dryland areas could be improved using spot spraying of weeds using grass specific sprays and waiting for natural germination of natives. A trial of smoke water spraying and seeds collected from the area could be tried."	
	FY	"Rakali were known to be plentiful in Lake Goollelal but haven't been seen since the lake level dropped last summer so this should be investigated."	This comment has been noted for scoping of fauna surveys. An addition has been made to the scope of the Local Biodiversity Project to include surveying for Rakali in the fauna survey.
	FY	"An education program at pet shops and schools should be considered to tell children and parents about the damage that can be done by releasing unwanted fish into local waterways."	Comment noted.
	FY	"Climate Change. The lakes are affected greatly by a drying climate although a change in the	Monitoring and regulations associated with bore usage occur within both Cities and will also be investigated further

Feedback Form Question/ Section	ID	Comment	City Response
		rainfall pattern should show more summer rain when the lake needs water the most. The most critical factor will be aquifer draw down. There is no control over aquifer use in the catchment area by residents. As the market gardens have closed more water is available and the environmental needs of the wetland should take priority before licences are issued to domestic users as they have access to tap water."	through the Water Conservation Project in conjunction with the Department of Water and Water Corporation.
	FY	"Acid Sulphate Soils. Another reason to have control over drawdown of the aquifer. Are there limits of the water use of Kingsway Cricket grounds and parks and Joondalup Golf Club? These uses are highest at the most critical times of the year and suited more to the wet climate of England than the hot dry summers of Western Australia. Rather than irrigate the whole fairway only the putting greens should be irrigated."	Concerns regarding areas of high water consumption have been noted for discussion with the Department of Water and Water Corporation through the Yellagonga Catchment Working Group.
	FY	"A policy of pattern burning within the Park is the best solution to minimise the effects of wildfires. Fires can be used to clear bush of weeds by having a two year program of grass specific spraying which allows native bush to regenerate and crowd out weeds. A program based on Aboriginal practices should be followed but weed suppression must be a part of it."	Comment noted.

Feedback Form Question/ Section	ID	Comment	City Response
	FY	"FY would like to see the specifications of the tender changed to removal of all foxes shown to be present in the Park over a twelve month period. This would focus the efforts and give a better result. Poor fox trapping produces trap shy	Comment noted and will be referred to the relevant staff of both Cities and the Department of Parks and Wildlife coordinating the fox and pest animal control tender and management.
		animals that are very hard to catch so it's important to catch the fox on the first try."  "The European honey bee should be controlled using poison on workers who take it back to the hive and kill the queen. The method should not be filling up nests with expanding compound as this destroys potential bird nesting sites."	
	FY	"Unleashed dogs are an insult to all those people who do walk their dog using a leash. Department of Parks and Wildlife is the enforcement agency. One or two published examples are all it would take to solve the problem."	Dogs are not allowed in Neil Hawkins Park and are encouraged to be on leads in Picnic Cove. The City of Joondalup has distributed flyers to suburbs adjacent to Yellagonga Regional Park encouraging people to keep dogs on leads and cats confined to their home boundaries.
	FY	"A new project called " Revegetation of Typhus Areas should be considered as a high priority. A similar project has been completed just north of Whitford's Avenue as a Water Corp offset for putting a sewerage main through the park. FY	This specific Typha replacement revegetation project has been included in both the Water Quality Monitoring and Improvement Project and the Local Biodiversity Project.  The Vegetated Bund Project now includes further emphasis

Feedback Form Question/ Section	ID	Comment	City Response
		believe this type of project should replace the constructed vegetated bund project. The preferred area would be south of Ocean Reef Road to intercept pollution from Wallaburnup Swamp."	on investigating the feasibility of the vegetated bund at the recommended site prior to any potential construction.
		"FY support the idea of revegetation of typhus areas as having a higher priority than creation of a vegetated bund. The reason for this position is	
		A Revegetated bund would take resources from the prime consideration which is conservation and rehabilitation and protection of Yellagonga Regional park.	
		A Bund would change the aesthetic appearance of the lake to its detriment.	
		Revegetation of Typha areas doesn't require new land be created. The Melaleuca forest created would shade the water preventing midge breeding and take up phosphorus and nitrates during the life of the tree.	
		FOY believe a revegetation project would be more acceptable to DPAW than a bund."	
	FY	"While parklands are fenced as they offer areas for driving cars and bikes, bushland adjoining roads often isn't and these areas are worth more	Comment noted.

Feedback Form Question/ Section	ID	Comment	City Response
		to protect than parklands. The better the quality of the fence the better the protection. At present YRP has two types of fence – the five strand wire and post fence and at Mooro Road there is the 2 meter cyclone wire fence to keep kangaroos and rabbits out of two revegetation sites. The ideal fence would be one that could also keep out foxes and cats then great progress could be made."	
	FY	"A new project to clean water in Lake Goollelal using water plants in Zuvela Dam should be trialled."  "FY recommend the Floating Reed Project as a suitable research program to test its suitability to remove phosphates and nitrates from lake Goollelal which would obviate the use of any insecticide, S- Methaprene or phos-lock. If the midge can be reduced on a long term basis it would eliminate the need to monitor populations over summer. It would allow predator species to build up and naturally control any population breakouts."	A small floating reed bed trial has commenced and is managed by Friends of Yellagonga Regional Park and the Department of Parks and Wildlife. The City of Joondalup will seek information on the outcomes of the trial for consideration in future collaborative projects.
	FY	"Acid Sulphate Soils Management should consist of mapping the area and depth of the ASS and do a risk management assessment of the problem. If the risk is low then a contingence plan for using known bores to top up the lake in a drying event	This will be investigated through the Acid Sulphate Soils Management Project.

Feedback Form Question/ Section	ID	Comment	City Response
		can be put in place."	
	FY	"FY support the idea of annual reviews to refocus and revitalize the projects to get the best results. The review should be accessible to the Yellagonga Consultative Committee to make submissions."	Comment noted.
	FY	"FY supports the Biodiversity Plan. This could be leveraged by working in conjunction with FY and local business firms who wish to support the aims. E.G. FY is working with Greening Australia and the Shell company to work in the Park in 2015."	The suggestion for collaborations will be addressed through the Local Biodiversity Project, Strategic Partnerships and the Yellagonga Catchment Working Group.
	FY	"FY believe sufficient buffer area above the high water mark of wetlands for the animals to complete their life cycle is necessary for a viable wetland. Turtles require a five hundred meter zone to safely lay their eggs and complete their life cycles without having to cross roads or leave native bush. We don't live in a perfect world so some compromise is necessary however the present situation of grassed foreshores and adjoining roads shouldn't occur in new	Comment noted.

Feedback Form Question/ Section	ID	Comment	City Response		
		subdivisions."			
	FY	"Each City should consider running an annual "Native Garden Competition" to encourage water wise planning and local plantings."	The City of Joondalup previously undertook a similar native verge initiative which received limited community interest. Specific to Yellagonga Regional Park, the City has provided local gardening workshops encouraging water-wise / fertiliser-wise and native flora plantings along with providing free native verge makeovers. The City also promotes this through library displays, brochures and signage along Yellagonga Regional Park.		

# ANALYSIS OF DRAFT YELLAGONGA INTEGRATED CATCHMENT MANAGEMENT PLAN 2015–2019 COMMUNITY FEEDBACK

The following provides an analysis of the qualitative data gathered from the Draft Yellagonga Integrated Catchment Management Plan 2015–2019 community feedback conducted with residents, ratepayers and key stakeholders between 20 November 2014 and 16 December 2014.

### **BACKGROUND**

The City consulted the general community within the City of Joondalup along with the following stakeholders:

- Representative(s) from Friends of Yellagonga Regional Park;
- Representative(s) from the Department of Parks and Wildlife, Yellagonga Regional Park Community Advisory Committee and Department of Water; Edith Cowan University Centre for Ecosystem Management; Bamford Consulting Ecologists; Woodvale Waters Landowners Association and Kingsley and Greenwood Residents Association; and
- Local Parliamentarians.
- Representative(s) from City of Joondalup's Community Engagement Network.

The consultation was advertised to the general public via the Joondalup Voice column and the City's website which outlined the details of the consultation and the draft document. All twenty stakeholder representatives also received personalised letters directing them to the City's website. Members of the public and stakeholders wishing to comment were encouraged to complete a survey form online via the City's website.

#### RESPONSE RATES

### (N.b. unless otherwise stated, "%" refers to the proportion of total survey respondents.)

The City collected a combined total of seven completed community feedback forms and three qualitative written responses (which did not indicate demographic details as shown in Table 1. Of the eight responses outlined in Table 1, 37.5% were 75–84 years of age and 37.5% were 35–44 years of age.

Table 1: Responses by age<sup>1</sup>

Age groups	Respo	Responses		
Age groups	N	%		
Under 18 years of age	1	12.5%		
18–24 years of age	0	0.0%		
25–34 years of age	0	0.0%		
35–44 years of age	3	37.5%		
45–54 years of age	1	12.5%		
55–64 years of age	0	0.0%		
65–74 years of age	0	0.0%		
75–84 years of age	3	37.5%		
85+ years of age	0	0.0%		
Total (valid) responses	8	100.0%		

The comments from the written responses not completed on the Community Feedback forms were also incorporated into the survey results.

<sup>&</sup>lt;sup>1</sup>Does not include qualitative responses

### QUESTION 1 —

# "WHAT DO YOU LIKE ABOUT THE DRAFT YELLAGONGA INTEGRATED CATCHMENT MANAGEMENT PLAN 2015-2019?"

Respondents were asked to specify what they liked about the Draft Yellagonga Integrated Catchment Management Plan 2015–2019. A total of 10 respondents provided 20 comments. The results have been summarised in Table 2.

Table 2: Summary of the aspects which respondents liked about the Draft Yellagonga Integrated Catchment Management Plan 2015–2019<sup>2</sup>

Comments of Support	Respo	onses
Confinents of Support	N	%
Support the overall plan (in general)	7	35.00%
Believe the Plan is comprehensive and concise and has an integrated approach	4	20.00%
Believe that the Plan has a good understanding of the issues and major threats to Yellagonga Regional Park	3	15.00%
Support the method of data collection and the thorough research conducted	3	15.00%
Support the focus on partnerships, multi-agency collaboration and key roles outlined in the Plan	3	15.00%
Total comments received	20	100.0%

\_

 $<sup>^{\</sup>rm 2}$  N.b. some respondents provided more than one comment.

### **QUESTION 2 —**

### "WHAT CHANGES OR IMPROVEMENTS WOULD YOU RECOMMEND FOR THE PLAN?"

Respondents were asked to specify any recommended changes or improvements to the Draft Yellagonga Integrated Catchment Management Plan 2015–2019. A total of 10 respondents provided 21 comments. The results have been summarised in Table 3.

Table 3: Summary of suggested changes or improvements to the Draft Yellagonga Integrated Catchment Management Plan 2015–2019<sup>3</sup>

Comments of suggested changes or improvements	Respon	ses
	N	%
Would like to see more responsibility distributed to State Government agencies (e.g. DPaW)	3	14.29%
Would like clarification upon the roles and responsibilities of State Government agencies	2	9.52%
Would like to see State or Federal Government support action for funding	2	9.52%
Concern for climate change (in general)	1	4.76%
Concern for the amount of mosquitoes from Lake Joondalup	1	4.76%
Would like fertiliser use in market gardens to be considered for targeted education as part of a targeted education program in the City of Wanneroo	1	4.76%
Would like proposed benchmarks with key performance indicators relating to preservation	1	4.76%
Would like recharge rates over Gnangara Mound be emphasised more in the education initiatives	1	4.76%
Would like the bores in the catchment area to be removed, and not to approve any new bores	1	4.76%
Would like the Plan to maximise bird watching infrastructure around the lake (similar to Herdsman, Lake Monger)	1	4.76%
Would like to attract and retain native flora and fauna	1	4.76%
Would like to change the format of the Plan	1	4.76%
Would like to see improvement to educational signage for feeding the animals	1	4.76%
Would like to see more data collection on flora and fauna	1	4.76%
Would like to see more detail on the midge management	1	4.76%
Would like to see revegetation to some areas to reduce infiltration	1	4.76%
Would like to see typha control to help with fire management	1	4.76%
Total comments received	21	100.0%

 $<sup>^{\</sup>rm 3}$  N.b. some respondents provided more than one comment.

#### QUESTION 3 —

# "DO YOU HAVE ANY FURTHER COMMENTS ABOUT THE DRAFT YELLAGONGA INTEGRATED CATCHMENT MANAGEMENT PLAN 2015-2019?"

Respondents were asked if they had any further comments on the Draft Yellagonga Integrated Catchment Management Plan. A total of 7 respondents provided 27 comments, however it should be noted that one of the qualitative responses provided 20 of the comments listed below. The results have been summarised in Table 4 below.

Table 4: Summary of further comments on the Draft Yellagonga Integrated Catchment Management Plan 2015–2019<sup>4</sup>

Commonto	Respo	onses
Comments	N	%
Concern for the reduction of State Government funding	2	7.4%
Would like a study conducted on the future of the dredging operation	2	7.4%
Would like to commend City of Joondalup and Wanneroo for ongoing commitment to developing the Plan	2	7.4%
Would like to stimulate fish life to reduce mosquito issue	2	7.4%
Concern for Climate Change (in general)	1	3.7%
Concern for the Acid Sulphate Soils in the area	1	3.7%
Concern for the effect of washing cars in the street may have on the area	1	3.7%
Concern for the older subdivisions adding to the pollution problem	1	3.7%
Concern for the tenure and management arrangements	1	3.7%
Concern for the weeds within the Park	1	3.7%
Support the City of Joondalup's Biodiversity Plan	1	3.7%
Would like a particular focus on the Wangara Industrial Area	1	3.7%
Would like an education program to outline the damage done by releasing unwanted fish in the waterways	1	3.7%
Would like DPaW to enforce penalties for unleashed dogs	1	3.7%
Would like further investigation on why the number of Rakali (species of fauna) has declined	1	3.7%
Would like shopping centres and drive outlets to be sited away from the wetlands	1	3.7%

 $<sup>^{\</sup>rm 4}$  N.b. some respondents provided more than one comment.

4

Comments	Responses	
	N	%
Would like specifications in the tender to remove foxes in the area	1	3.7%
Would like the main pollutors to be targeted by industry type	1	3.7%
Would like the results of the previous pollution practices to be better understood	1	3.7%
Would like to see a buffer area for animals to complete their life cycle	1	3.7%
Would like to see water wise planning and local plantings	1	3.7%
Would like the wording surrounding Aboriginal and European cultural heritage to be reviewed	1	3.7%
Would solutions for minimising effects of wildfires to be identified	1	3.7%
Total (valid) responses	27	100.0%