

▲DISCLAIMER: Lot boundaries drawn on survey are based on landgate plan only. Survey does not include title search and as such may not show easements or other interests not shown on plan. Title should be checked to verify all lot details and for an easements or other interest e which and for any easements or other interests which may affect building on the property. ADISCLAIMER: PROPOSED Survey does not include verification of cadastral boundaries. All features and levels shown are based on orientation to existing pegs and fences SORRENTO only which may not be on correct cadastral alignment. Any designs based or dependent on the location of existing features should have those features' location verified in relation to the true boundary. DISPLAY Lot 4 (#17) Levanzo Way, SORRENTO © 28/01/16 DATE: JC/WZ DESIGNER: OFFICE REP: JOB No: 90191 PLANNING_V3 DISPLAY DISPLAY 5 of 6 • THE COPYRIGHT OF THESE DRAWINGS BELONGS TO WEB & BROWN-NEAVES FTY LTD. USE IN WHOLE OR PART IS NOT PERMITTED WITHOUT WRITTEN CONSENT.

▲DISCLAIMER: Survey shows visible features only and will not show locations of underground pipes or conduits for internal or mains services. Verification of the location of all internal and mains services should be confirmed prior to finalisation of any

BUILDING SITE INSPECTION REPORT SERVICE AND CONTOUR SKETCH

MSD REF 280-12/77

ГОЛЬНОСТИСНИКА И СОНКТАТИИ И СОНКТАТИИ И СОНКТАТИИ ОКТОЧЕВ ИЛИ ИСЦИВЕ ПРАВИ ИОТ И ИСЦИВЕ ОН ВИЦОВЯ ЗТАНОВАР БАНОВЕ, РЕАВЕ СНЕСК УОЛЯ АООРИАL АСОМ ОШВЕКТОКОВА ВЕ АРРЕОЛИХАТЕ. - DETAILS SUBJECT ТО STRUCTURAL BEQUIREMENTS, РЕОУДОН О FULL STE SUBVEY AND LOCAL COLUNCI. АРРЕОЛОСО. СОВСКИ ХЕТСНЕВ МАК УВЕСИНЕ МОСЛИСАТОЛА ТО СОLИКИ. ИТА НЕ БИЛЯСУ ГРЯССИКУ С ВИДИВИНИТА ОТ НЕ ВСА.

design work

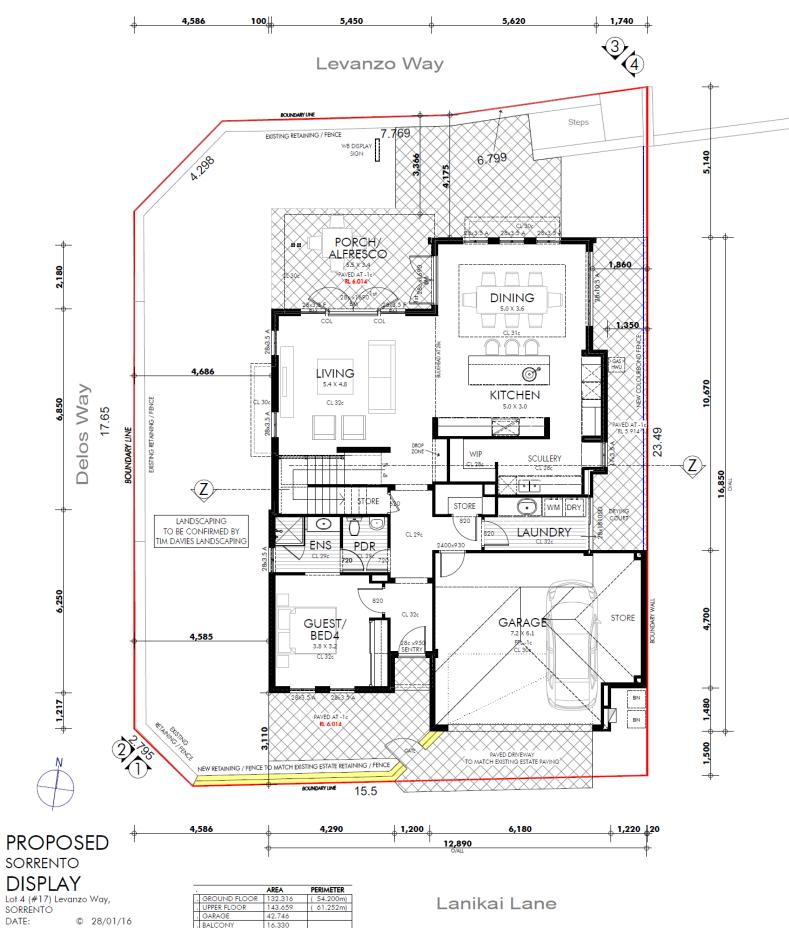
ADISCLAIMER:

Cottage & Engineering surveys accept no responsibility for any physical on site changes to the parcel or portion of the parcel of land shown on this survey including any adjoining neighbours levels and features that have occurred after the date on this survey. All Sewer details plotted from information supplied by Water Corporation.

SITE PLAN


Client We	bb&Brown Ne	aves	AREA
Date 24	Jul 15	House No. 17	
Lot No. 4	Area 393m	² Street Levanzo	o Way
Suburb S	orrento	Shire CITY OF	JOONDALUP
D.Plan	403857 C/T Vol.	Fol	

Road Descr.	Bitumen / Brick	Services: Gas F	Phone Comms. Yes		9 <u>75</u> 6		
Kerbing	Flush / Semi-Mount / Nil	Alinta Gas Map Indicates Gas In Are Check Your Lot call 13135	a	COII	DID	LIIUII	EERING
Condition	GOOD	Water Yes	SewerYes		SUR)	/EYS	
Footpath	Concrete	Electricity U/Gro	ound		Licensed \$	Surveyo	0
Condition	GOOD	Coastal Zone YE (Scaled from StreetSmart Dire					/estern Australia : (08) 9445 2998
Soil	Sand	Only - Confirm With Shire		Email : perth@c	ottage.com.au	Website: v	www.cottage.com.au
-	Coord	Fencing and					
Drainage	Good	other improvements AS	SHOWN	J/N:	DATE:	SCALE:	DRAWN:
Vegetation	Light Grass Cover	Special Features AS S	HOWN	376314	24 Jul 15	1:200	B. Mikaric

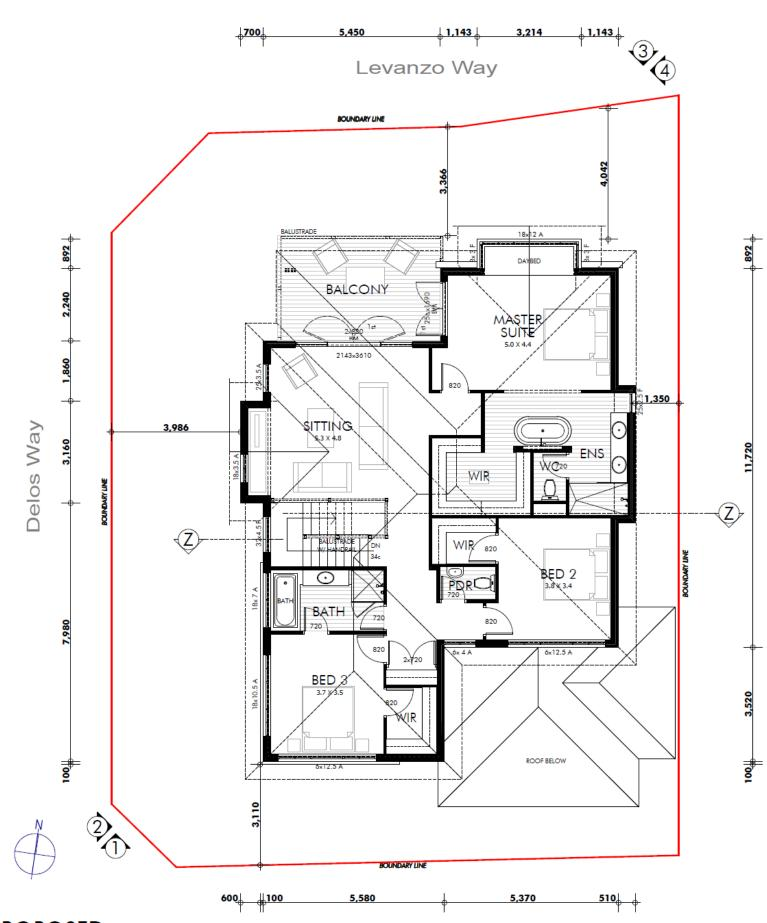


DATE: © 28/01/16 DESIGNER: JC/WZ REP: OFFICE JOB No: 90191 PLANNING_V3

DOB NO: 90191 PLANNING_V3 DISPLAY 1 of 6 b The coPrischt of THEE DRAWING BELONGS TO VEBB & BROWN-NEAVES PT/LTD. USE IN WHOLE OR BATT IS NOT PERUTED WITHOUT WITTEN CONSENT. CURTINGTE: SERTCHE AWAY INCLUDE TEMS INTO INCLUDED IN BULGERS TANGARD BANG, FLABA CECK TO ADDRAA. OF TAUS STANDARD BANG, FLABA CECK TO ADDRAA.



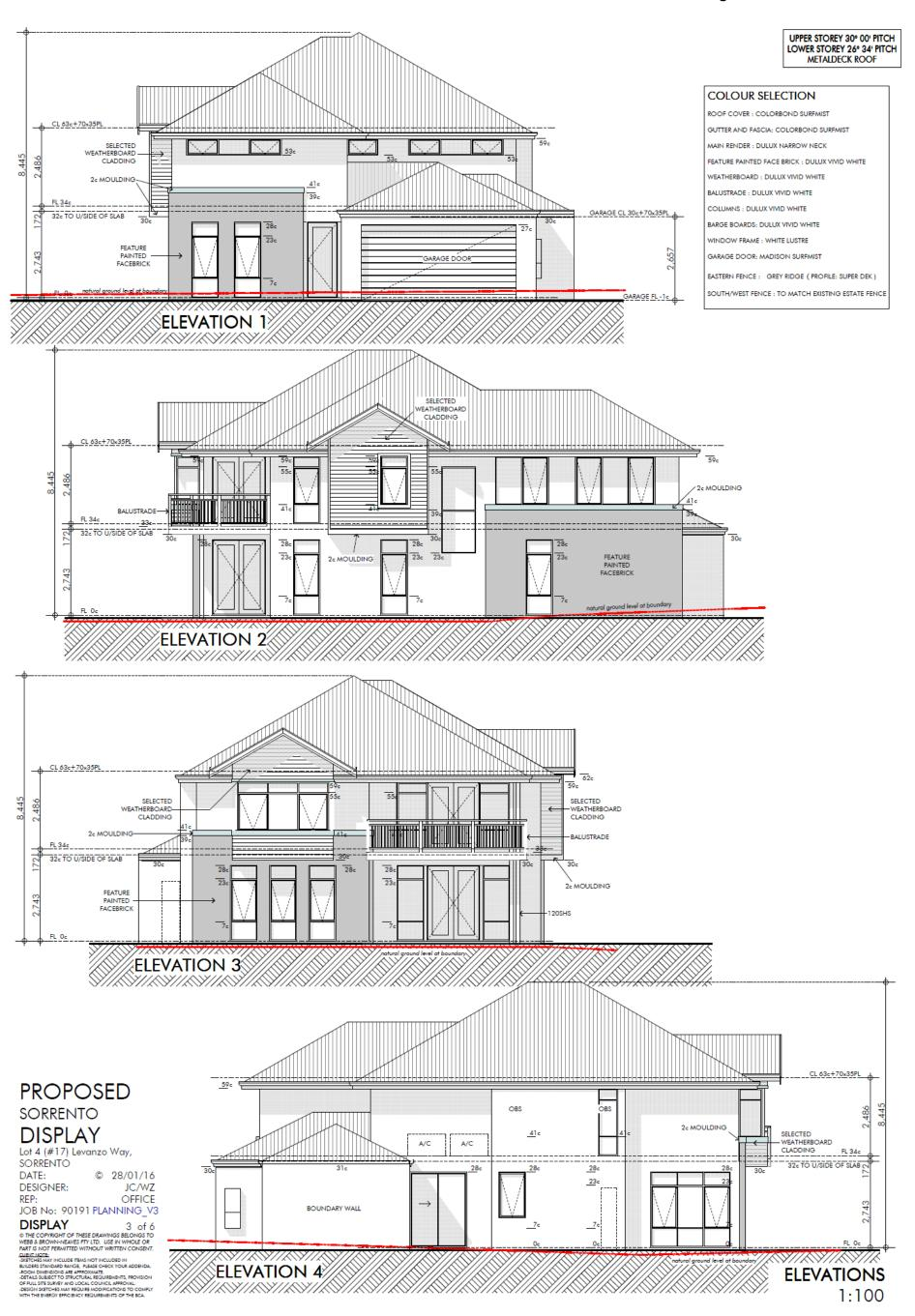
ground storey plan	1:100
--------------------	-------

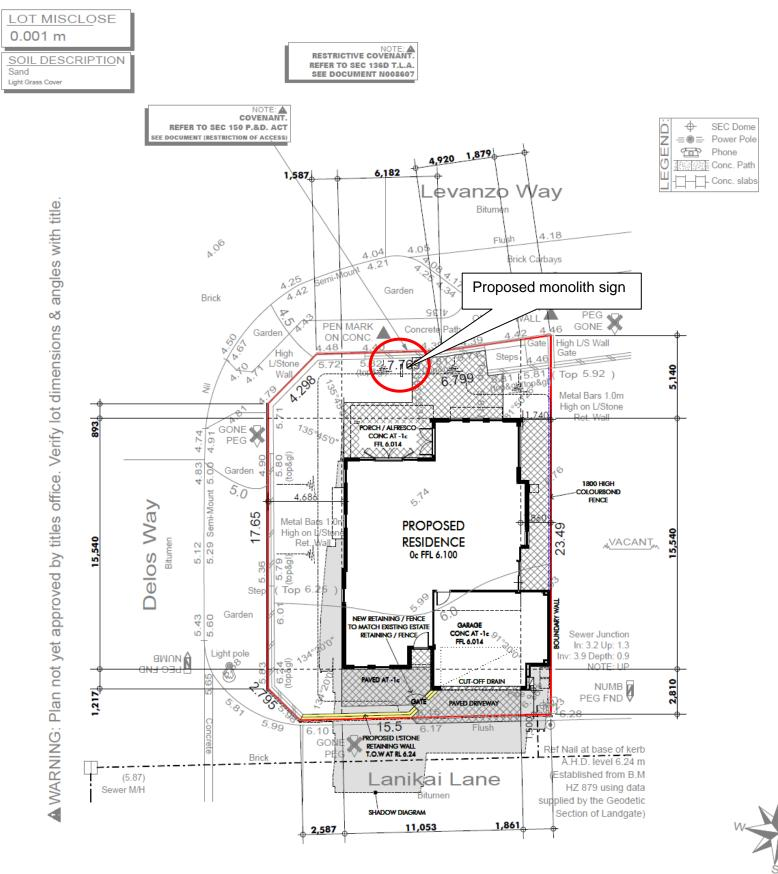


PROPOSED

SORRENTO	anikai Lane	
DISPLAY		
Lot 4 (#17) Levanzo Way, SORRENTO		
DATE: © 28/01/16		
DESIGNER: JC/WZ REP: OFFICE		
JOB No: 90191 PLANNING_V3		
DISPLAY 2 of 6 © THE COPYRIGHT OF THESE DRAWINGS BELONGS TO WEBB & BROWN-NEAVES FTY LTD. USE IN WHOLE OR PART IS NOT FERMITTED WITHOUT WRITTEN CONSENT. CUERT NOTE: SRETCHES MAY INCLUDE TEMS NOT INCLUDED IN		
BUILDERS STANDARD RANGE, FLEARE CHECK YOUR ADDENDA. ADORAL DURINGIOLA JAR AFRONTAMETE. -DETALS DUBLECT TIO STANCTURAL REQUIREMENTS, RADIOTON -DETALS DUBLECT TIO STANCTURAL REQUIREMENTS OF THE BOA. -DETALS DUBLECT FERSION CY REQUIREMENTS OF THE BOA.	UPPER STOREY PLAN 1:100)

Page 4 of 4







▲DISCLAIMER: Lot boundaries drawn on survey are based on landgate plan only. Survey does not include title search and as such may not show easements or other interests not shown on plan. Title should be checked to verify all lot details and for any easements or other interests which may affect building on the grouperty. may affect building on the property. DISCLAIMER:

ADISCLAIMER: Survey shows visible features only and will not show locations of underground pipes or conduits for internal or mains services. Verification of the location of all internal and mains services should be confirmed prior to finalisation of any design work

BUILDING SITE INSPECTION REPORT MSD REF SERVICE AND CONTOUR SKETCH 280-12/77 SSA AREA Client Webb&Brown Neaves Date 24 Jul 15 House No. 17 Area 393m² Street Levanzo Way Lot No. 4 Shire CITY OF JOONDALUP Suburb Sorrento D.Plan 403857 C/T Vol. Fol



Survey does not include verification of cadastral

design work ADISCLAIMER:

Cottage & Engineering surveys accept no responsibility for any physical on site changes to the parcel or portion of the parcel of land shown

SORRENTO DISPLAY Lot 4 (#17) Levanzo Way,

SORRENTÓ © 28/01/16 DATE: DESIGNER: JC/WZ OFFICE REP: JOB No: 90191 PLANNING_V3

DISPLAY 5 of 6

© THE COPYRIGHT OF THESE DRAWINGS BELONGS TO WEBB & BROWN-NEAVES PTY LTD. USE IN WHOLE OR PART IS NOT PERMITTED WITHOUT WRITTEN CONSENT

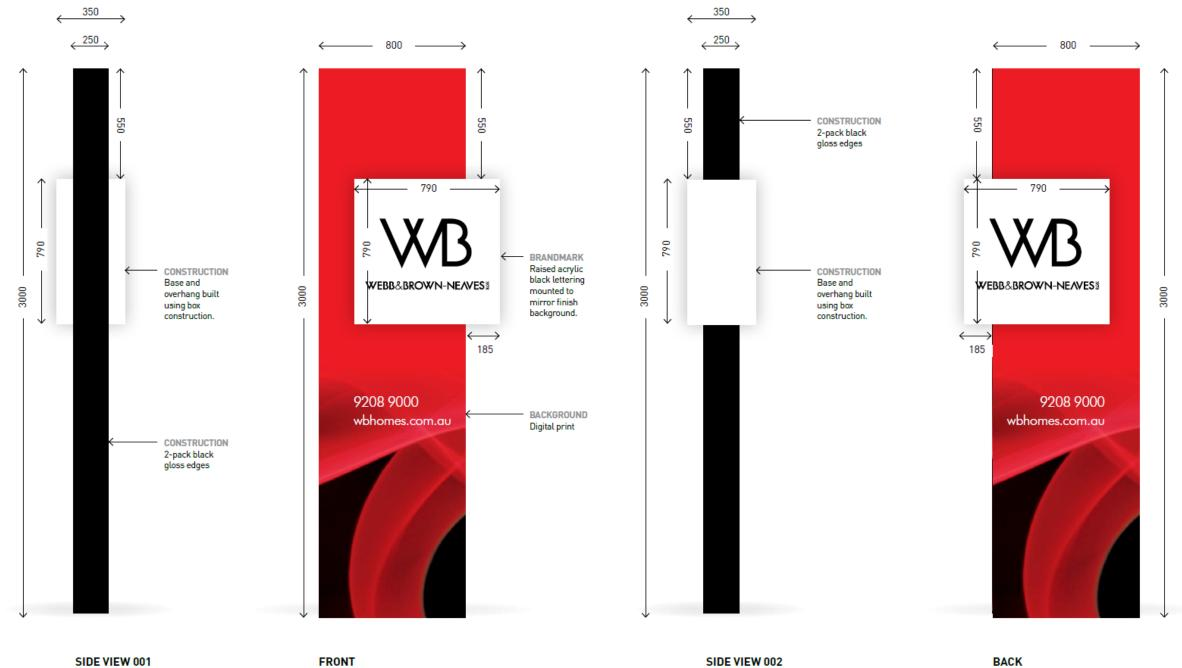
VEBB & BRUMMENDELLE PART IS NOT EREMITTED VUMMENTEN CURRALSS. CUERTNOTE: SIGTCHES MAY INCLUDE ITEMS NOT INCLUDED IN BUILDES STANDARD RANGE, PLEASE CHECK YOUR ADDENDA. HOCH DURSTOING A RE APPROXIMATE. -DEFAILS JUBICT TO STRUCTURAL REQUIREMENTS, PROVISION OF FULL ITE SUMEY AND LOCAL COUNCIL APPROX -DEGICIN SETICHES MAY REQUIRE MODIFICATIONS TO COMPLY WITH THE ENERGY EFFICIENCY REQUIREMENTS OF THE BCA.

daries. All features and levels show boundaries. All features and levels shown are based on orientation to existing pegs and fences only which may not be on correct cadastral alignment. Any designs based or dependent on the location of existing features should have those features' location verified in relation to the true boundary.

on this survey including any adjoining neighbours levels and features that have occurred after the date on this survey. All Sewer details plotted from information supplied by Water Corporation.

SITE PLAN

Road Descr.	Bitumen / Brick	Services: Gas Phone Comms. Yes	
Kerbing	Flush / Semi-Mount / Nil	Alinta Gas Map Indicates Gas In Area Check Your Lot call 131358	COITHOT & THOMATRING
Condition	GOOD	Water Yes SewerYes	SURVEYS
Footpath	Concrete	Electricity U/Ground	Licensed Surveyors©
Condition	GOOD	Coastal Zone YES (Scaled from StreetSmart Directory	87-89 Guthrie Street, Osborne Park, Western Australia Telephone: (08) 9446 7361 Facsimile: (08) 9445 2998
Soil	Sand	Only - Confirm With Shire)	Email : perth@cottage.com.au Website: www.cottage.com.au
Drainage	Good	Fencing and other improvements AS SHOWN	J/N [·] DATE [·] SCALE [·] DRAWN [·]
Vegetation	Light Grass Cover	Special Features AS SHOWN	376314 24 Jul 15 1:200 B. Mikaric





BACK

ATTACHMENT 3 Page 2 of 4





3042WBN-Bollard-001-3000x800-HRES.pdf





3042WBN-Bollard-003-3000x800-HRES.pdf



3042WBN-Bollard-002-790x790.pdf

ATTACHMENT 3 Page 3 of 4







ATTACHMENT 3 Page 4 of 4