PRIVATE COMMUNITY PURPOSES ZONE

BELDON

NAME	ADDRESS	LAND USE	COMMENT	PROPOSED
Jehovah's Witnesses	47 Coyle Road	Place of worship	Was zoned Residential under	Change the land use
Congregation	BELDON		DPS2, however residential	permissibility of Grouped
			development does not accord	Dwelling and Multiple Dwelling
			with existing land use.	from 'D' to 'X'
Uniting Church	9 Pacific Way	Place of worship	Was zoned Residential under	Change the land use
_	BELDON WA 6027	Child care premises	DPS2, however residential	permissibility of Grouped
			development does not accord	Dwelling and Multiple Dwelling
			with existing land use.	from 'D' to 'X'

CONNOLLY

NAME	ADDRESS	LAND USE	COMMENT	PROPOSED
Connolly Community Centre	5 Glenelg Place CONNOLLY	Community purpose	Residential development does not accord with existing land use.	Change the land use permissibility of Grouped Dwelling and Multiple Dwelling from 'D' to 'X'
Joondalup Golf Course	39 Country Club Boulevard CONNOLLY	Club premises Recreation - private	Residential development does not accord with existing land use.	Change the land use permissibility of Grouped Dwelling and Multiple Dwelling from 'D' to 'X'
Joondalup Resort Hotel	45 Country Club Boulevard CONNOLLY	Hotel Recreation – private Reception centre Serviced apartment Tourist development	Future development to be determined.	Additional Use 'Multiple Dwelling' and 'Grouped Dwelling' subject to a Local Development Plan
Joondalup Country Club	37 Country Club Boulevard CONNOLLY	Recreation – private Club premises Tourist development	Future development to be determined.	Additional Use 'Multiple Dwelling' and 'Grouped Dwelling' subject to a Local Development Plan

CRAIGIE

NAME	ADDRESS	LAND USE	COMMENT	PROPOSED
Church Of Our Lady Of Mission	270 Camberwarra Drive CRAIGIE	Place of worship	Residential development does not accord with existing land use.	Change the land use permissibility of Grouped Dwelling and Multiple Dwelling from 'D' to 'X'
Whitford Catholic Primary School	256 Camberwarra Drive CRAIGIE	Educational establishment	Residential development does not accord with existing land use.	Change the land use permissibility of Grouped Dwelling and Multiple Dwelling from 'D' to 'X'
Vacant site	2 Barradine Way CRAIGIE	Grouped dwelling (proposed)	Site is vacant. DA approved for grouped dwelling development.	Rezone to 'Residential R40'.
Child care centre	248 Camberwarra Drive, CRAIGIE	Child care premises		Change the land use permissibility of Grouped Dwelling and Multiple Dwelling from 'D' to 'X'
Mercyville Hostel	254 Camberwarra Drive CRAIGIE	Residential aged care facility	Residential development does not accord with existing land use. Residential aged care facility is a non-residential land use.	Change the land use permissibility of Grouped Dwelling and Multiple Dwelling from 'D' to 'X'
Convent	252 Camerwarra Drive CRAIGIE	No information on HPRM	Residential development does not accord with existing land use.	Change the land use permissibility of Grouped Dwelling and Multiple Dwelling from 'D' to 'X'

CURRAMBINE

NAME	ADDRESS	LAND USE	COMMENT	PROPOSED
Currambine Community Centre	64 Delamere Ave CURRAMBINE	Community Purpose	Residential development does not accord with existing land use.	Change the land use permissibility of Grouped Dwelling and Multiple Dwelling from 'D' to 'X'
Salvatorian Fathers Community House	2 Caledonia Ave CURRAMBINE	Residential Building	Residential development does not accord with existing land use. Residential building is a non-residential land use.	Change the land use permissibility of Grouped Dwelling and Multiple Dwelling from 'D' to 'X'

	Francis Jordan Catholic	25 Peterborough Drive	Educational establishment	Residential development does	Change the land use
	School	CURRAMBINE		not accord with existing land	permissibility of Grouped
				use.	Dwelling and Multiple Dwelling
Ĺ					from 'D' to 'X'

DUNCRAIG

NAME	ADDRESS	LAND USE	COMMENT	PROPOSED
St Stephens School	100 Doveridge Drive DUNCRAIG	Educational establishment Caretakers dwelling	Residential development does not accord with existing land uses.	Change the land use permissibility of Grouped Dwelling and Multiple Dwelling from 'D' to 'X'
Concordia Lutheran Church	174 Glengarry Drive DUNCRAIG	Place of worship	Was zoned Residential under DPS2, however residential development does not accord with existing land use.	Change the land use permissibility of Grouped Dwelling and Multiple Dwelling from 'D' to 'X'
Child Health Centre	487L Beach Rd DUNCRAIG	Child care premises	Residential development does not accord with existing land use.	Change the land use permissibility of Grouped Dwelling and Multiple Dwelling from 'D' to 'X'
Glengarry Hospital	53 Arnisdale Road DUNCRAIG	Hospital	Residential development does not accord with existing land use.	Change the land use permissibility of Grouped Dwelling and Multiple Dwelling from 'D' to 'X'

EDGEWATER

NAME	ADDRESS	LAND USE	COMMENT	PROPOSED
Quarry Park	100 Treetop Avenue	Vacant	The site forms part of the larger	Change the land use
	EDGEWATER		Edgewater Quarry site – a	permissibility of Grouped
			strategic land parcel next to the	Dwelling and Multiple Dwelling
			Joondalup Activity Centre. The	from 'D' to 'X'
			Edgewater Quarry is currently	
			the subject of a masterplanning	
			exercise, involving a Community	
			Reference Group. The	
			masterplan for the Edgewater	
			Quarry has not yet been	

			finalised, but vegetation surveys for the project indicate the portion of land currently zoned 'Private Community Purposes' contains good quality remnant vegetation and is therefore unlikely to be developed for residential purposes.	
Emerald Park Clubrooms	45 Emerald Way EDGEWATER	Club premises	Residential development does not accord with existing land use.	Change the land use permissibility of Grouped Dwelling and Multiple Dwelling from 'D' to 'X'
Meter Dei College	107 Treetop Avenue EDGEWATER	Educational Establishment	Residential development does not accord with existing land use.	Change the land use permissibility of Grouped Dwelling and Multiple Dwelling from 'D' to 'X'

GREENWOOD

NAME	ADDRESS	LAND USE	COMMENT	PROPOSED
All Saints Anglican Church	7 Liwara Place GREENWOOD	Place of worship	Residential development does not accord with existing land use.	Change the land use permissibility of Grouped Dwelling and Multiple Dwelling from 'D' to 'X'
Liwara Catholic Primary School	5 Tuart Road GREENWOOD	Educational establishment	Residential development does not accord with existing land use.	Change the land use permissibility of Grouped Dwelling and Multiple Dwelling from 'D' to 'X'
Child Health Centre, Scout hall and playgroup	5 Calectasia St GREENWOOD	Civic use	Residential development does not accord with existing land use.	Change the land use permissibility of Grouped Dwelling and Multiple Dwelling from 'D' to 'X'

HEATHRIDGE

NAME	ADDRESS	LAND USE	COMMENT	PROPOSED
The Spiers Centre	2 Albatross Court	Civic use	Residential development does	Change the land use
	HEATHRIDGE		not accord with existing land	permissibility of Grouped
			use.	Dwelling and Multiple Dwelling
				from 'D' to 'X'

KALLAROO

NAME	ADDRESS	LAND USE	COMMENT	PROPOSED
Northshore Country	19 Henderson Drive	Club premises	Future development to be	Change the land use
Club	KALLAROO	Recreation - private	determined. May need a scheme amendment to rezone in accordance with any future proposals.	permissibility of Grouped Dwelling and Multiple Dwelling from 'D' to 'X'

KINGSLEY

NAME	ADDRESS	LAND USE	COMMENT	PROPOSED
Kingsley Church of Christ	58 New Cross Road KINGSLEY	Place of worship	Was zoned Residential under DPS2, however residential development does not accord with existing land uses.	Change the land use permissibility of Grouped Dwelling and Multiple Dwelling from 'D' to 'X'
Community Vision and Sliver Chain	11 Moolanda Boulevard KINGSLEY	Civic use	Residential development does not accord with existing land use.	Change the land use permissibility of Grouped Dwelling and Multiple Dwelling from 'D' to 'X'
Cherokee Village	10 Hocking Road KINGSLEY	Caravan park Park home park	Residential development does not accord with existing land uses.	Change the land use permissibility of Grouped Dwelling and Multiple Dwelling from 'D' to 'X'
Montessori School	18 Montessori Place KINGSLEY	Educational establishment Caretakers dwelling	Residential development does not accord with existing land uses.	Change the land use permissibility of Grouped Dwelling and Multiple Dwelling from 'D' to 'X'

MULLALOO

NAME	ADDRESS	LAND USE	COMMENT	PROPOSED
Whitford Church of	19 Scaphella Avenue	Place of worship	Additional use 'shop' under	Change the land use
Christ	MULLALOO	Additional use 'shop'	LPS3	permissibility of Grouped
		under LPS3	Residential development does	Dwelling and Multiple Dwelling
		Shop	not accord with existing land	from 'D' to 'X'
		Educational establishment	uses.	
Mullaloo Child Health	27 Koorana Rd	Child care premises	Residential development does	Change the land use
Centre and	MULLALOO	Educational establishment	not accord with existing land	permissibility of Grouped
Kindergarten			uses.	Dwelling and Multiple Dwelling
_				from 'D' to 'X'

OCEAN REEF

NAME	ADDRESS	LAND USE	COMMENT	PROPOSED
St Simon Peter Parish	18 Prendiville Avenue	Educational	Residential development does	Change the land use
Catholic Church	OCEAN REEF	Establishment	not accord with existing land use.	permissibility of Grouped Dwelling and Multiple Dwelling
				from 'D' to 'X'
Prendiville Catholic	11 Prendiville Avenue	Educational	Residential development does	Change the land use
College	OCEAN REEF	Establishment	not accord with existing land	permissibility of Grouped
		(Recreation – private	use.	Dwelling and Multiple Dwelling
		Reception centre	The land uses in brackets are	from 'D' to 'X'
		Cinema/Theatre)	still to be determined but are	
			non-residential land uses.	
Beaurmaris Community	Portion 66	Civic use	Residential development does	Change the land use
Centre	Constellation Dr		not accord with existing land	permissibility of Grouped
	OCEAN REEF		use.	Dwelling and Multiple Dwelling from 'D' to 'X'

PADBURY

NAME	ADDRESS	LAND USE	COMMENT	PROPOSED
Padbury Child Health	2 Caley Road	Civic use	Residential development does	Change the land use
Centre and	PADBURY		not accord with existing land	permissibility of Grouped
Kindergarten			use.	Dwelling and Multiple Dwelling
_				from 'D' to 'X'

Padbury Catholic	4 O'Leary Road	Educational establishment	Residential development does	Change the land use
Primary School	PADBURY		not accord with existing land	permissibility of Grouped
			use.	Dwelling and Multiple Dwelling
				from 'D' to 'X'
St Stephens's Early	9 Brookmount Ramble	Educational establishment	Residential development does	Change the land use
Learning Centre	PADBURY		not accord with existing land	permissibility of Grouped
			use.	Dwelling and Multiple Dwelling
				from 'D' to 'X'

SORRENTO

NAME	ADDRESS	LAND USE	COMMENT	PROPOSED
Sorrento Beach Resort	1 Padbury Circle SORRENTO	Tourist development Reception centre Restaurant	Future development to be determined.	Additional Use 'Multiple Dwelling' and 'Grouped Dwelling' subject to a Local Development Plan
Sacred Heart College	15 Hocking Parade SORRENTO	Educational Establishment	Residential development does not accord with existing land use.	Change the land use permissibility of Grouped Dwelling and Multiple Dwelling from 'D' to 'X'

WOODVALE

NAME	ADDRESS	LAND USE	COMMENT	PROPOSED
Woodvale Baptist Church	67 Woodvale Drive WOODVALE	Place of worship Caretakers dwelling	Residential development does not accord with existing land uses.	Change the land use permissibility of Grouped Dwelling and Multiple Dwelling from 'D' to 'X'
St Luke's Catholic Primary School St Luke's Catholic Church	17 Duffy Terrace WOODVALE	Educational establishment Place of worship	Residential development does not accord with existing land uses.	Change the land use permissibility of Grouped Dwelling and Multiple Dwelling from 'D' to 'X'
Chichester Park	127 Trappers Drive WOODVALE	Vacant – used as part of a park	Residential development does not accord with future development.	Change the land use permissibility of Grouped Dwelling and Multiple Dwelling from 'D' to 'X'

Woodvale Library and	5 Trappers Drive	Civic use	Residential development does	Change the land use
Community Care	WOODVALE		not accord with existing land	permissibility of Grouped
			use.	Dwelling and Multiple Dwelling
				from 'D' to 'X'



lot19-2_barradine-04112020

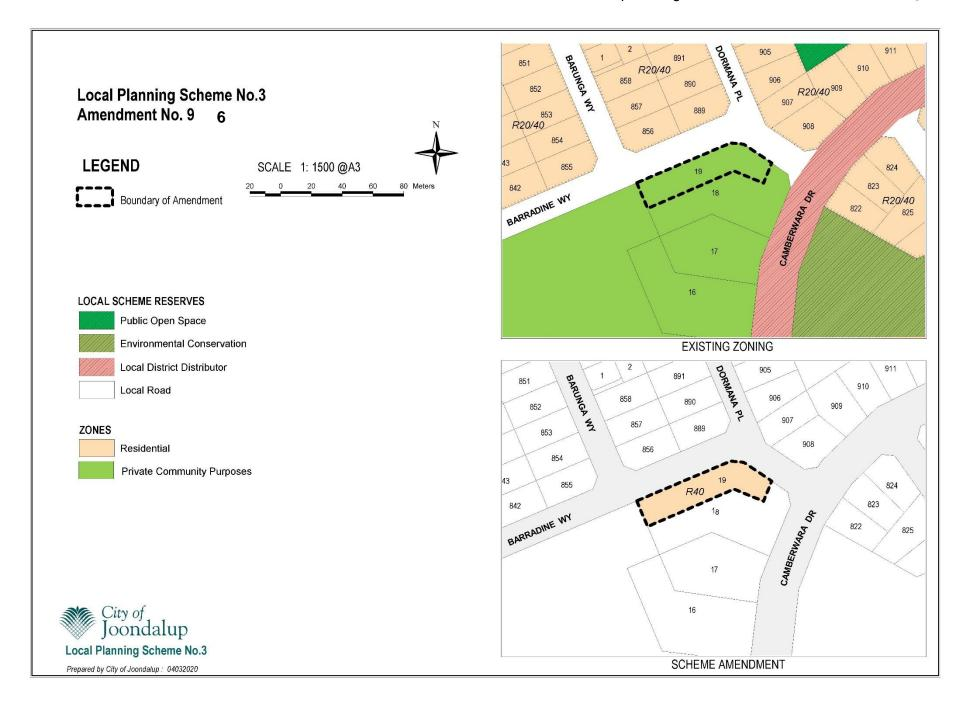
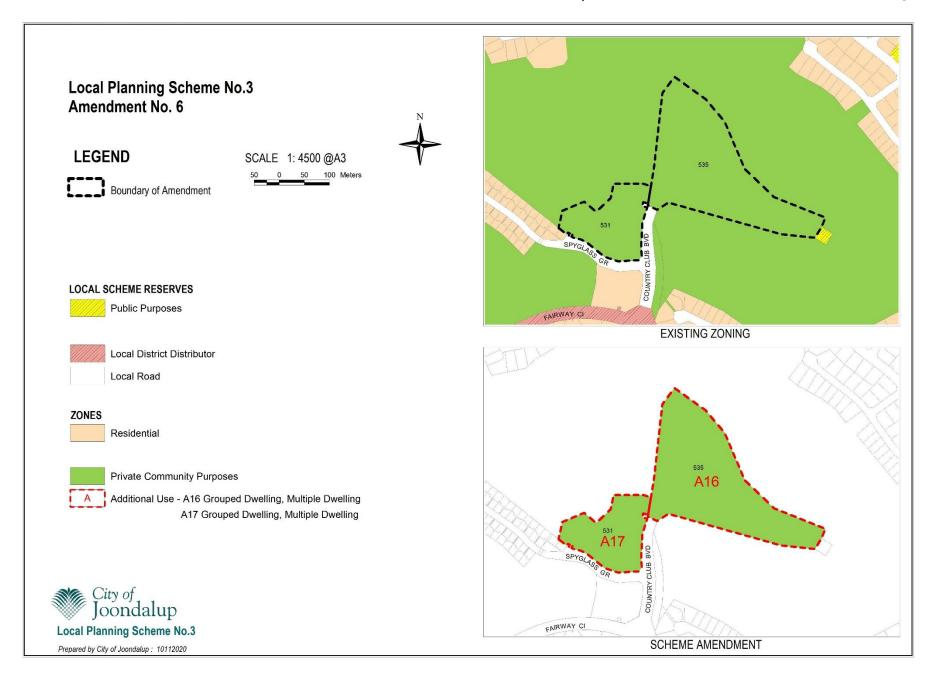
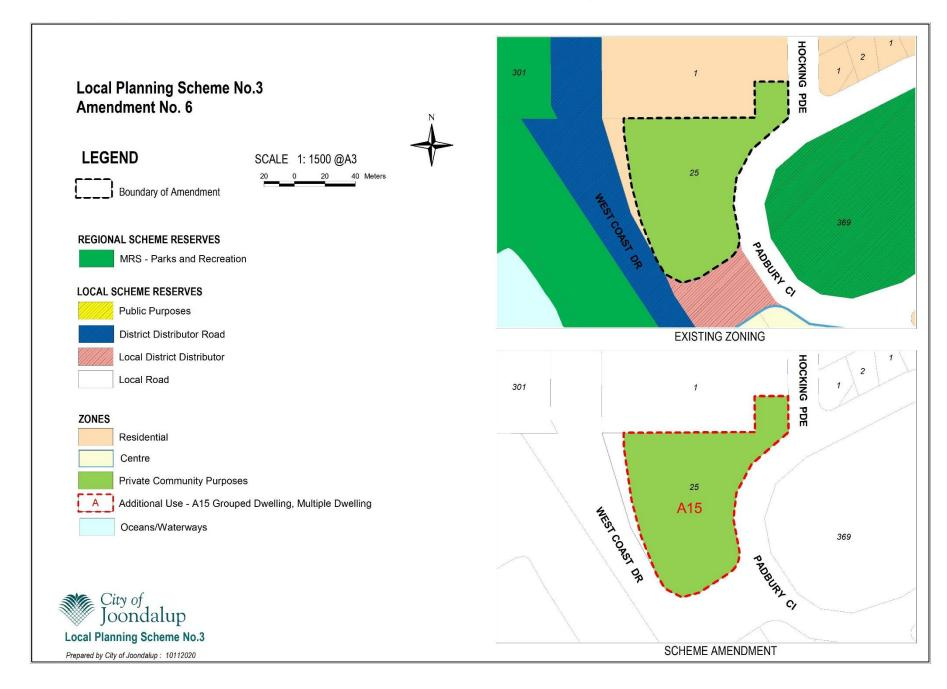




Table 4 Specified additional uses for zoned land in Scheme area

No.	Description of land	Additional use	Conditions
15	1 Padbury Circle, Sorrento	Grouped Dwelling, Multiple	Subject to preparation and
		Dwelling	approval of a Local
			Development Plan
16	Lot 535 (45) Country Club	Grouped Dwelling, Multiple	Subject to preparation and
	Boulevard, Connolly	Dwelling	approval of a Local
	_		Development Plan
17	Lot 531 (37) Country Club	Grouped Dwelling, Multiple	Subject to preparation and
	Boulevard, Connolly	Dwelling	approval of a Local
			Development Plan







lot25_1-padbury-06052020