Natural Area consulting

City of Joondalup

# Marmion Coastal Foreshore Reserve Management Plan

January 2015



## City of Joondalup

# Marmion Coastal Foreshore Reserve Management Plan

January 2015

Report prepared for: City of Joondalup
Report prepared by: Natural Area Consulting

99C Lord St

Whiteman, WA 6068

consulting@naturalarea.com.au

#### Disclaimer

Natural Area Holdings Pty Ltd, trading as Natural Area Consulting (NAC) has prepared this report for the sole use of the Client and for the purposes as stated in the agreement between the Client and NAC under which this work was completed. This report may not be relied upon by any other party without the express written agreement of NAC.

NAC has exercised due and customary care in the preparation of this document and has not, unless specifically stated, independently verified information provided by others. No other warranty, expressed or implied, is made in relation to the contents of this report. Therefore, NAC assumes no liability for any loss resulting from errors, omission or misrepresentations made by others. This document has been made at the request of the Client. The use of this document by unauthorised third parties without written permission from NAC shall be at their own risk, and we accept no duty of care to any such third party.

Any recommendations, opinions or findings stated in this report are based on circumstances and facts as they existed at the time NAC performed the work. Any changes in such circumstances and facts upon which this document is based may adversely affect any recommendations, opinions or findings contained in this document.

No part of this document may be copied, duplicated or disclosed without the express written permission of the Client.

Document Control							
Document:	Marmion Coastal Fo	Marmion Coastal Foreshore Reserve Management Plan					
File:	City of Joondalup						
Version	Date	Prepared by	Reviewed by	Approved by			
Draft 1	July 2013	Sharon Hynes	Sue Brand	Luke Summers			
Diait 1		Sue Brand	Luke Summers				
Draft 2	October 2013	Jacquie Milner	Sue Brand	Luke Summers			
Didit 2	October 2013	Sue Brand	Luke Summers	Luke Jullillers			
Draft 3	September 2014	Sue Brand	Sue Brand	Luke Summers			

## **Table of Contents**

Acknowl	edgements	vii
Abbrevia	ntions and Acronyms	viii
Executive	e Summary	ix
1.0 In	ntroduction	1
1.1	Background	1
1.2	Natural Area Management Plans	
1.3	Study Area	
1.4	Purpose	
1.5	Aims and Objectives	4
1.6	Strategic Context	4
1.6.		
1.6.2	2 State Government	6
1.6.3	3 Federal Government	7
1.6.4		
2.0 D	escription of the Physical Environment	
2.1	Geology, Soils and Landforms	
2.1.		
2.1.2	2 Acid Sulphate Soils	11
2.1.3	3 Erosion	11
2.1.	4 Recommended Management Actions	13
2.2	Hydrology	13
2.2.	1 Groundwater	13
2.2.2	2 Drainage	14
2.3	Climate	14
2.4	Vegetation	15
2.4.	1 Vegetation Complexes	15
2.4.2	2 Floristic Community Types	16
2.4.3	3 Vegetation Communities	18
2.4.4	4 Vegetation Condition	22
3.0 Bi	iodiversity Conservation	24
3.1	Flora	24
3.1.	1 Flora Survey Methodology	24

3.1.2	Native Flora	25
3.1.3	Weeds	27
3.1.4	Revegetation	28
3.1.5	Current Management Approach	28
3.1.6	Recommended Management Actions	29
3.2 F	ungi	30
3.2.1	Fungi Field Survey	30
3.2.2	Current Management Approach	
3.2.3	Recommended Management Action:	30
3.3 P	lant Diseases	32
3.3.1	Current Management Approach	33
3.3.2	Recommended Management Action	33
3.4 Fa	auna	
3.4.1	Fauna Survey Methodology	34
3.4.2	Native Fauna	35
3.4.3	Non-native Fauna	41
3.4.4	Fauna Habitat	
3.4.5	Ecological Corridors	
3.4.6	Current Management Approach	42
3.4.7	Recommended Management Actions	43
3.5 S	ocial and Built Environment	45
3.5.1	History and Heritage	45
3.5.2	Social Value	45
3.5.3	Access and Infrastructure	45
3.5.4	Recommended Management Actions	51
3.6 Fi	ire Management	51
3.6.1	Recommended Fire Management Actions	52
3.7 E	ducation and Training	53
3.7.1	Recommended Education and Training Management Actions	53
4.0 Imp	lementation Plan	54
4.1 A	uditing and Inspections	54
4.2 K	ey Performance Indicators	54
4.3 R	outine Reporting	54
4.4 So	cientific Research and Monitoring	54

4.5	Man	nagement Plan Review54				
4.6	Man	agement Actions	54			
5.0 R	efere	nces	57			
Appendia	x 1:	Bush Forever Vegetation Structural Classes	60			
Appendia	x 2:	Vegetation Condition Rating Scale	61			
Appendia	x 3:	Flora Species List	62			
Appendia	x 4:	Key Weed Species in Marmion Coastal Foreshore Reserve	66			
Appendia	x 5:	Weed Management	72			
Appendia	x 6:	Restoration and Regeneration	76			
Restor	ation	Zone 1	81			
Restor	ation	Zone 2	81			
Restor	ation	Zone 3	81			
Restor	ation	Zone 4	81			

## Acknowledgements

Natural Area Consulting wish to acknowledge and thank the following for assistance and input into the plan during its development:

- City of Joondalup staff
- Friends of Sorrento Beach.



## **Abbreviations and Acronyms**

Abbreviation	Description
AHD	Australian Height Datum
BoM	Bureau of Meteorology
the City	City of Joondalup
CoJ	City of Joondalup
Cwlth	Commonwealth
DAFWA	Department of Agriculture and Food Western Australia
DEC	Department of Environment and Conservation
DPaW	Department of Parks and Wildlife
DRF	Declared rare flora
DSEWPC	Department of Sustainability, Environment, Water, Population and Communities
EDOWA	Environmental Defenders Office of WA (Inc)
EPBC	Environmental Protection and Biodiversity Conservation
EWSWA	Environmental Weed Strategy for Western Australia
GIS	Geographical Information System
GPS	Global positioning system
ha	Hectare
IUCN	International Union for Conservation of Nature
km	Kilometre
km/h	Kilometres per hour
$m^2$	Square metres
MAAC	Marmion Aquatic and Angling Club
NAC	Natural Area Consulting
PMST	Protected matters search tool
SLIPs NRM	Shared land information portal – natural resource management
WA	Western Australia
WALGA	Western Australian Local Government Association
WA HERB	Western Australian Herbarium

## **Executive Summary**

Natural Area Consulting (NAC) was contracted by the City of Joondalup to prepare a Management Plan for the Marmion Coastal Foreshore Reserve. The plan identifies management strategies that will assist the City with ongoing management of the site for the next five years, while maintaining both the environmental and recreation values of the area. This Management Plan is consistent with the provisions of the *Joondalup Coastal Foreshore, Natural Areas Management Plan* whilst providing more site specific recommendations for management of the Marmion Foreshore Reserve. As recommended in the overarching plan, the Reserve is now a City of Joondalup conservation area.

Marmion Coastal Foreshore Reserve extends from Marine Terrace in the north to Beach Road at the City of Stirling boundary in the south. It can be considered in two sections namely Marmion Beach and Watermans Beach. The Marmion Beach portion is a narrow sandy beach associated with a vegetated zone that ranges from 30 to 50 m wide; it extends from Marine Terrace south to Bettles Street. Facilities include a small car park area in the vicinity of Gull Street, a toilet block and a ramp down to the beach. Marmion Foreshore Coastal Reserve covers an area of 4.3 hectares.

Watermans Beach extends from Bettles Street to the City of Stirling boundary at Beach Road. This area incorporates both rocky and sandy shorelines, with a rocky area occurring from the Marmion Aquatic and Angling Club to Troy Avenue where it becomes sandy once again. Vegetated areas are associated with high, narrow, steep dunes that range in width from 17 - 55 m.

The Foreshore Reserve represents a significant area of coastal heath vegetation with limestone occurring on both Quindalup and Spearwood dunes. The 2012 survey found a range of bird, reptile, invertebrate, fungi and flora species present in the Reserve. The range and diversity of the species indicates that the local ecological community is in a healthy state despite the relative small and narrow nature of the site and the surrounding urbanisation.

### 1.0 Introduction

## 1.1 Background

The City of Joondalup ('the City') is situated along the Swan Coastal Plain, 30 kilometres from the Perth Central Business District. The City covers an area of 96.5 kilometres which encompasses a diverse range of natural areas including 17 kilometres of coastal foreshore, a chain of wetlands and a variety of bushland ecosystems (Figure 1). The City's southern boundary is located approximately 16 kilometres from the Perth Central Business District, and is bounded by the City of Wanneroo to the east and north, the City of Stirling to the south, and the Indian Ocean to the west.

There are a number of regionally, nationally and internationally significant natural areas located within the City including Yellagonga Regional Park, Marmion Marine Park, and a number of Bush Forever sites which contain species of high conservation value.

The City of Joondalup is committed to conserving and enhancing the City's natural assets to ensure the long term protection of the environment for future generations.

## 1.2 Natural Area Management Plans

The City is developing Natural Areas Management Plans and associated Action Plans to provide strategic and operational management of the City's natural areas and protect native vegetation and ecosystems.

Environmental threats have the potential to degrade natural areas and reduce biodiversity values. Environmental threats addressed in this Plan include weeds, plant diseases, fire, non-native fauna species, human impacts and access and infrastructure.

Natural Areas Management Plans describe the potential environmental impacts and risks of activities and environmental threats in natural areas and the associated management strategies that are implemented to minimise potential impacts.

## 1.3 Study Area

The Study Area for the Marmion Coastal Foreshore Reserve Management Plan is Marmion Coastal Foreshore Reserve, Marmion (Figure 2). The reserve covers an area of approximately four hectares and is bounded by the Indian Ocean to the west, West Coast Drive to the east, Marine Terrace in the north and Beach Road to the south, which is also the City of Stirling boundary.

Marmion Coastal Foreshore Reserve is Crown Land managed by the City of Joondalup and is reserved for the purposes of Parks and Recreation under the Metropolitan Region Scheme. Nearby properties to the east are zoned as Low Density Residential. The main uses of the reserve are for passive recreational purposes such as walking, dog walking or cycling. Access to two small beach areas is available at the north and south ends.

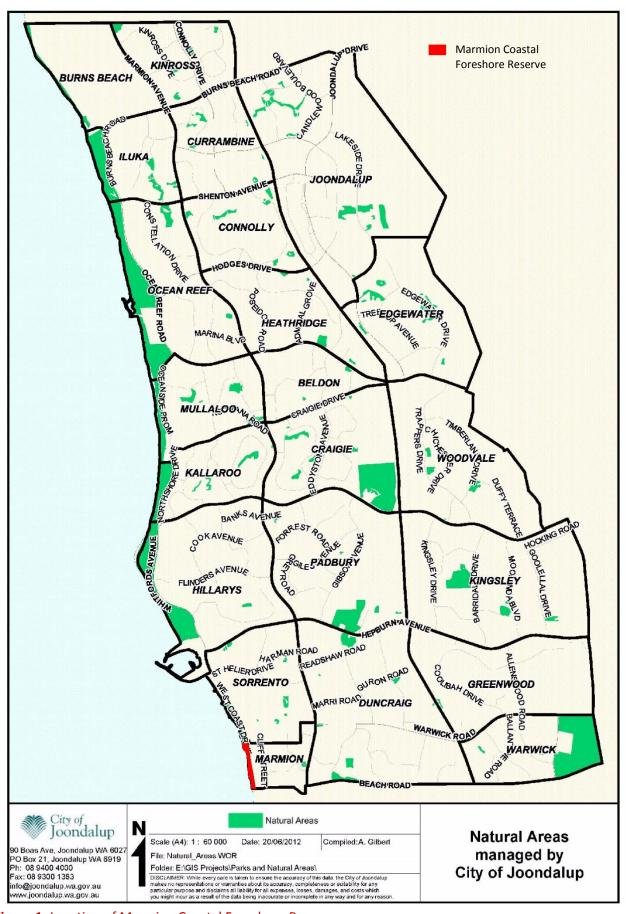


Figure 1: Location of Marmion Coastal Foreshore Reserve



Figure 2: Marmion Coastal Foreshore Reserve

### 1.4 Purpose

The purpose of the Marmion Coastal Foreshore Reserve Management Plan is to:

- Provide information to assist the City of Joondalup in prioritising maintenance schedules;
- Guide the future development of the City's Conservation Capital Works Program;
- Increase opportunities for grant funding by having a detailed schedule of projects; and
- Provide guidance to City employees and contractors and Friends Groups operating within Marmion Coastal Foreshore Reserve.

### 1.5 Aims and Objectives

The aims of the Marmion Coastal Foreshore Reserve Management Plan are to:

- Establish a baseline description of the environment to guide future environmental planning and recommended management actions.
- Outline key environmental threats and management strategies to minimise impact and protect conservation and recreation values.
- Outline management actions to address key threats including monitoring and reporting.

The objective of the Marmion Coastal Foreshore Reserve Management Plan is to provide mechanisms to protect and enhance biodiversity values of the natural area whilst maintaining appropriate community access and awareness of the natural area.

### 1.6 Strategic Context

To ensure the Marmion Coastal Foreshore Reserve Management Plan complements other management initiatives, relevant legislation, policies, guidelines and documents were reviewed and are briefly detailed below.

#### 1.6.1 Local Government

#### Strategic Community Plan

The City of Joondalup *Strategic Community Plan 2012-2022* highlights the focus on preservation, conservation and accessibility of the City's natural assets and the importance of engaging with the community and regional stakeholders.

#### **Environment Plan**

The *City of Joondalup Environment Plan 2013-2018* provides strategic direction in the delivery of environmental initiatives within the City of Joondalup.

#### **Biodiversity Action Plan**

The City of Joondalup Biodiversity Action Plan 2009 – 2019 provides direction for the City's biodiversity management activities and details the development of individual Natural Area Management Plans as an action. The City of Joondalup Strategic Environmental Framework is outlined in Figure 3.

#### Climate Change Strategy 2014-2019

The City of Joondalup's *Climate Change Strategy 2014-2019* sets the City's approach to mitigation and adaption to climate change for a five year period.



Figure 3: City of Joondalup Strategic Environmental Framework

#### Local Biodiversity Program (formerly Perth Biodiversity Project)

The City of Joondalup was one of 32 local governments that participated in the Western Australian Local Government Association's (WALGA's) Local Biodiversity Program. The aim of the Local Biodiversity Program was to support local governments to effectively integrate biodiversity conservation into land use planning to protect and manage local natural areas.

As part of the Local Biodiversity Program, the City of Joondalup assessed all natural areas from 2004 onwards using the ecological criteria of the Natural Area Initial Assessment, resulting in a priority ranking of natural areas. The City of Joondalup assesses major conservation, high priority and medium priority natural areas approximately every 5-7 years using this assessment tool.

Natural Area Initial Assessments include a desktop assessment and field survey and document information such as:

- vegetation complexes
- threatened or significant flora or ecological communities
- structural plant communities
- weed species
- vegetation condition assessment
- ecological criteria ranking
- a viability estimate
- fauna species observed.

#### City of Joondalup District Planning Scheme No. 2 Schedule 5

Planning for land use occurs under the District Planning Scheme No. 2. Schedule 5 (Clause 5.3.1) of the District Planning Scheme lists *Places and Objects Having Significance for the Purpose of Protection of the Landscape or Environment*. The Marmion Foreshore Coastal Reserve is not listed under District Planning Scheme No.2. Schedule 5.

#### **Pest Plant Local Law 2012**

The purpose of the *Pest Plant Local Law 2012* is to prescribe pest plants within the City of Joondalup that are likely to adversely affect the value of property in the district or the health, comfort or convenience of the inhabitants of the district.

Pest plants are generally highly adaptable and will establish quickly after a disturbance event such as fire, or through unrestricted access. If pest plants are allowed to establish they have the potential to out-compete the City's unique floral biodiversity. The *Pest Plant Local Law 2012* requires the owner or occupier of private land within the City of Joondalup district to destroy, eradicate or otherwise control scheduled pest plants on notice by the City. Currently one weed species is scheduled under the Local Law – Caltrop (*Tribulus terrestris*). Caltrop has not been identified in Marmion Coastal Foreshore Reserve.

#### 1.6.2 State Government

**Relevant Legislation, Policies and Documents** 

#### Aboriginal Heritage Act 1972

The Act makes provision for the preservation on behalf of the community of places and objects customarily used by or traditional to the original inhabitants of Australia or their descendants. Marmion Coastal Foreshore Reserve is not listed on any State or Federal Indigenous heritage inventory or register.

#### **Biosecurity and Agriculutural Management Act 2007**

The Act gives provision to declare plants and animals that are known to be a significant environmental threat and provides for the management, control and prevention of these declared plants and animals for the protection of agriculture and related resources.

#### **Bushfires Act 1954**

The Act makes provision for diminishing the dangers resulting from bush fires and for the prevention, control and extinguishment of bush fires.

#### **Cat Act 2011**

The Act makes provision for the control and management of cats and promotes and encourages the responsible ownership of cats.

#### **Environmental Protection Act 1986**

The Act provides authority to the Environmental Protection Authority (EPA) for the prevention, control and abatement of pollution and environmental harm, for the conservation, preservation, protection, enhancement and management of the environment in Western Australia.

#### Heritage of Western Australia Act 1990

The Act provides for and encourages the conservation of places which have significance to the cultural heritage in the State. Marmion Coastal Foreshore Reserve is not listed on any State or Federal cultural heritage inventory or register. However, Marmion Marine Park which is located adjacent to Marmion Coastal Foreshore Reserve, is listed on the State heritage register.

#### Wildlife Conservation Act 1950

The Act provides the statute relating to conservation and legal protection of flora and fauna. Four fauna species listed under the Wildlife Conservation Act 1950 are considered to either use or possibly use Marmion Coastal Foreshore Reserve, these being:

- Australian Lesser Noddy (Anous tenuirostris subsp. melanops) (bird) Threatened
- Graceful Sun Moth (Synemon gratiosa) (Insect) Priority 4
- Southern Giant Petrel (Macronectes giganteus) (bird) Threatened
- Wedge-tailed Shearwater (Puffinus pacificus) (bird) Protected under international agreement

### WA Planning Commission "Bush Forever" Strategy 2000

The Strategy identifies regionally significant bushland in the Perth Metropolitan Region to be retained, managed and protected forever. Marmion Coastal Foreshore Reserve is not listed as a Bush Forever site but contains two flora species considered to be naturally occurring significant flora of the Perth Metropolitan Region, these being:

- Lechenaultia linarioides
- Melaleuca lanceolata

#### State Planning Policy 2.8 – Bushland Policy for the Perth Metropolitan Region

The State Planning Policy 2.8 – Bushland Policy for the Perth Metropolitan Region aims to provide direction and an implementation framework that will ensure bushland protection and management issues in the Perth Metropolitan Region are appropriately addressed and integrated with broader land use planning and decision-making. State Planning Policy 2.6 requires local governments to have regard to the policy when preparing or amending local planning schemes.

#### **Environmental Weed Strategy for Western Australia 1999**

The Department of Parks and Wildlife (DPAW) developed an Environmental Weed Strategy for Western Australia (WA) (1999). The Strategy prioritises 1,350 weed species using the criteria of invasiveness, distribution and environmental impacts to rate weeds as high, moderate, mild or low priority. High ratings were issued to 34 weed species. Marmion Coastal Foreshore Reserve contains five high priority rated weeds in the Environmental Weed Strategy for WA.

#### 1.6.3 Federal Government

#### **Environment Protection and Biodiversity Act 1999**

The Act provides for the protection of the environment and the conservation of biodiversity, and for related purposes. Fourteen *Environment Protection and Biodiversity Conservation (EPBC) Act 1999* listed species have been recorded in or as potentially occurring within Marmion Coastal Foreshore Reserve:

- Australian Painted Snipe (Rostratula australis) Vulnerable
- Carnaby's Black Cockatoo, (Calyptorhynchus latirostris) Endangered
- Cattle Egret (Ardea ibis)
- Caspian Tern (Sterna caspia)

- Fairy Tern (Australian) (Sternula nereis) Vulnerable
- Fork-tailed Swift (Apus pacificus)
- Gibson's Albatross (Diomedea exulans gibsoni) Vulnerable
- Great Egret, White Egret (Ardea alba)
- Northern Giant Petrel (Macronectes halli) Vulnerable
- Rainbow Bee-eater (Merops ornatus) Migratory
- Shy Albatross, Tasmanian Shy Albatross (*Thalassarche cauta*) **Vunerable**
- Southern Giant Petrel (Macronectes giganteus) Endangered
- White-bellied Sea-Eagle (Haliaeetus leucogaster)

### Australia's Biodiversity Conservation Strategy 2010-2030

The Strategy aims to protect biological diversity and maintain ecological processes and systems.

#### National Weeds Strategy 1997

The National Weeds Strategy provides a strategic framework for managing weeds at a national level. As part of the implementation of the National Weeds Strategy, 32 Weeds of National Significance are identified as nationally agreed priority plant species for control and management based on the criteria of invasiveness and impact characteristics, potential and current area of spread and economic, environmental and social impacts. Marmion Coastal Foreshore Reserve contains no known Weeds of National Significance.

#### 1.6.4 International Conventions or Listings

## International Union for Conservation of Nature (IUCN) Red List of Threatened Species

The IUCN Red List of Threatened Species™ provides taxonomic, conservation status and distribution information on plants and animals that have been globally evaluated using the IUCN Red List Categories and Criteria.

## 2.0 Description of the Physical Environment

#### **Geology, Soils and Landforms** 2.1

#### Soils of the Swan Coastal Plain 2.1.1

Marmion Coastal Foreshore Reserve is situated within the City of Joondalup, which is located within the Swan Coastal Plain. The Swan Coastal Plain is characterised by Tuart and heath on limestone soils, and Banksia-Jarrah-Marri woodland on sandy soils. The majority of the soils of the Swan Coastal Plain are formed by material deposited by rivers and wind. A series of dune systems has been formed with the youngest dunes being the Quindalup Dunes nearest the coast, followed by the Spearwood Dunes and the oldest Bassendean Dunes are farthest from the coast (Figure 4).

Despite its coastal situation, Marmion Coastal Foreshore Reserve is primarily located within the Spearwood Dunes which have a core of sandy aeolianite with a capping of secondary limestone (Tamala Limestone, predominantly calcarenite) overlain by yellow brown siliceous sands with weak podzol development. <sup>12</sup> The Spearwood Dunes are believed to have formed around 40,000 years ago and comprise of red/brown, yellow and pale yellow/grey sands.<sup>3</sup> The Spearwood Sand Phase is characterised by undulating dunes with rocky crests on aeolian sand over limestone. It also contains some of the Quindalup Dune formation, which are made of unconsolidated calcareous sands close to the coast and are still actively being formed.

Marmion Coastal Foreshore reserve contains two major soil types, these being the Quindalup Dunes S2 phase at the northern end that is dominated by white calcareous sand, and the Spearwood LS1 phase at the southern end of the area that comprises of limestone that is covered with light brown sand. The two different soil types are described in Table 1.

Soil Types Marmion Coastal Foreshore Reserve Table 1:

Soil Type	Description
Sp_LS1	Limestone-Light, yellowish brown sand, fine to coarse-grained, sub-angular to well rounded, quartz, trace of feldspar, shell debris, variably lithified, surface kankar, of eolian origin.  Minor heavy minerals
Qu_S2	Calcareous Sand - white, fine to medium-grained, sub-rounded quartz and shell debris, of eolian origin

The Marmion Coastal Foreshore Reserve is a narrow sandy beach associated with a narrow but steep vegetated zone (Figure 5) that ranges from 20 to 50 m wide that extends from Marmion Terrace south to Bettles Street. The area ranges in height from 0 – 19m above sea level, with the northern end being steeper and narrower than the southern end.

<sup>&</sup>lt;sup>1</sup> Department of Environment (2004b)

<sup>&</sup>lt;sup>2</sup> McArthur and Bettenay, (1974)

<sup>&</sup>lt;sup>3</sup> Bolland (1998)

<sup>&</sup>lt;sup>4</sup> Dept of Agriculture and Food (2012)

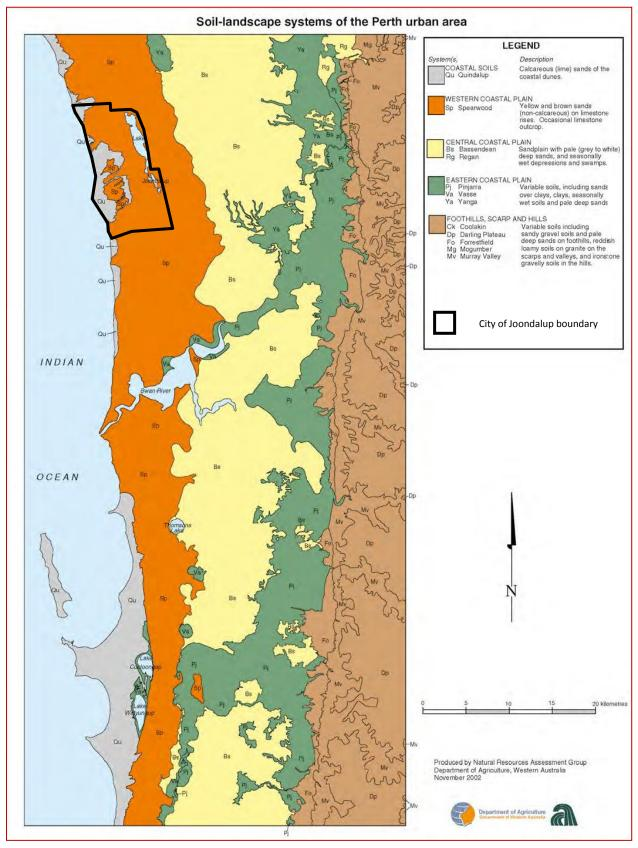


Figure 4: Soils of the Swan Coastal Plain (Department of Agriculture, 2002)



Figure 5 Topography at Marmion Foreshore Reserve (a: narrow sandy beach, b: steep dunes, c: rocky limestone coast)

#### 2.1.2 Acid Sulphate Soils

Acid sulphate soils are naturally occurring soils and sediments that contain iron sulphides. They are predominantly found in low-lying coastal wetlands and tidal flats and are harmless when left undisturbed. Exposure to air causes the iron sulphides in acid sulphate soils to react with oxygen and water producing iron compounds and sulphuric acid, which can lead to heavy metals being released into the surrounding environment.<sup>5</sup>

Acid sulphate soils are categorised as potential acid sulphate soils (PASS) or actual acid sulphate soils (AASS). PASS have not been oxidised by exposure to air whilst AASS have been disturbed or exposed to oxygen and become acidic. The risk of acid sulphate soils is based on their likelihood of occurring within soil profiles and has been mapped by the DPAW using available desk-top (see page 25) information and limited ground-truthing within areas where intensive on-ground mapping and soil analysis work has been undertaken.

The mapping undertaken has found that acid sulphate soils are not known or expected to occur in the environment of Marmion Coastal Foreshore Reserve on the basis of origin of the geological units present, depth to groundwater and partial 'ground truthing' or onsite investigation.

#### 2.1.3 Erosion

Sand within the coastal dune systems is generally held in place by vegetation, with erosion occurring where there is either no vegetation or the vegetative cover has been reduced, is non-existent or the area has been compromised by one or more threatening processes. Erosion of coastal dune systems is common, and will occur as a result of natural processes as well as human factors such as people and pets walking across dunes instead of keeping to nominated pathways. Expected climate change impacts are also likely to increase the potential for erosion with stronger winds during storm events and less rainfall potentially leading to water stress on flora and vegetation. Accordingly, the issue of erosion is likely to be an ongoing one, and will impact on rehabilitation and ongoing maintenance requirements. During the site assessment activities the Reserve was found to be in good condition with only one area observed exhibiting signs of erosion. This section of dune is situated between Lennard Street and Troy Avenue with a stormwater drain down the centre of the area (Figure 6).

<sup>&</sup>lt;sup>5</sup> Department of Environment (2004a)

<sup>&</sup>lt;sup>6</sup> Department of Environment and Conservation, n.d.



Figure 6: Signs of erosion in vicinity of drain line and presence of Japanese Pepper Trees

Although the majority of the site is currently showing few signs of erosion, ongoing monitoring is recommended to prevent or mitigate any threatening processes that could result in erosion. Considerations for management of erosion will include:

- area affected
- causes
- natural, conservation and human values of the affected area
- priorities for action in terms of feasibility of success in the medium to longer term
- techniques used to restore or stabilise affected areas .

Erosion from both natural and human causes can largely be managed through sand stabilisation and access control. Revegetation and rehabilitation activities are often the most effective means of stabilising sand dune areas. These can include:

- applying appropriate revegetation techniques that will allow plants to become established and stabilise the soil
- erecting sand trap fencing that allows wind-borne sand to collect and create incipient dunes over time
- use of signage to provide information about erosion and the need to keep off the dunes
- establishing barriers to deter human (and their pets) access to vegetated areas, and allowing bare areas to regenerate.

2.1.4	Recommended I	<b>Management Actions</b>
2.1.7	INCCOMMINICATION I	Vialiage litelit Actions

Action	Detail
Erosion Control	Erosion issues to be considered holistically, with the most appropriate management
	options being determined on a case by case basis and recognising that all exposed
	sand does not need to be covered by vegetation, reflecting what would occur within
	a natural environment
Erosion Control	Address erosion issues as early as possible to avoid larger areas to be rehabilitated
	later.
Erosion Control	Consider erosion in the wider context of climate change impacts that could occur
	over time.

## 2.2 Hydrology

#### 2.2.1 Groundwater

The City of Joondalup is located on Perth's largest source of groundwater, the Gnangara Groundwater System, comprising four main aquifers: superficial (shallow, unconfined), Mirrabooka (deeper, semiconfined), Leederville (deep, mostly confined) and the Yarragadee (deep, mostly confined). The Gnangara Mound extends across most of the superficial aquifer and refers to the water table creating a mound shape (Figure 7). Groundwater levels in the superficial aquifer have been declining over recent years due to pressure from extraction and the impacts of climate change.

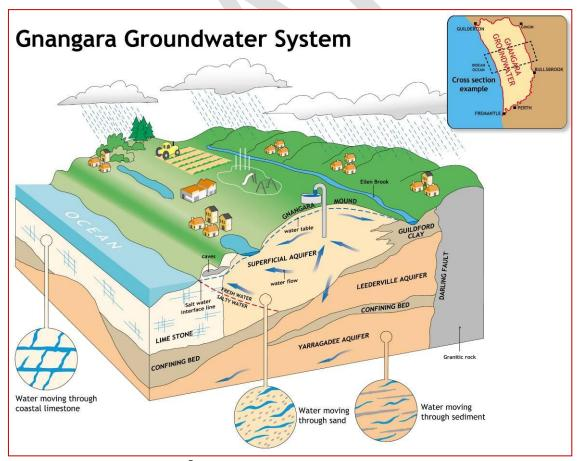


Figure 7: Gnangara Groundwater System<sup>7</sup>

<sup>&</sup>lt;sup>7</sup> Department of Water, n.d.

#### 2.2.2 Drainage

Marmion Coastal Foreshore Reserve has no natural wetlands or natural drainage lines. There are four storm water drainage outlets. Depth to ground water in the reserve is between 0 - 14 metres AHD.<sup>8</sup> This is consistent with a site located on the coast, where groundwater enters into the ocean (Figure 8).

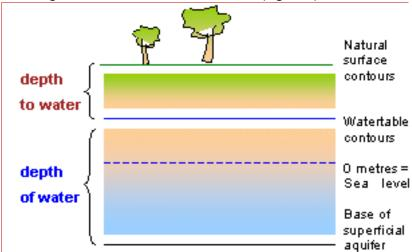


Figure 8: Groundwater Depth Explanation9

### 2.3 Climate

The City of Joondalup experiences a Mediterranean climate of hot dry summers with an average temperature of 31 degrees during the day and mild wet winters with an average day time temperature of 18 degrees. The average annual rainfall from 2002 to 2012 was 679mm. Approximately 80 percent of the annual rain falls between the months of May and September (Figure 9).

<sup>&</sup>lt;sup>8</sup> Department of Environment (2004a)

<sup>&</sup>lt;sup>9</sup> Department of Environment (2004a)

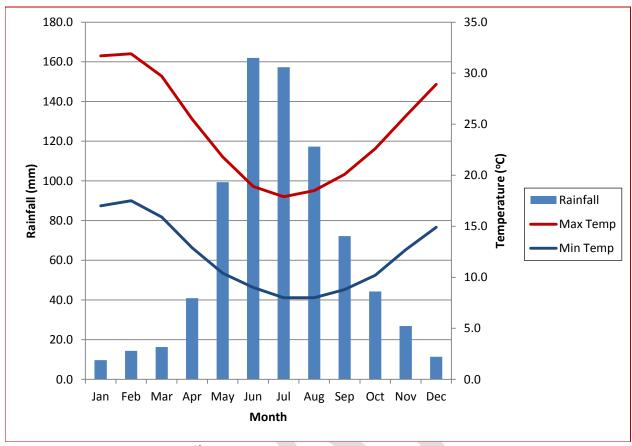


Figure 9: Climate data for Perth<sup>10</sup>

## 2.4 Vegetation

#### 2.4.1 Vegetation Complexes

Vegetation complexes are classified by the soil and landforms contained in medium to large areas along the Swan Coastal Plain. Regional scale mapping shows the study area is classified as having Cottesloe Complex – Central and South (Figure 10). This complex consists of a mosaic of Tuart woodland and an open forest of Tuart-Jarrah-Marri on the deeper sands, with heaths on limestone outcrops<sup>11</sup>.

The State Government has established targets under Bush Forever which aim to protect at least 10% of each vegetation complex<sup>12</sup> in the Perth metropolitan region to achieve a comprehensive representation of all the ecological communities originally occurring in the region.<sup>13</sup>

The City of Joondalup portion of the pre-European extent of Cottesloe Complex – Central and South in Perth and Peel was 9% (3,966 ha). Approximately 35% (15,251 ha) of this vegetation complex currently remains in Perth and Peel, with the City of Joondalup proportion of the current extent being 2% (345 ha) and the level of retention is just under 9%.

<sup>&</sup>lt;sup>10</sup> Bureau of Meteorology (2012)

<sup>&</sup>lt;sup>11</sup> Heddle *et al* (1980)

<sup>&</sup>lt;sup>12</sup> Government of Western Australia (2000)

<sup>&</sup>lt;sup>13</sup> WALGA (2012)

## 2.4.2 Floristic Community Types

Floristic Community Types (FCTs) are generally groups of flora species that consistently occur together. Marmion Coastal Foreshore Reserve is inferred to have the following FCTs:

- FCT 29a Coastal Shrublands on shallow sands
- FCT S14 Spinifex longifolius grassland and low shrubs.

Whilst FCTs can be a useful way of describing groups of flora species, vegetation communities are more commonly used to define plant communities.



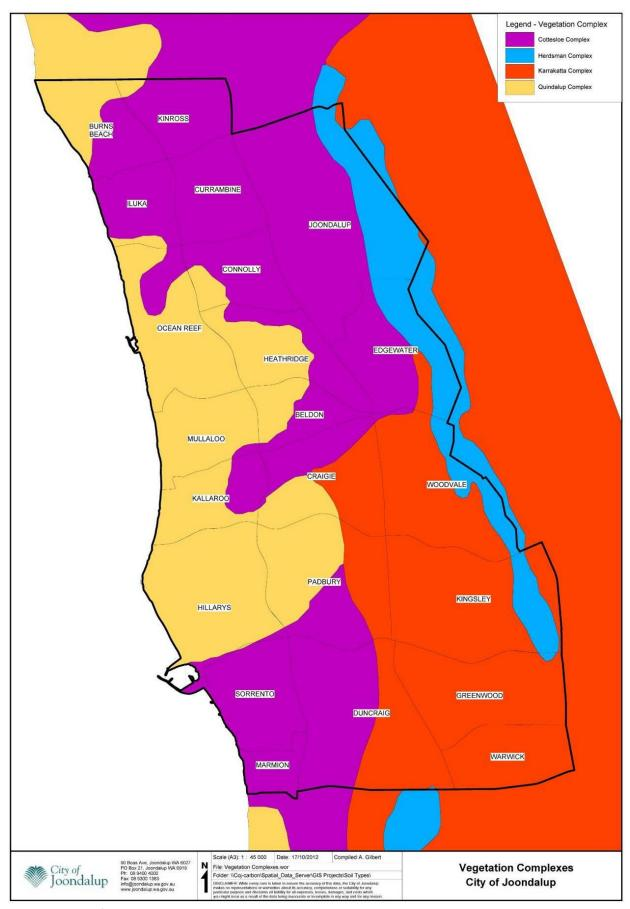


Figure 10: City of Joondalup Vegetation Complexes

#### 2.4.3 Vegetation Communities

Four vegetation communities were identified in Marmion Coastal Foreshore Reserve, as described in Table 2 and Figure 11. Approximately 12.5% of the reserve was under rehabilitation at the time of assessment and was not able to be assigned to a particular community type<sup>14</sup>. Vegetation structural classes are provided in Appendix 1. No Threatened or Priority Ecological Communities were identified within Marmion Coastal Foreshore Reserve or in nearby bushland.

The majority of the site can be considered to be a Mixed Open Low Heath which was not dominated by any one species, but a range of common species was found at varying densities. Where the site was in good to very good condition the shrubs formed a thick cover over the ground to a height of 1.5 m. In disturbed areas the vegetative cover was lower and sparser, with bare sand commonly seen. Soil depth over the underlying limestone rock influences the height of the vegetation, with low shrubs and areas of *Sporobolus virginicus* (Marine Couch) found near the edge of the limestone cliffs where the soil is very shallow; further back from the cliffs towards the road the shrubs were higher and denser as a result of the deeper soils allowing better root establishment.

The other three vegetation types can be readily identified by their dominant species. The *Melaleuca huegelii* Open Heath exhibited prominent wind pruning on the Melaleuca foliage, which created a thick, dense foliage layer which discouraged other shrubs growing in between them. A damp microclimate was created underneath the canopy that encouraged a herbaceous layer where there was sufficient sunlight. The *Lepidosperma gladiatum* Sedgeland had few shrubs and the weed species recorded were primarily around the edges or in disturbed spots.

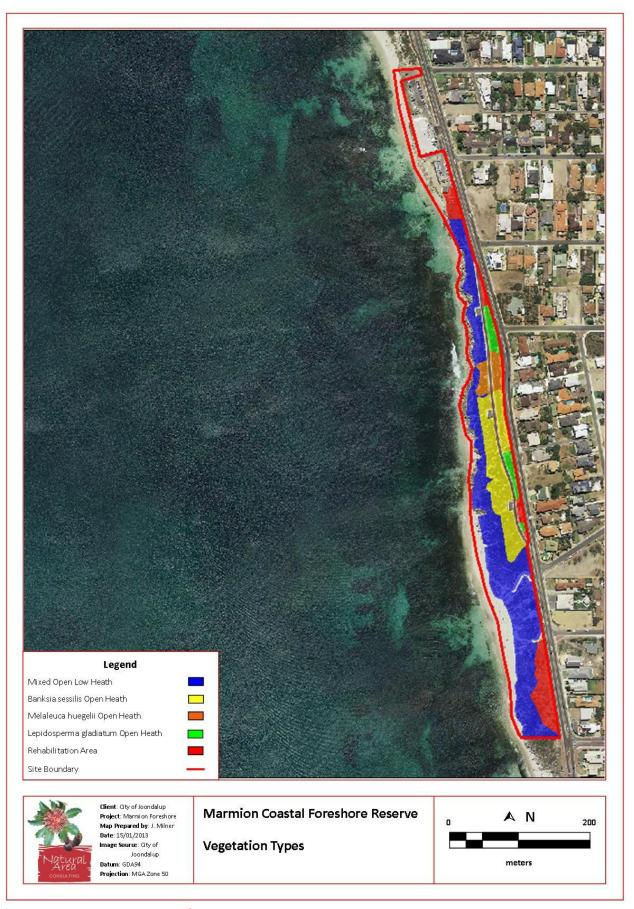
\_

<sup>&</sup>lt;sup>14</sup> Natural Area Consulting (2013)

**Table 2**: Vegetation communities in Marmion Coastal Foreshore Reserve

Vegetation Community	Description	Site Coverage	Photograph
Mixed Open Low Heath	Mixed Open Low Heath of Scaevola crassifolia, Olearia axillaris, Rhagodia baccata, Spyridium globulosum, Grevillea crithmifolia, Myoporum insulare, Templetonia retusa and Acanthocarpus preissii. An Open to Very Open Herbland of Lomandra maritima was found in areas of Good to Very Good condition with a Very Open Grassland of Austrostipa flavescens. The annual species Daucus glochidiatus and Trachymene pilosa were presenting as a Very Open Herbland at the time of the survey.	59.5%	
Banksia sessilis Open Heath	An Open Heath to Low Open Heath of <i>Banksia sessilis</i> var. <i>cygnorum</i> with scattered shrubs of <i>Olearia</i> axillaris, <i>Spyridium globulosum</i> and <i>Rhagodia baccata</i> . Some areas have an Open Sedgeland of <i>Lepidosperma gladiatum</i> scattered within them.	18.8%	

Vegetation Community	Description	Site Coverage	Photograph
Melaleuca huegelii	An Open Heath to Open Low Heath of Melaleuca	4.6%	
Open Heath	huegelii with scattered shrubs of Spyridium		
	globulosum, Scaevola crassifolia, Rhagodia baccata and Threlkeldia diffusa.		
Lepidosperma gladiatum Sedgeland	Sedgeland dominated by Lepidosperma gladiatum, with scattered shrubs of Olearia axillaris, Rhagodia baccata, Banksia sessilis var. cygnorum and Hardenbergia comptoniana.	4.6%	



**Figure 11:** Vegetation types in the reserve

#### 2.4.4 Vegetation Condition

Vegetation condition assessments include observations regarding the numbers of native species, weed cover, vegetation structure, species diversity, amount of understorey, health condition of most species' populations and physical disturbance. The Keighery Scale is a tool used to rate the condition of vegetation from pristine to completely degraded, as detailed in Appendix 2. The City of Joondalup conducted Natural Areas Initial Assessments in 2011 to assess the vegetation condition at the site. Natural Area Consulting conducted a follow-up vegetation condition assessment.

The vegetation condition at Marmion Coastal Foreshore Reserve ranges from Very Good to Completely Degraded. No significant areas were considered to be in excellent condition but the presence of three species of orchids indicates that the vegetation is in a healthy and stable state, despite the obvious presence of weeds. The best areas were towards the middle of the site where the rocky limestone cliffs were prevalent. There were significant areas (9% of the site) of ongoing rehabilitation that have been recently established that were not able to be assessed at the time of the survey. Vegetation condition in the reserve is shown in Table 3 and Figure 12.

Since 2009 there has been a reduction in the amount of vegetation rated as Excellent and Very Good with an increase in the amount of vegetation rated as Good. This can be attributed to the difference of opinion between assessors and more precise methods of measurement using GIS mapping and software in 2012.

The Friends of Sorrento (bush care group) have undertaken considerable planning and weed removal in the winters of 2013 and 2014 on both the Marmion and Sorrento Foreshore. These efforts have greatly improved the overall vegetation condition, and will not be reflected in condition ratings until the next vegetation condition survey is undertaken.

**Table 3:** Vegetation condition assessment using the Keighery Scale

Year	Pristine	Excellent	Very Good	Good	Degraded	Completely Degraded	Under Rehabilition
2011	0	30%	30%	20%	20%	0%	
2012	0	0	23%	24%	41%	3%	9%

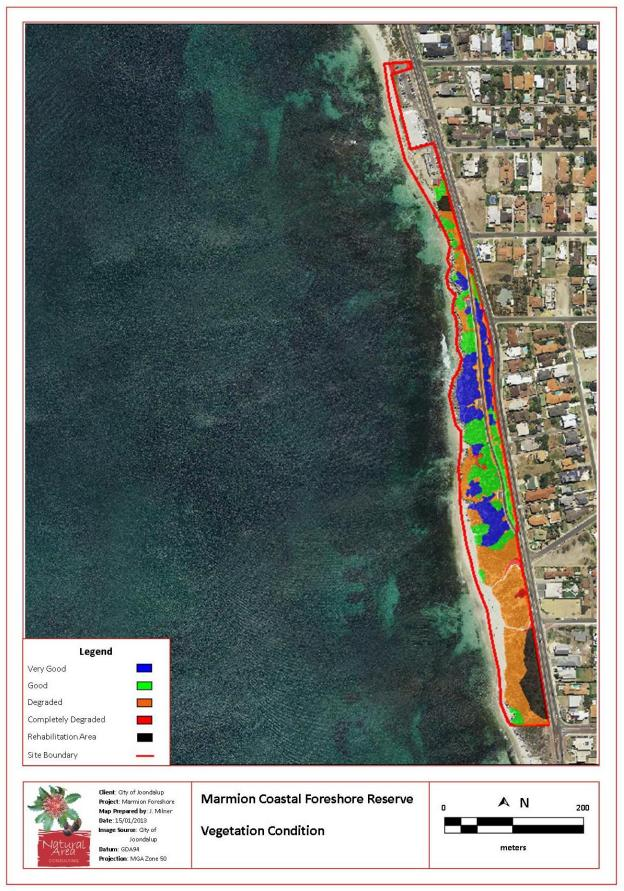


Figure 12: Vegetation condition

## 3.0 Biodiversity Conservation

Marmion Coastal Foreshore Reserve supports a variety of plant and animal species, including some species considered significant to the Perth metropolitan area. The long term protection of biodiversity values within the reserve is critical to ensure the conservation of this unique habitat. The protection and enhancement of biodiversity within the reserve also benefits the community through the provision of ecological services such as:

- the production of oxygen and capture of carbon dioxide
- noise and air quality regulation
- cooling of urban environments
- supporting seed dispersal and pollination
- a number of recreational and cultural experiences<sup>15</sup>.

There are a number of environmental threats that pose a risk to the biodiversity of Marmion Coastal Foreshore Reserve. The key environmental threats include:

- weeds
- pathogens and disease
- non-native fauna species
- human impacts
- access and infrastructure
- fire.

Management strategies to address the key environmental threats have been established and are discussed in the following sections.

#### 3.1 Flora

Marmion Coastal Foreshore Reserve is located within the Southwest Australia biodiversity hotspot. Southwest Australia, from Shark Bay in the north to Israelite Bay in the south, is one of 34 biodiversity hotspots in the world with over 2,900 endemic plant species occurring in this region. Approximately 30% of the original vegetation extent of this area remains, with habitat loss being primarily due to agricultural expansion. <sup>16</sup>

Flora surveys enable collection of scientific data related to the occurrence and distribution of flora species and vegetation communities. Information obtained from flora surveys is used as a baseline to monitor the ecological health of flora populations and vegetation communities. Natural Area Consulting was engaged to undertake a desktop and field flora survey of Marmion Coastal Foreshore Reserve in September 2012.

#### 3.1.1 Flora Survey Methodology

#### **Desktop Survey**

A review was undertaken of all the available information provided by the City of Joondalup and any additional relevant information to provide a detailed background for Marmion Coastal Foreshore Reserve. A

<sup>&</sup>lt;sup>15</sup> City of Joondalup (2012b)

<sup>&</sup>lt;sup>16</sup> Conservation International (2013)

Natural Area Initial Assessment was undertaken by the City of Joondalup in 2011 and was reviewed as part of the desktop study. Natural Area Initial Assessments include documenting information such as:

- vegetation complexes
- threatened or significant flora or ecological communities
- structured plant communities
- weed species
- rating vegetation condition
- ecological criteria rankings
- a viability estimate.

External databases were also consulted, including:

- NatureMap, for local species previously recorded in the surrounding area
- DEC (now DPaW) threatened and priority flora databases
- DEC (now DPaW) threatened and ecological community database
- Protected Matters Search Tool provided by Department of Sustainability, Environment, Water,
   Population and Communities for significant fauna, flora, threatened and priority ecological communities at a Commonwealth level.

#### **Field Survey**

The design of the flora survey was aligned with methodology outlined in EPA *Guidance Statement No. 51: Terrestrial Flora and Vegetation Surveys for Environmental Impact Assessment in Western Australia*. The methodology undertaken in conducting the survey included the use of 10 m x 10 m quadrats and opportunistic sampling of species not recorded within the quadrats. A minimum of two quadrats were established per vegetation community.

#### 3.1.2 Native Flora

Native flora is an important part of the Marmion Coastal Foreshore Reserve ecosystem. The loss of native plant species can lead to a loss of fauna that depend on flora for food and shelter. A total of 107 flora species were recorded on site, including 51 (48%) native species and 56 (52%) introduced species. A list of species identified is presented in Appendix 3, and has been used to compile the revegetation list for the area.

No Threatened or Priority flora was found during the survey. Several species of local significance were found and a brief discussion of their significance is presented in Table 4.

There were large areas of *Banksia sessilis var. cygnorum* present on the site, which are known to be a food source for Carnaby's Black Cockatoo (*Calyptorhynchus latirostris*). There were no signs that there had been any recent activity there by cockatoos, which could be for seasonal reasons as it was flowering time during the survey and seeds were not presenting. An area of *Parietaria cardiostegia* was found growing in a sheltered microclimate under wind-pruned shrubs of *Melaleuca huegelii*. This is a native flora species that is preferred by native butterflies for breeding upon, but it can easily be mistaken for a weed. A small individual plant of *Hovea pungens* was located next to a sampling quadrat. This species is not usually considered to be a coastal plant which makes it a notable occurrence.

 Table 4: Significant flora in Marmion Coastal Foreshore Reserve

Name	Common Name	Coastal Foreshore Res Significance	Photograph
Lechenaultia linarioides	Yellow Leschenaultia	Considered to be poorly reserved, Significant Flora of the Perth Metropolitan Region.	THOUS API
Lomandra maritima		Known habitat plant for the Graceful Sun Moth. Many large, mature specimens occur in the reserve.	
Melaleuca Ianceolata	Rottnest Teatree	Natural populations on the mainland in the Perth area have been fragmented due to urban development. A single plant was located during the survey.	Melaleuca lanceolata  Photos: K. Richardson & K.R. Thiele  Photo credit: K. Richardson & K.R. Thiele
Nitraria billardierei	Nitre bush	Uncommon in the Perth area. They tend to occur in small, isolated populations. Only one shrub was seen during the survey.	

Name	Common Name	Significance	Photograph
Zygophyllum fruticulosum	Shrubby twinleaf	Common along the coast to the north of Perth and also found in scattered inland areas. There are isolated populations in the Perth area near the southern edge of its range.	

#### 3.1.3 Weeds

Non-native flora or weeds can be exotic species or native species in ecosystems in which they previously did not exist. Weeds are commonly introduced and distributed within bushland areas through the dispersal of seed by water, wind, animals such as birds, fire, the dumping of garden refuse and human or vehicle movement in natural areas.

Weeds have major economic, environmental and social impacts in Australia and can:

- displace native plant species
- alter nutrient recycling and soil quality
- harbour pests and diseases
- create fuel loads for fires
- impact negatively on fauna and flora and their habitats
- compete with native species for space, water and nutrients<sup>17</sup>.

Over 28,000 known alien plant species have been introduced to Australia with approximately 10% now being established in the environment. <sup>18</sup> Garden plants are the main source of Australia's weeds, accounting for 66% of recognised weed species. <sup>19</sup>

A total of 56 weed species have been recorded at Marmion Coastal Foreshore Reserve (Appendix 3). No Weeds of National Significance were recorded in the Reserve. Five weed species recorded in Marmion Coastal Foreshore Reserve were rated as having a high treatment priority in the Environmental Weed Strategy for WA (1999). Key weed species existing in Marmion Coastal Foreshore Reserve are shown in Appendix 4 and the location of One-leaf Cape Tulip (Moraea flaccida) are shown in Appendix 4.

<sup>&</sup>lt;sup>17</sup> DSEWPC (2013)

<sup>&</sup>lt;sup>18</sup> Groves, Boden and Lonsdale (2005)

<sup>&</sup>lt;sup>19</sup> DSEWPC (2013)

## 3.1.4 Revegetation

The City of Joondalup encourages natural bushland regeneration through weed management and conservation fencing to allow the vegetation to re-establish itself and maintain species diversity and populations. Revegetation is conducted on degraded or completely degraded areas using local provenance species, as required.

## 3.1.5 Current Management Approach

The City undertakes an integrated approach to weed management, including:

- prevention of introduction of weeds through weed hygiene measures
- regular monitoring and reporting of weed populations
- on ground weed control, including prioritisation of natural areas and priority weeds to target
- community education initiatives
- fire prevention measures
- hand weeding by bushland friends group volunteers.

Weed monitoring is conducted every two months at Marmion Coastal Foreshore Reserve to establish the extent and distribution of weed species and to identify priority weeds. Natural Areas Initial Assessments are conducted approximately every 5 years in the Reserve to assess site-specific ecological values, biodiversity significance and threatening processes at a level that is consistent with regional scientific standards. The outcomes from weed monitoring inform on ground weed management programs. The vegetation condition assessment (Figure 12) also informs weed management as the vegetation in the best condition can be prioritised for weed control.

In accordance with the City's Annual Bushland Schedule and Weekly Bushland Schedules, on ground weed management occurs through weed spraying and hand weeding methods. In addition to this, contractors are engaged to spray weeds and hand weed. City of Joondalup personnel use a weed spraying procedure and conduct trials periodically to evaluate the most effective management methods. Resources, such as the DPaW's Florabase website or *Southern Weeds and their Control* (DAFWA Bulletin 4744), are also consulted in regards to weed control.

Environmental weeds are classified as priority if they meet any of the following criteria:

- weed of national significance
- declared plant
- high priority weed according to the Environmental Weed Strategy for WA
- pest plant under Local Government Act 1995
- major threat to vegetation
- major threat to the structure of vegetation communities
- contribute to a high fuel load, for example grasses.

A list of key weed species and their priority rating according to EWSWA <sup>20</sup> and the DEC<sup>21</sup> is provided in Appendix 4, with the recommended weed treatment methodology for high priority weed species is detailed in Appendix 5.

\_

<sup>&</sup>lt;sup>20</sup> CALM, 1999

<sup>&</sup>lt;sup>21</sup> DEC, 2011

A City of Joondalup Weed Management Plan is being developed in 2014/15 to provide an ongoing strategic approach to the management of natural areas in order to reduce the incidence of weeds.

A number of education initiatives are undertaken to raise the awareness of weeds with the community, these include:

- delivery of gardening workshops;
- development and distribution of two weed brochures Environmental Weeds and Garden Escapees
   (available in hard copy and on the City's website)
- weed education workshops for Local Friends Groups.

## 3.1.6 Recommended Management Actions

To monitor, conserve and protect native flora in Marmion Coastal Foreshore Reserve, the following management actions are proposed:

Action	Detail
Weed Survey	Undertake a follow up weed survey within the next 5 years to supplement the
	previous flora survey.
Weed Control	Undertake a targeted weed control program, as described in Appendix 5, to
	get major weeds under control in the Reserve.
Weed Control	Undertake coordinated approach to regular weed control by implementing Annual
	Bushland Schedule and Weekly Bushland Schedule.
Targeted control of	Prioritise the control of Cape Tulip (Moraea flaccida) in Marmion Coastal Foreshore
Cape Tulip	Reserve.
Weed	Implement the City of Joondalup Weed Management Plan to provide an ongoing
Management Plan	strategic approach to the management of natural areas in order to reduce the
	incidence of weeds.
Revegetation	Conduct revegetation as outlined in the Revegetation Strategy in Appendix 6.
Natural Areas	Conduct five yearly follow up of Natural Areas Initial Assessment to monitor
Initial Assessment	ecological health of site.

## 3.2 Fungi

It is estimated that there are 10 times more species of fungi than plants in the world, equating to approximately 140,000 fungi and 14,000 plant species in Western Australia.<sup>22</sup> The amount of species of fungi present in bushland can be an indicator of ecosystem health. Fungi are strongly interconnected with plants and animals as fungi are recyclers that break down litter and debris to provide nutrients for plants.<sup>23</sup> Native plants such as eucalypts, wattles and orchids have beneficial partnerships with fungi. Fungi also provide food and/or habitat for fauna such as bandicoots and beetles.<sup>24</sup>

Fungi surveys are important in providing baseline information and to highlight changes in fungi occurrence over time. Undertaking surveys also enables comparison of ecological data with other City of Joondalup natural areas.

## 3.2.1 Fungi Field Survey

During the flora and fauna survey components, Natural Area Consulting recorded all incidental sightings of fungi within Marmion Coastal Foreshore Reserve. Four fungi species were recorded from the study area (Table 5). Due to time limitations, the fungi survey was conducted in spring where the weather had been warming and beginning to dry the soil. The optimum time for fungi surveys is in autumn or winter after substantial rainfall.

## 3.2.2 Current Management Approach

The City of Joondalup currently monitors fungi in the Reserve through surveying for incidental sightings of fungi species every 5 years.

### 3.2.3 Recommended Management Action:

To monitor fungi health in Marmion Coastal Foreshore Reserve, the following management action is proposed:

Action	Detail
Fungi survey	Undertake a comprehensive fungi survey in autumn or winter after substantial
	rain, to supplement previous incidental fungi survey, within 5 years.

<sup>23</sup> Robinson, n.d.

<sup>24</sup> DEC, n.d.

<sup>&</sup>lt;sup>22</sup> Bougher, 2009

**Table 5:** Fungi in Marmion Coastal Foreshore Reserve

Name	Common Name	Photograph
Colus pusillus	Red fingers	
Phlebia subceracea	Golden Splash Tooth	
Scleroderma sp.	Earthball	
Volvariella speciosa	Common Rosegill	

#### 3.3 Plant Diseases

Organisms such as fungi, bacteria and viruses that cause plant diseases are known as pathogens. Whilst some pathogens are naturally occurring within soil populations, others have been introduced to the environment through the movement of plant materials and soils. 25 The symptoms produced by plants that are affected by pathogens vary depending upon the species of pathogen, host species, environment and climatic conditions. Some pathogens can cause rapid death of plants whilst others result in a slow, perennial decline in health. 26

Phytophthora dieback refers to the disease caused by the introduced plant pathogen Phytophthora. While there are numerous species of Phytophthora, the most aggressive species affecting native plants throughout South-western Australia is Phytophthora cinnamomi. Whilst Phytophthora cinnamomi is the most common species of *Phytophthora* dieback within Western Australia a second species of *Phytophthora*, Phytophthora multivora is common in urban areas of Perth, particularly along the inland dune systems, and has been identified within the City's parks areas. Phytophthora multivora is named due to its wide host range, including Banksia and Eucalypt species. Phytophthora multivora can cause rapid death of plants, or a slow, perennial decline in health of the crown and is commonly associated with individual spot deaths and areas of tree decline.<sup>27</sup>

Armillaria luteobubalina has also been identified within a number of parks within the City of Joondalup. Armillaria is a soil-borne fungus that causes root rot of a wide variety of plants including many species of native flora. The fungus is native to Australia and can cause major damage to natural ecosystems. Armillaria luteobubalina is commonly known as 'Honey Fungus' due to the colour of the fruiting body seen above the ground during certain times of the year (Figure 13). Fruiting bodies (mushrooms) are not evident at all infected sites and their presence is usually a sign that the fungus is well established in that area. 28



Figure 13: Armillaria luteobubalina

The City is undertaking pathogen mapping and sampling work at several reserves, however no pathogen mapping and sampling has yet been undertaken in Marmion Coastal Foreshore Reserve.

At present there is no reliable mechanism for the complete eradication of *Phytophthora* species and the control of Armillaria luteobubalina is both expensive and labour intensive.<sup>29</sup>

<sup>&</sup>lt;sup>25</sup> City of Joondalup, 2012c

<sup>&</sup>lt;sup>26</sup> City of Joondalup, 2012c

<sup>&</sup>lt;sup>27</sup> City of Joondalup, 2012c

<sup>&</sup>lt;sup>28</sup> City of Joondalup, 2012c

<sup>&</sup>lt;sup>29</sup> City of Joondalup, 2012c

## 3.3.1 Current Management Approach

The City of Joondalup has developed a Pathogen Management Plan to protect native vegetation and ecosystems by establishing: the level of risk for areas to be infected by pathogens, prioritisation of areas, detailed preventative and management actions to be implemented within the City, and guidelines for dieback-free purchasing and a hygiene procedure.

In order to reduce the risk of spreading pathogens between vegetated areas, City of Joondalup personnel currently spray vehicles, shoes and tools with methylated spirits and brush down before they enter and leave bushland reserves.

## 3.3.2 Recommended Management Action

To prevent pathogen spread and protect biodiversity values at Marmion Coastal Foreshore Reserve, the following management action is proposed:

Action	Detail
Pathogen	Implement recommendations from the Pathogen Management Plan that are
Management	applicable to the management of Marmion Coastal Foreshore Reserve.

#### 3.4 Fauna

Fauna surveys document the occurrence, distribution and population of fauna species. Information from fauna surveys is used as a baseline to monitor the health of fauna species.

## 3.4.1 Fauna Survey Methodology

The fauna survey design was aligned with EPA Guidance Statement No. 56: Terrestrial Fauna Surveys for Environmental Impact Assessment in Western Australia, the principles outlined in EPA Position Statement No. 3: Terrestrial Biological Surveys as an Element of Biodiversity Protection, and the Technical Guide – Terrestrial Vertebrate Fauna Surveys for Environmental Impact Assessment.

## **Desktop Survey**

As part of the fauna survey, NAC reviewed data provided by City of Joondalup to compile a complete data set which has been utilised in the development of this Plan. Database searches of NatureMap, the DPAW threatened fauna database and the Protected Matters Search Tool (Cwlth) were also undertaken for comparison.

### **Field Survey**

Natural Area Consulting undertook a fauna survey of Marmion Coastal Foreshore Reserve in October 2012. The field survey for fauna was carried out in two components (Table 6).

Table 6: Fauna Survey Methodology

Activity	Method		
Opportunistic fauna survey	The presence of fauna within the reserve was assessed opportunistically		
	while conducting field work. Fauna were also identified through the		
	interpretation of diggings, scats and tracks.		
Targeted fauna survey	In order to record the presence of terrestrial fauna, a trapping programme		
	was undertaken over three days (9 – 11 October 2012). This involved the		
	setting up of 13 baited Elliot traps and 6 pitfall trap lines. The trap lines		
	consisted of:		
	<ul> <li>a line of plastic to divert fauna movement</li> </ul>		
	<ul> <li>1 large pitfall trap,</li> </ul>		
	<ul><li>2 pipe traps, and</li></ul>		
	<ul> <li>2 funnel traps (Figure 14).</li> </ul>		
	Traps were installed as per DPaW (then DEC) licence requirements and all		
	were checked by 9am.		

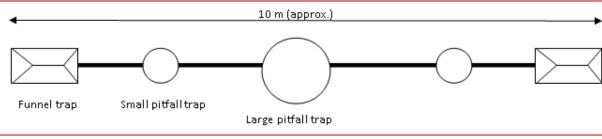


Figure 14: Trap Line Layout

#### 3.4.2 Native Fauna

Fauna and flora are interconnected in complex relationships with each other and with factors such as soil, water, climate and landscape. The decline of native fauna can cause loss of plant species and changes to ecological communities.<sup>30</sup>

A total of 24 native species of vertebrate fauna were recorded of which 12 were birds and 12 were reptiles. A total of eight 8 introduced fauna species were recorded within the Reserve.

The only species of mammal found during the survey was the introduced European Rabbit (*Oryctolagus cuniculus*). While there was not a positive sighting of an individual there were clear signs of recent activity with fresh scats and burrow entrances observed.

#### **Mammals**

No native mammal species were located within the Reserve.

#### **Reptiles**

Twelve species of reptile were recorded during the 2012 fauna survey (Table 7). The diverse range of species found within the site and the presence of the Barking Gecko (*Underwoodisaurus milii*) which is an uncommon species on limestone, indicate that the populations present are in a good state of health.<sup>31</sup>

There is, however, some concern that the high sides of a recently constructed stairway access in the southern end of the site presents a barrier to reptile movement along the site and that further constructions of a similar nature could result in further fragmentation of the environment, placing them under further strain than they are already facing in a small reserve.

2


<sup>&</sup>lt;sup>30</sup> DSEWPC (2012)

<sup>&</sup>lt;sup>31</sup> Natural Area Consulting (2013b)

Table 7: Reptiles and Amphibians

Table 7: Reptiles a	nd Amphibians	
Species	Common Name	Photograph
Cryptoblepharus plagiocephalus	Fence Skink	
Ctenotus australis	Western Limestone Ctenotus	
Ctenotus fallens	West Coast Ctenotus	
Cyclodomorphus celatus	Slender Bluetongue	

Species	Common Name	Photograph
Lerista elegans	West Coast Four- toed Lerista	
Lerista lineopunctulata	West Coast Line Spotted Lerista	
Lialis burtonis	Burton's Legless Lizard	
Morethia lineoocellata	Western Pale- flecked Morethia	
Morethia obscura	Southern Pale- flecked Morethia	



## **Birds**

Incidental sightings of birds were recorded during the 2012 fauna survey (Figure 15). Twelve bird species were identified, all of which were common to the area (Table 8).<sup>32</sup> No additional species were seen during the 2013 site assessment.

<sup>&</sup>lt;sup>32</sup> Natural Area Consulting (2013b)

**Table 8:** Birds recorded during the fauna survey

Species	Common Name
Corvus coronoides	Australian Raven
Gymnorhina tibicen	Magpie
Hirundo neoxena	Welcome Swallow
Larus novaehollandiae	Silver Gull
Larus pacificus	Pacific Gull
Lichenostomus virescens	Singing Honeyeater
Pandion haliaetus	Osprey
Phalacrocorax varius	Pied Cormorant
Streptopelia chinensis*	Spotted Turtle Dove*
Streptopelia senegalensis*	Laughing Turtle Dove*
Trichoglossus haematodus*	Rainbow Lorikeet*
Zosterops lateralis	Silver Eye

<sup>\*</sup> Denotes introduced species



Figure 15: Osprey observed in Marmion Coastal Foreshore Reserve

## **Invertebrates**

Invertebrates are animals without backbones such as insects, worms and molluscs. Invertebrates constitute more than 95% of all living animal species, with Australia having documented 100,000 species and an estimated 200,000 undescribed invertebrate species.<sup>33</sup> Some invertebrates are important indicators of ecosystem health, such as ants (seed dispersers), bees (pollinators) or spiders (top invertebrate predators).<sup>34</sup>

<sup>33</sup> DEC (n.d.b.)

<sup>&</sup>lt;sup>34</sup> V Framenau 2012, email, 9 July

There were nine species of invertebrates found within the Reserve during the 2012 incidental invertebrate fauna survey. These species are listed in Table 9.<sup>35</sup> No new species were recorded during the 2013 site assessment.

**Table 9:** Species of invertebrates found within the Reserve

Species	Common Name	
Acrididae	Grass Hopper Species	
Anisolabidae	Earwig	
Blattodea	Bush Cockroach	
Catasarcus sp.	Weevil	
<i>Lycosa</i> sp.	Wolf Spider	

<sup>35</sup> Natural Area Consulting, 2013b

Species	Common Name	
Maratus sp.	Peacock Jumper	
Pompilidae	Spider Wasp	
Pterohelaeus sp.	Pie Dish Beetle	
Unknown	Beetle Larvae sp.	

## 3.4.3 Non-native Fauna

Non-native fauna impact native fauna and flora through predation, competition for food and shelter, spreading diseases and destroying habitat. These impacts can result in the diminishing or extinction of native species.<sup>36</sup> Non-native animals such as cats, foxes, rabbits, mice, birds, millipedes and bees inhabit the City's bushland, wetland and coastal areas.

#### **Introduced Mammals**

Two species of non-native mammals have been observed in the Reserve. Fresh scats and burrow entrances of the introduced European Rabbit (*Oryctolagus cuniculus*) were seen during a fauna survey in 2012<sup>37</sup>. During the 2013 site assessment, tracks from the Black Rat (*Rattus rattus*) were noted to the north of the Marmion Aquatic and Angling Club (Figure 16). Cats are also likely, and are to be controlled in accordance with the provisions of the *Cat Act 2011* (WA), and the City's protocols relating to their control.

\_

<sup>&</sup>lt;sup>36</sup> DSEWPC (2012)

<sup>&</sup>lt;sup>37</sup> Natural Area Consulting (2013b)



Figure 16: Black Rat tracks sighted north of the Marmion Angling and Aquatic Club

#### 3.4.4 Fauna Habitat

Vegetation condition at Marmion Coastal Foreshore Reserve, in terms of fauna habitat, ranges from very good to degraded. Whilst the site provides habitat for reptiles and birds the inner metropolitan location of the Reserve and its small size limits the Reserve's use by fauna.

## 3.4.5 Ecological Corridors

Naturally connected landscapes and ecosystems are generally healthier, protect a diversity of species, provide pathways for species movement and can store carbon more effectively than degraded landscapes.<sup>38</sup> In urban areas where there is engineered infrastructure dividing the landscape, it may be necessary to provide wildlife crossings such as underpasses, tunnels, viaducts or overpasses to enable wildlife movement.

Marmion Coastal Foreshore Reserve is part of an ecological linkage thread along the coast from Burns Beach to Sorrento Beach in the north to North Beach and inland to Star Swamp in the City of Stirling to the south (Figure 17).

## 3.4.6 Current Management Approach

The City of Joondalup is implementing a number of management actions to monitor native fauna and address the environmental impacts of domestic and pest animals within the City's natural areas. Monitoring of native fauna occurs through fauna surveys. Control of non-native fauna is undertaken annually within bushland, wetland and coastal areas. Control methods employed include biological and chemical control, trapping, baiting and exclusion methods such as fencing.

The City's current management practices have greatly reduced the incidence of pest animal populations within the City, however continued and coordinated action is required to ensure that populations remain at controllable numbers and that the impacts on natural areas remain at a minimum.

The City also promotes responsible pet ownership and encourages the community to ensure that domestic pets do not have a negative impact on the natural environment.

\_

<sup>&</sup>lt;sup>38</sup> NWCPAG (2012)

## **3.4.7** Recommended Management Actions

Action	Detail
Feral Animal Control	Implement regular fox and rabbit control to reduce pressures on native fauna and flora.
Cat control	Cats are to be controlled in accordance with the requirements of the <i>Cat Act 2011</i> (WA) and the City's protocols in relation to their trapping and removal on land managed by the City.
Fauna monitoring	Undertake further fauna surveys at appropriate time frames to review species presence and abundance.



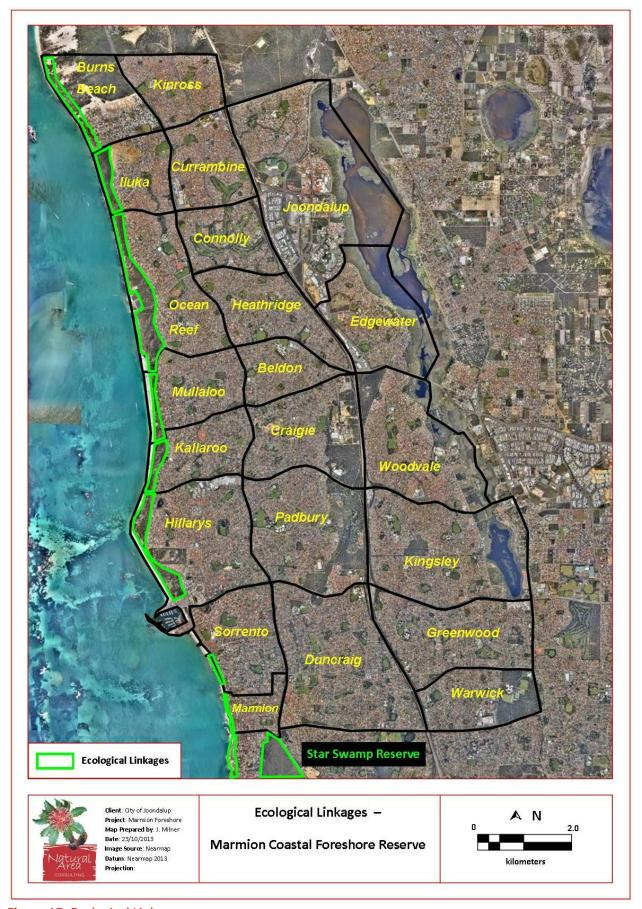


Figure 17: Ecological Linkages

#### 3.5 Social and Built Environment

## 3.5.1 History and Heritage

Marmion Coastal Foreshore Reserve is not listed on any State or Federal Indigenous or non-Indigenous heritage inventory or register.<sup>39</sup> The foreshore area is part of the Marmion Marine Park, which is listed on the State heritage register.

#### 3.5.2 Social Value

The Reserve provides a number of recreational activities, including walking, jogging and cycling along the dual use path. Water based activities include swimming and surfing.

Key external stakeholders associated with the management of the Reserve include:

- Marmion Angling and Aquatic Club (MAAC)
- Friends of Sorrento Beach
- DFES (formerly Fire and Emergency Services Authority (FESA))

### 3.5.3 Access and Infrastructure

#### **Parking**

There is a small parking area for 20 cars adjacent to the MAAC (south side) at the north end of the Reserve, and the City has a current (2014) proposal to expand parking at this location. There is no parking adjacent to the Reserve along West Coast Drive within the City boundary.

Bike racks are provided next to the car park and at the top of the two sets of limestone stairs at the south end of the Reserve (Figure 22).

#### **Fencing**

Fencing exists along the western side of the dual use pathway, consisting of marine grade stainless steel wire strung between wooden Jarrah fence posts. In places retaining walls of limestone blocks also act as fencing to direct people along paths and stairways. This fencing restricts incidental access into the bushland areas on the west and east side of the dual use pathway while still allowing access to the beach areas of the Reserve.

#### **Access Points**

Two stairways are located near Troy Ave and Lennard Street that provide access to Watermans Beach. These stairways are paved until halfway down the dune, and then continue as sandy tracks. Erosion has occurred at the end of the paved sections of the access ways (Figure 18a), and has since been repaired. In 2013, the lower portion of the access way down to Marmion Beach located at the southern end of the car park had been washed away and replaced with a ramp (Figure 18b). The ramp incline is flexible in that it increases when sand is eroded from the area and can be decreased by manually removing the ramp from the sand when levels increase during accretion processes. Access to the beach is also available either end of the MAAC buildings. Beach access within the Marmion Coastal Foreshore Reserve is adequate.

<sup>&</sup>lt;sup>39</sup> Department of Indigenous Affairs (2013)



Figure 18: Beach access: a) erosion apparent at end of beach access stairs, b) adjustable ramp near MAAC

#### **Paths and Trails**

A dual use path follows West Coast Drive before veering west into the Foreshore Reserve around Bettles Street until Troy Avenue where it again follows the road. A limestone retaining wall has been constructed along the eastern portion of the dual use path to minimise the loss of soil material from the upper portion of the dune and the western side is fenced to prevent uncontrolled access to the lower dunes and the rocky coastline.

#### **Access and Inclusion**

Four million Australians (20%) reported having a disability in the Survey of Disability, Ageing and Carers conducted in 2009. The study considers disability to include any impairments, activity limitations and participation restrictions which impede everyday activities for a period of at least 6 months. In 15 years time the number of West Australians with a disability is expected to increase from 1 in 5 people (20%) to 1 in 4 people (25%).

The City of Joondalup has an *Access and Inclusion Plan 2012-2014*, outlining that 'the City is committed to ensuring that its activities and services are inclusive of all members, including people with disabilities and their families or carers, and people from culturally and linguistically diverse backgrounds'. There is adequate access for people with a disability to move along the concreted pathways and use the three observation platforms currently in place but there is no beach access.

## **Stormwater Drainage**

There are five drainage outlets located within the Reserve that allow stormwater to drain to the ocean (Figure 19). Four are enclosed, but the southern most outlet drains across the surface of the dunes and has created a deep gully that is infested with weeds due to the loss of the coastal vegetation.



Figure 19: Drainage in Marmion Coastal Foreshore Reserve

#### Signage

Signage at the site informs park users about the Marmion Marine Park, dangerous cliffs, penalties that apply for vandalism and unauthorised access, amenities available and appropriate use of the dual use path (Figure 20). The majority of the signs were in good condition.



**Figure 20:** Examples of signage at Marmion: a) Educational sign about the history of site and the natural food sources, was in good state of repair, b) Warning sign noting dangers of the rocky limestone coast, c) Painted sign on dual use path informing cyclists of appropriate behaviours

#### **Toilets**

A toilet block is located at the north end of the Reserve next to the car park. The current building was constructed in November 2009, replacing a previous ablution block that was on the site.

## Seating

The three observation platforms contain shade structures with seating and bike racks that provide the opportunity to relax and look out over the ocean. In a salty coastal environment, these and associated structures are subject to weathering and need ongoing maintenance. All structures showed signs of salt build up and will require continual maintenance (Figure 21).



**Figure 21:** Infrastructure management: a) salt build up b) indications of salt impact c) effects of wind and salt and section of roof panel missing

## Rubbish

Rubbish bins are generally installed in locations where people gather to socialise or undertake recreational activities. Rubbish bins are provided at the car park next to the MAAC, at the three observation platforms and at the top of the limestone stairs at the south end (Figure 22).





Figure 22: Infrastructure and amenities – Marmion Coastal Foreshore Reserve

## 3.5.4 Recommended Management Actions

To enhance the social and built environment in Marmion Coastal Foreshore Reserve, the following management actions are proposed:

Action	Detail
Signage	Inspections should occur in conjunction with other monitoring activities on a regular basis.
Signage	Damaged or vandalised signs be repaired or replaced in accordance with the City of Joondalup's procedures, policies and guidelines.
Signage	Any advertisement signage affixed to fencing or other locations in the Reserve by businesses or individuals be removed when observed.

## 3.6 Fire Management

Fire is an important natural feature of the Western Australian landscape. Fire helps to shape the diversity of plant communities with many native plants having developed fire-related adaptations over time, for example fire expedites many species to flower or germinate. Human activity such as accidents and arson have resulted in increased incidences of fire within many urban bushland reserves, which can have a negative effect on biodiversity and encourage growth of highly flammable and invasive weeds.

Bushfires are unplanned fires that can be caused by events such as lightning, planned burning operations, escape from industrial activities, damaged power transmission lines, discarded cigarette butts or deliberate arson. Bushfires can cause significant damage to people, property and the environment. <sup>40</sup> Management of Marmion Foreshore Reserve is the responsibility of the City of Joondalup, which has a 'duty of care' to take all reasonable precautions to prevent any bushfire from spreading onto neighbouring property. The City of Joondalup does not currently have a prescribed burn management regime for the area. DFES work with the community and government to prevent, prepare for, respond to and recover from a diverse range of emergencies. <sup>41</sup>

#### **Objectives**

The objectives of fire management within Marmion Coastal Foreshore Reserve are to:

- protect life, property and environment in Marmion and adjacent residential areas
- fulfil obligations under the Bushfires Act 1954 (WA)
- protect the ecological and amenity values of Marmion Coastal Foreshore Reserve
- protect landscape values (including flora and fauna) from uncontrolled fire and inappropriate suppression techniques
- reduce the frequency, impact and area of unplanned fires
- minimise the spread of disease and weeds during fire fighting operations and when establishing firebreaks
- minimise impacts on air quality.

#### Fire Risk

A fire fuel load assessment was conducted in the Reserve in 2014 which indicated that the site has a moderate fuel load of between one and 20 tonnes/ha. The fuel load assessment was undertakne using the methodology described in the FESA Visual Fuel Load Guide for the Scrub Vegetation of the Swan Coastal Plain.<sup>42</sup> Fuel load assessments should be conducted annually for the Reserve.

41 DEES (2012

<sup>&</sup>lt;sup>40</sup> EDOWA (2011)

#### **Fire Prevention**

The City of Joondalup implements a number of on ground measures to reduce the risk of fire, including undertaking:

- controlled access
- non-native flora species management
- fuel load assessment and management
- maintenance and installation of fire access tracks (fire access ways and strategic firebreaks).

Weed control and maintenance of fire access tracks are conducted in accordance with the City's Annual Bushland Schedule and Weekly Bushland Schedules. The City of Joondalup will develop a Fire Management Plan in 2014/15, outlining the City's strategy for assessing fire risk, prevention, response and recovery. There are numerous water hydrants located around the Reserve which are installed and maintained by the Water Corporation.

#### **Fire Occurrences**

A review of the City's historical aerial imagery indicates that there have been no major fires within the Marmion Coastal Foreshore Reserve in the last 13 years.

Three small fires have been reported by DFES since 2002.

#### **Fire Response**

The closest branch of the DFES is located at the Duncraig Fire Station in Lilburne Park, Hepburn Avenue, Duncraig, and they are responsible for suppressing fires within Marmion Coastal Foreshore Reserve. The Western Australia Police are responsible for the evacuation of residents and visitors, if required.

## 3.6.1 Recommended Fire Management Actions

To prevent fire occurrences and minimise the environmental impact of fire occurrences in Marmion Coastal Foreshore Reserve, the following management actions are proposed:

Action	Detail
Assess fire fuel	Annually assess and report fire fuel load using the FESA Visual Fuel Load Guide for
load	the Scrub Vegetation of the Swan Coastal Plain to inform fire prevention actions
	required.
Develop and	Develop and implement a Fire Management Plan, outlining the City's strategy for
implement Fire	assessing fire risk, prevention, response and recovery.
Management Plan	
Monitor fire	Monitor fire occurrences through mapping and updating Geographic Information
occurrences	System (GIS) layers detailing fire incidents and frequency to inform fire prevention
	actions.

<sup>&</sup>lt;sup>42</sup> FESA (2007)

.

Action	Detail
Revise weed	Revise weed control after fire incidents to aid regrowth by selecting appropriate
control after fire	chemicals, targeting weeds if safe to do so for new seedlings, and spraying grasses
incidents	using backpacks.

## 3.7 Education and Training

The City implements an Annual Environmental Education Program to address key environmental issues and encourage greater environmental stewardship by the community. The City of Joondalup actively encourages participation within its community to raise awareness of key environmental issues within the City. The City of Joondalup Natural Areas Team currently conducts regular plant identification training, including weed identifaction. New members in the Natural Areas team undertake training for the identification and management of pathogens. The City will continue to conduct the Adopt a Coastline program with local schools. This program encourages schools to become involved in coastal conservation activities.

## 3.7.1 Recommended Education and Training Management Actions

To increase community awareness and training opportunities regarding natural areas management, the following actions are proposed:

Action	Detail
Environmental	Implement initiatives of a 'Think Green Biodiversity' campaign (part of the
Education Program	<ul> <li>Environmental Education Program) targeting environmental issues such as:</li> <li>pathogens</li> <li>weeds</li> <li>fire</li> <li>flora and fauna awareness</li> <li>prevention of hand feeding wildlife</li> <li>Continue the Adopt a Coastline program with local schools</li> </ul>
Natural Areas Team training	Conduct regular Natural Areas Team plant identification training, including weed identification, to increase the effectiveness of weed control activities.

## 4.0 Implementation Plan

## 4.1 Auditing and Inspections

Inspections of Marmion Coastal Foreshore Reserve are conducted by the City of Joondalup once every 8 weeks.

## **4.2** Key Performance Indicators

Key Performance Indicators are not collected for Marmion Coastal Foreshore Reserve.

## 4.3 Routine Reporting

Assessing the management of Marmion Coastal Foreshore Reserve will be undertaken through annually reporting progress against the implementation plan.

## 4.4 Scientific Research and Monitoring

A Natural Areas Assessment is to be conducted on Marmion Coastal Foreshore Reserve every 5 years. The most recent assessment was conducted in 2011, with the next assessment due for completion in 2016.

## 4.5 Management Plan Review

The Marmion Coastal Foreshore Reserve Management Plan is to be reviewed every 5 years. The next review is due in 2018/19.

## 4.6 Management Actions

A summary of the recommended management actions is provided below.

Biodiversity Conservation Area	Recommended Management Action	Detail
Physical Environment	Erosion Control	Erosion issues to be considered holistically, with the most appropriate management options being determined on a case by case basis and recognising that all exposed sand does not need to be covered by vegetation, reflecting what would occur within a natural environment
Physical Environment	Erosion Control	Address erosion issues as early as possible to avoid larger areas to be rehabilitated later.
Physical Environment	Erosion Control	Consider erosion in the wider context of climate change impacts that could occur over time.
Flora	Weed Survey	Undertake a follow up weed survey within the next 5 years to supplement the previous flora survey.
Flora	Weed Control	Undertake a targeted weed control program, as described in Appendix 5, to get major weeds under control in the Reserve.
Flora	Weed Control	Undertake coordinated approach to regular weed control by implementing Annual Bushland Schedule and Weekly Bushland Schedule.

Biodiversity Conservation	Recommended Management	Detail
Area	Action	
Flora	Targeted control of Cape Tulip	Prioritise the control of Cape Tulip ( <i>Moraea flaccida</i> ) in Marmion Coastal Foreshore Reserve.
Flora	Weed Management Plan	Implement the <i>City of Joondalup Weed Management Plan</i> to provide an ongoing strategic approach to the management of natural areas in order to reduce the incidence of weeds.
Flora	Revegetation	Conduct revegetation as outlined in the Revegetation Strategy in Appendix 6.
Flora	Natural Areas Initial Assessment	Conduct five yearly follow up of Natural Areas Initial Assessment to monitor ecological health of site.
Fungi	Fungi survey	Undertake a comprehensive fungi survey in autumn or winter after substantial rain, to supplement previous incidental fungi survey, within 5 years.
Plant Disease	Pathogen Management	Implement recommendations from the Pathogen Management Plan that are applicable to the management of Marmion Coastal Foreshore Reserve.
Fauna	Feral Animal Control	Implement regular fox and rabbit control to reduce pressures on native fauna and flora.
Fauna	Cat Control	Cats are to be controlled in accordance with the requirements of the <i>Cat Act 2011</i> (WA) and the City's protocols in relation to their trapping and removal on land managed by the City.
Fauna	Fauna monitoring	Undertake further fauna surveys at appropriate time frames to review species presence and abundance.
Social and Built Environment	Signage	Inspections should occur in conjunction with other monitoring activities on a regular basis
Social and Built Environment	Signage	Damaged or vandalised signs be repaired or replaced in accordance with the City of Joondalup's procedures, policies and guidelines.
Social and Built Environment	Signage	Any advertisement signage affixed to fencing or other locations in the Reserve by businesses or individuals be removed when observed.
Fire Management	Assess fire fuel load	Annually assess and report fire fuel load using the FESA Visual Fuel Load Guide for the Scrub Vegetation of the Swan Coastal Plain to inform fire prevention actions required.
Fire Management	Develop and implement Fire Management Plan	Develop and implement a Fire Management Plan, outlining the City's strategy for assessing fire risk, prevention, response and recovery.
Fire Management	Monitor fire occurrences	Monitor fire occurrences through mapping and updating Geographic Information System (GIS) layers detailing fire incidents and frequency to inform fire prevention actions.
Flora	Revegetation	Conduct Flora Survey every five years.

Biodiversity Conservation Area	Recommended Management Action	Detail
Fire Management Education and	Revise weed control after fire incidents Environmental	Revise weed control after fire incidents to aid regrowth by selecting appropriate chemicals, targeting weeds if safe to do so for new seedlings, and spraying grasses using backpacks.  Implement initiatives of a 'Think Green Biodiversity' campaign (part
Training	Education Program	of the Environmental Education Program) targeting environmental issues such as:
Education and Training	Natural Areas Team training	Conduct regular Natural Areas Team plant identification training, including weed identification, to increase the effectiveness of weed control activities.

## 5.0 References

Agriculture and Related Resources Protection Act 1976 (WA)

Australian Pesticides and Veterinary Medicines Authority. (2012). *Agriculture and Veterinary Permits Search*. Retrieved from: http://www.apvma.gov.au/permits/search.php. Accessed May 2013.

Bolland, (1998), Soils of the Swan Coastal Plain, Bunbury, Western Australia.

Bougher, N., (2009), Fungi of the Perth Region and Beyond: A Self-Managed Field Book, Western Australian Naturalists Club (Inc.), Perth Western Australia, available World Wide Web URL: <a href="http://fungiperth.org.au">http://fungiperth.org.au</a>, accessed August 2011.

Brown, K., Brooks, B. (2002). Bushland Weeds. Greenwood, Western Australia: Environmental Weeds Action Network (Inc).

Bureau of Meteorology. *Climate and Weather Statistics*. Retrieved from: http://www.bom.gov.au/climate/data/. Accessed June 2013.

Cat Act 2011 (WA)

City of Joondalup (CoJ), (2012b), City of Joondalup Environment Plan 2007-2011, Perth, Western Australia.

City of Joondalup (CoJ), (2012c), Pathogen Management Plan, Perth, Western Australia.

Conservation International (2013), *Southwest Australia*, available World Wide Web URL: <a href="http://www.conservation.org/where/priority\_areas/hotspots/asia-pacific/Southwest-Australia/Pages/default.aspx">http://www.conservation.org/where/priority\_areas/hotspots/asia-pacific/Southwest-Australia/Pages/default.aspx</a>, accessed 1 October 2013.

Department of Agriculture. (2007a). Fox Baiting Farmnote 61/2003. Retrieved from: <a href="http://www.agric.wa.gov.au/objtwr/imported">http://www.agric.wa.gov.au/objtwr/imported</a> assets/content/pw/vp/ddf/fn061 2003.pdf. Accessed May 2013.

Department of Agriculture. (2007b). *Options for Rabbit Control 56/2001*. Retrieved from: <a href="http://www.agric.wa.gov.au/objtwr/imported">http://www.agric.wa.gov.au/objtwr/imported</a> assets/content/pw/vp/rab/f08901.pdf. Accessed May 2013.

Department of Agriculture. (2008). *Rat and Mouse Control in and Around Buildings, Farmnote 114/2000*. Retrieved from: <a href="http://www.agric.wa.gov.au/objtwr/imported">http://www.agric.wa.gov.au/objtwr/imported</a> assets/content/pw/vp/rod/f11400.pdf. Accessed May 2013.

Department of Agriculture and Food. (2012). *SLIPs NRM Portal*. Retrieved from: http://spatial.agric.wa.gov.au/slip/framesetup.asp. Accessed October 2012.

Department of Conservation and Land Management. (1999). *Environmental Weed Strategy for WA*. Retrieved from http://www.dec.wa.gov.au/content/view/847/2282/. Accessed July 2013.

Department of Environment. (2004a). *Perth Groundwater Atlas*, Second Edition. Perth, Western Australia: Department of Environment.

Department of Environment (DoE) (2004b), Stormwater Management Manual for Western Australia, Perth, Western Australia.

Department of Environment and Conservation. (2011). *Conservation Codes*. Retrieved from: http://www.dec.wa.gov.au/content/view/852/2010/1/1/. Accessed May 2013.

Department of Environment and Conservation. (2009). *DEC Swan Weed Assessment*. Retrieved from: <a href="http://www.dec.wa.gov.au/content/view/6295/2358/1/1/">http://www.dec.wa.gov.au/content/view/6295/2358/1/1/</a>. Accessed July 2013.

Department of Environment and Conservation. (2013). FloraBase. Retrieved from: <a href="http://florabase.dec.wa.gov.au/">http://florabase.dec.wa.gov.au/</a>. Accessed May 2013.

Department of Environment and Conservation (DEC), n.d., *Acid Sulfate Soils: Fact Sheet*, Perth, Western Australia.

Department of Fire and Emergency Services (DFES), (2013), *The Department of Fire and Emergency Services*, available World Wide Web URL: <a href="http://www.dfes.wa.gov.au/pages/default.aspx">http://www.dfes.wa.gov.au/pages/default.aspx</a>, accessed 26 February 2013.

Department of Indigenous Affairs. (2013). *Aboriginal Heritage Inquiry System*. Retrieved from: <a href="http://www.dia.wa.gov.au/">http://www.dia.wa.gov.au/</a>. Accessed May 2013.

Environmental Defender's Office WA (Inc) (EDOWA), (2011), *Bush Fires Fact Sheet No. 35*, Perth, Western Australia.

Environment Protection and Biodiversity Conservation Act 1999 (Cwlth)

Fire and Emergency Services Authority of Western Australia (FESA), (2007), Visual Fuel Load Guide for the scrub vegetation of the Swan Coastal Plain, Perth, Western Australia.

Government of Western Australia. (2000). *Bush Forever, Volume 2 – Directory of Bush Forever Sites*. Perth Western Australia: Department of Environmental Protection.

Heddle, E.M., Loneragan, O.W. & Havel, J.J. (1980), Vegetation Complexes of the Darling System, Western Australia, In: *Atlas of Natural Resources, Darling System, Western Australia*, Department of Conservation and Environment, Perth, Western Australia.

MacArthur, W.M. and Bettenay, E. (1974), *The Development and Distribution of the Soils of the Swan Coastal Plain, Western Australia*, Soil Publication No. 16, Commonwealth Scientific and Industrial Research Organisation (CSIRO), Australia, Melbourne

MP Rogers and Associates Pty Ltd. (2012). Marmion – Sorrento Coastal Protection Study. Unpublished report prepared for the City of Joondalup.

National Wildlife Corridors Plan Advisory Group (NWCPAG), (2012), *Draft National Wildlife Corridors Plan*, Canberra, Australia.

Natural Area Consulting. (2013a). Joondalup Coastal Foreshore, Natural Areas Management Plan. Unpublished report prepared for the City of Joondalup.

Natural Area Consulting. (2013b). Marmion Coastal Foreshore Reserve Flora Fauna and Fungi Survey. Unpublished report prepared for the City of Joondalup.

NatureMap, *Species Report*. Retrieved from: <a href="http://naturemap.dec.wa.gov.au/default.aspx">http://naturemap.dec.wa.gov.au/default.aspx</a>. Accessed November 2012.

Nearmap. (2012). Aerial Imagery. Retrieved from: http://www.nearmap.com. Accessed September 2012.

Robinson, R., n.d., *Forest Fungi: Lifestyles of the little-known*, Department of Conservation and Land Management, Manjimup, Western Australia.

Scott, P., Burgess, T., Barber, P., Shearer, B., Stukely, M., Hardy, G., and Jung, T., (2009). 'Phytophthora multivora sp. Nov., a New Species Recovered from Declining Eucalyptus, Banksia, Agonis and Other Plant Species', in Persoonia 22, 2009:1 – 13.

Stenhouse, R., (2004), 'Fragmentation and Internal Disturbance of Native Vegetation Reserves in the Perth Metropolitan Area, Western Australia', *Landscape and Urban Planning* 68, 389–401.

Western Australian Local Government Association (WALGA), n.d., *Perth Biodiversity Project*, available World Wide Web URL: <a href="http://pbp.walga.asn.au/Home.aspx">http://pbp.walga.asn.au/Home.aspx</a>, accessed 23 May 2013.

Wildlife Conservation Act 1950 (WA)

# **Appendix 1:** Bush Forever Vegetation Structural Classes

Vegetation Structural Classes				
Life Form/Height	Canopy Percentage Cover			
Class	100 – 70%	70 – 30%	30 - 10%	10 – 2 %
Trees over 30 m	Tall closed forest	Tall open forest	Tall woodland	Tall open woodland
Trees 10 – 30 m	Closed forest	Open forest	Woodland	Open woodland
Trees under 10 m	Low closed forest	Low open forest	Low woodland	Low open woodland
Tree Mallee	Closed tree mallee	Tree mallee	Open tree mallee	Very open tree mallee
Shrub Mallee	Closed shrub mallee	Shrub mallee	Open shrub mallee	Very open shrub mallee
Shrubs over 2 m	Closed tall scrub	Tall open scrub	Tall shrubland	Tall open shrubland
Shrubs 1 – 2 m	Closed heath	Open heath	Shrubland	Open shrubland
Shrubs under 1 m	Closed low heath	Open low heath	Low shrubland	Low open shrubland
Grasses	Closed grassland	Grassland	Open grassland	Very open grassland
Herbs	Closed herbland	Herbland	Open herbland	Very open herbland
Sedges	Closed sedgeland	Sedgeland	Open sedgeland	Very open sedgeland

(Source: Government of Western Australia, 2000)

# **Appendix 2:** Vegetation Condition Rating Scale

Category	Description		
1	Pristine or nearly so, no obvious signs of disturbance.		
Pristine			
2	Vegetation structure intact, disturbance affecting individual species and		
Excellent	weeds are non-aggressive species.		
3	Vegetation structure altered obvious signs of disturbance. For example,		
Very Good	disturbance to vegetation structure caused by repeated fires, the		
very dood	presence of some more aggressive weeds, dieback, logging and grazing.		
	Vegetation structure significantly altered by very obvious signs of		
4	multiple disturbances. Retains basic vegetation structure or ability to		
Good	regenerate it. For example, disturbance to vegetation structure caused		
dood	by very frequent fires, the presence of some very aggressive weeds at		
	high density, partial clearing, dieback and grazing.		
	Basic vegetation structure severely impacted by disturbance. Scope for		
5	regeneration but not to a state approaching good condition without		
Degraded	intensive management. For example, disturbance to vegetation structure		
Degraded	caused by very frequent fires, the presence of very aggressive weeds,		
	partial clearing, dieback and grazing.		
	The structure of the vegetation is no longer intact and the area is		
6	completely or almost completely without native species. These areas are		
Completely Degraded	often described as 'parkland cleared' with the flora comprising weed or		
	crop species with isolated native trees or shrubs.		

(Source: Government of Western Australia, 2000)

# **Appendix 3:** Flora Species List

## Key to Symbols

Symbol	Meaning
*	Weed species
(S)	Significant flora species
Syn.	Synonymous with

# Key to flora abundance ratings

Abbreviation	Abundance estimate (across the site)
Ab	Abundant
С	Common
Un	Uncommon
R	Rare

Family	Species	Common Name	Abundance
	Class LILIOPSIDA (Monocotyledons)		
AGAVACEAE	*Agave americanum	Century Plant	Un
ALLIACEAE	*Nothoscordum gracile		R
ASPARAGACEAE	Acanthocarpus preissii		С
	Lomandra maritima		С
	Thysanotus patersonii	Climbing Fringed Lily	С
ASPHODELACEAE	*Trachyandra divaricata	Trachyandra	С
CYPERACEAE	Ficinia nodosa	Knotted Club Rush	Un
	Lepidosperma gladiatum	Coastal Sword Sedge	С
HAEMODORACEAE	Conostylis aculeata subsp. cygnorum		С
HEMEROCALLIDACEAE	Corynotheca micrantha	Sand Lily	Un
	Tricoryne elatior	Yellow Autumn Lily	Un
IRIDACEAE	*Gladiolus caryophyllaceus	Pink Gladiolus	Un
	*Moraea flaccida	Cape Tulip	Un
	*Romulea rosea	Guildford Grass	С
ORCHIDACEAE	Caladenia latifolia	Pink Fairy Orchid	R
	Diuris magnifica	Pansy Orchid	R
	Microtis media		R

Family	Species	Common Name	Abundance
POACEAE	Austrostipa flavescens		С
	*Avena barbata	Wild Oats	С
	*Briza maxima	Blowfly Grass	С
	*Bromus diandrus	Brome Grass	С
	*Catapodium rigidum	Rigid Fescue	Un
	*Cynodon dactylon	Couch	С
	*Ehrharta calycina	Perennial Veldt Grass	Un
	*Ehrharta longiflora	Annual Veldt Grass	С
	*Lagurus ovatus	Hare's Tail Grass	С
	*Lolium rigidum	Rye Grass	С
	*Poa annua	Winter Grass	С
	Spinifex longifolius	Beach Spinifex	С
	Sporobolus virginicus	Marine Couch	С
	*Stenotaphrum secundum	Buffalo Grass	Un
	*Vulpia bromoides	Squirrel Tail Fescue	С
	Class MAGNOLIOSPIDA		
	(Dicotyledons)		
AIZOACEAE	*Carpobrotus edulis	Pigface	Un
	Carpobrotus virescens	Native Pigface	Un
	*Mesembryanthemum crystallinum	Ice Plant	Un
	*Tetragonia decumbens	Sea Spinach	С
ANACARDIACEAE	*Schinus terebinthifolius	Japanese Pepper Tree	Un
APIACEAE	Daucus glochidiatus	Native Carrot	Ab
ARALIACEAE	Trachymene coerulea	Blue Lace Flower	Un
ARALIACEAE	Trachymene pilosa	Native Parsnip	C
	Trachymene pilosa	Native Parship	C
ASTERACEAE	*Arctotheca calendula	Capeweed	Un
	*Dimorphotheca ecklonis	Veldt Daisy	Un
	*Gazania linearis	Gazania	С
	*Hypochaeris glabra	Smooth Catsear	С
	*Lactuca serriola	Prickly Lettuce	Un
	Leucophyta brownii	•	С
	*Monoculus monstrosus	Stinking Roger	С
	Olearia axillaris	Coastal Daisybush	Ab
	Senecio pinnatifolius	,	С
	*Sonchus asper	Rough Sowthistle	С
	*Sonchus oleraceus	Sowthistle	C
	*Urospermum picroides	False Hawkbit	Un
	, , , , , , , , , , , , , , , , , , , ,	-	-

Family	Species	Common Name	Abundance
BRASSICACEAE	*Brassica tournefortii		С
DIV OSIGNEENE	*Diplotaxis muralis		Un
	*Lobularia maritima	Alyssum	Un
	*Matthiola sp.	Stock	Un
	*Raphanus raphanistrum	Wild Radish	С
CARYOPHYLLACEAE	*Cerastium glomeratum	Mouse-eared Chickweed	С
	*Silene gallica	French Catchfly	Un
CHENOPODACEAE	Atriplex isatidea		R
	Rhagodia baccata	Berry Saltbush	Ab
	Threlkeldia diffusa	Coast Bonefruit	С
CONVOLVULACEAE	*Ipomoea cairica	Mile-a-minute, Morning Glory	R
CRASSULACEAE	Crassula colorata var. colorata	Stonecrop	Ab
S	*Crassula glomerata	Stories of	С
ERICACEAE	Leucopogon parvifolius	Coast Beard-heath	R
EUPHORBIACEAE	*Euphorbia paralias	Sea Spurge	Un
	*Euphorbia peplus	Petty Spurge	С
	*Euphorbia terracina	Geraldton Carnation Weed	C
FABACEAE	Acacia cyclops		С
. , , , , , , , , , , , , , , , , , , ,	Acacia saligna		Un
	Gastrolobium nervosum		Un
	Hardenbergia comptoniana	Native Wisteria	С
	Hovea pungens	Devil's Pins	R
	Jacksonia calcicola		С
	*Lupinus cosentinii	Blue Lupin	Un
	*Melilotus indicus	Hexham Scent	Un
	Templetonia retusa	Cocky's Tongue	С
	*Trifolium campestre	Hop Clover	С
FRANKENIACEAE	Frankenia pauciflora	Seaheath	С
GERANIACEAE	*Erodium botrys	Long Storksbill	Un
	*Pelargonium capitatum	Rose Pelargonium	С
GOODENIACEAE	Lechenaultia linarioides	Yellow Leschenaultia	Un
	Scaevola crassifolia	Thick-leaved Fan-flower	Ab

Family	Species	Common Name	Abundance
	Scaevola thesioides subsp. thesioides		R
LAMIACEAE	Hemiandra pungens	Snakebush	С
MALVACEAE	*Malva arborea	Tree Mallow, syn. M. Dendromorpha	R
MYRTACEAE	*Leptospermum laevigatum	Victorian Teatree	С
	Melaleuca huegelii Melaleuca lanceolata	Chenille Honeymyrtle Rottnest Island Teatree	C R
NITRARIACEAE	Nitraria billardierei	Nitre Bush	R
ONAGRACEAE	*Oenothera drummondii	Beach Primrose	С
OXALIDACEAE	*Oxalis pes-caprae	Soursob	С
PAPAVERACEAE	*Fumaria capreolata	Whiteflower Fumitory	С
	*Fumaria muralis	Wall Fumitory	С
PORTULACEAE	Calandrinia granulifera Calandrinia calyptrata	Pygmy Purslane Strap Purslane	C Ab
PRIMULACEAE	*Lysimachia arvensis var. caerulea	Blue Pimpernel	С
PROTEACEAE	Banksia sessilis var. cygnorum Grevillea crithmifolia	Parrot Bush	C Un
RHAMNACEAE	Spyridium globulosum	Basket Bush	Ab
SANTALACEAE	Exocarpos sparteus	Broom Ballart	R
SCOPHULARIACEAE	Eremophila glabra Myoporum insulare	Tar Bush Blueberry Tree	R Un
SOLANUM	*Solanum nigrum	Nightshade	Un
URTICACEAE	Parietaria cardiostegia	Native Pellitory	Un
ZYGOPHYLLACEAE	Zygophyllum fruticulosum	Shrubby Twinleaf	Un

**Appendix 4:** Key Weed Species in Marmion Coastal Foreshore Reserve

Name	Common Name	Conservation Status	Photograph
Arctotheca calendula	Capeweed	High priority (DEC Environmental Weed Strategy for WA)	
Brassica tournefortii	Wild turnip	High priority (DEC Environmental Weed Strategy for WA)	
Cynodon dactylon	Couch	High priority (DEC Environmental Weed Strategy for WA)	
Ehrharta calycina	Perennial Veldt	High priority (DEC Environmental Weed Strategy for WA)	
Ehrharta Longiflora	Annual Veldt	Low priority (DEC Environmental Weed Strategy for WA)	

Name	Common Name	Conservation Status	Photograph
Euphorbia terracina	Geraldton Carnation Weed	High priority (DEC Environmental Weed Strategy for WA)	
Fumaria capreolata	Fumaria	Mild priority (DEC Environmental Weed Strategy for WA)	
Gazania linearis	Gazania	Mild priority (DEC Environmental Weed Strategy for WA)	
Gladiolus caryophyllaceus	Pink gladiolus	Moderate priority (DEC Environmental Weed Strategy for WA)	
Ipomoea cairica	Morning glory, Mile-a-minute	Mild priority (DEC Environmental Weed Strategy for WA)	

Name	Common Name	Conservation Status	Photograph
Moraea flaccida	One-leaf Cape Tulip	Declared Weed (DAFWA)  High priority (DEC Environmental Weed Strategy for WA)	
Oenothera drummondii	Beach primrose	Moderate priority  (DEC Environmental Weed Strategy for WA)	
Oxalis pes-caprae	Soursob	High priority (DEC Environmental Weed Strategy for WA)	
Raphanus raphanistrum	Wild radish	Low priority (DEC Environmental Weed Strategy for WA)	
Schinus terebinthifolia	Japanese Pepper tree	Moderate priority  (DEC Environmental Weed Strategy for WA)	

Name	Common Name	Conservation Status	Photograph
Pelargonium capitatum	Rose pelargonium	High priority (DEC Environmental Weed Strategy for WA)	
Tetragonia decumbens	Sea spinach	Moderate priority (DEC Environmental Weed Strategy for WA)	
Trachyandra divaricata	Trachyandra	Mild priority (DEC Environmental Weed Strategy for WA)	



Cape Tulip density (*Moraea flaccida*) – Marmion Foreshore Reserve

Significant Weeds Identified and their Potential Environmental Impact

			DEC Swan Reg				
Species	Common Name where applicable ESWA Priority Rating		Ecological Impact H: high M: medium L: low U: unknown	Rate of dispersal R: rapid M: moderate S: slow	General trend D: decreasing S: stable I: increasing U: unknown	Recommended Control Priority	
Agave americana	Agave	Low	М	M	S	Moderate	
Arctotheca calendula	Cape Weed	Moderate	Н	R	I	High	
Euphorbia terracina	Geraldton Carnation Weed	High	Н	R	I	High	
Fumaria capreolata	Fumaria	Mild	Н	R	1	High	
Fumaria muralis	Wall Fumitory	Mild	Н	R	1	High	
Gazania linearis	Gazania	Mild	Н	R	1	High	
Gladiolus caryophyllaceus	Pink Gladiolus	Moderate	Н	R	I	Moderate	
Ipomoea cairica	Morning Glory	Mild	Н	М	I	High	
Leptospermum laevigatum	Victorian Tea Tree, Coast Tea Tree	High	Н	R	I	High	
Malva arborea	Tree Mallow	High	Н	M	I	Moderate	
Mesembryanthemum crystallinum	Ice Plant	Moderate	н	R	ı	Moderate	
Moraea flaccida	Cape Tulip	High	Н	R	I	High	
Nothoscordum gracile		Low	L	R	U	Moderate	
Oenothera drummondii	Primrose	Moderate	L	M	1	Moderate	
Oxalis pes-caprae	Sour Sob	Unavailable	Н	S	I	High	
Pelargonium capitatum	Rose pelargonium	High	Н	R	I	High	
Raphanus raphanistrum	Wild Radish	Low	U	М	I	Moderate	
Schinus terebinthifolia	Japanese Pepper tree	Moderate	Н	M	1	High	
Tetragonia decumbens	Sea Spinach	Moderate	Н	R	1	High	
Trachyandra divaricata	Dune Onion Weed	Mild	М	R	1	High	

(Source: Department of Conservation and Land Management, 1999; Department of Environment and Conservation, 2009)

### **Appendix 5: Weed Management**

Weed control will be an ongoing management issue within the Marmion Coastal Foreshore Reserve in order to reduce the density of weed populations. Controlling weeds will contribute to reducing competition with native flora species for natural resources, enhancing the vegetation condition of the reserve, and providing good quality habitat for fauna species. Disturbed areas either side of the dual use pathway were noted as having a high density of weed species, and should be a main focus for weed control activities and monitoring. The One-leaf Cape Tulip (*Moraea flaccida*) was noted during the 2012 flora survey, and has the potential to spread due to the production of a large numbers of corms. It is listed as a Priority 1 Declared Plant under the *Agriculture and Related Resources Protection Act 1976* (WA), which means the introduction or movement of the plant within the State is prohibited.

Weed management can be achieved through the use of manual, chemical, or biological treatment methods, with manual and chemical treatments being the most common to remove weeds from coastal and terrestrial bushland areas. Characteristics of particular target species determine what weed control method is used. The presence of native flora will need to be taken into account when determining the most appropriate weed control technique for an area, especially the location of significant flora. The table below describes the different type of weed treatments recommended for those species observed on site. Treatment rates were taken from the recommended rates from off-label permit number 13333 issued by the Australian Pesticides and Veterinary Medicines Authority (2012). It is recommended that herbicides such as metsulfuron and triasulfuron be used once a year at the recommended dose in the reserve to reduce residual effect in soils, which can lead to some species becoming resistant to their effects and associated death of non-target species. The recommended treatment and treatment times are shown in weed control methodology table (DEC, FloraBase 2013; Brown, Brooks, 2002). Chemical weed control activities will be in accordance with the City's operational procedures and guidelines.

Weed treatment types

Treatment Number	Treatment Type	Targeted Species	Application ivietnou and Comments
1	Glyphosate Spray	Annual and perennial grass and broadleaf weeds	Spot spray – non-selective
2	Quizalofop	Annual and perennial grasses	Spot spray, or overall spray in broad leaf host situations – selective grass spray
3	Metsulfuron	bulbs	Spot spray - selective
4	Glyphosate glove/sponge wipe	One-leaf Cape Tulip	Wipe Leaves with sponge prior to or just on flowering
5	Triclopyr or Picloram	Woody weeds and trees	Cut and paint or basal bark (summer)
6	Manual removal /hand weeding	Carnation Weeds, Fleabane, Pigface, and similar	Gloves required due to caustic sap of Carnation Weed
7	Triasulfuron	Brassicaceae weeds post emergence and other annual broad leaf and grass weeds pre emergence, carnation weeds	Spot spray - selective

(Source: Australian Pesticides and Veterinary Medicines Authority, 2012)

# Weed control methodology

Species	Common Name	Treatment Number	Timing
Agave americanum	Century Plant	5	November - January
Arctotheca calendula	Capeweed	1	June - December
Avena barbata	Wild Oats	2	July - November
Brassica tournefortii	Mustard	1 or 7	May - September
Briza maxima	Blowfly Grass	2	June - September
Bromus diandrus	Brome Grass	2	June - September
Carpobrotus edulis	Pigface	1 or 6	June - November
Catapodium rigidum	Rigid Fescue	1	June - October
Cynodon dactylon	Couch	2	November - February
Ehrharta calycina	Perennial Veldt	2	June - August (prior to flower formation)
Ehrharta longiflora	Annual Veldt	2	June - August (prior to flower formation)
Euphorbia paralias	Sea Spurge	1	June - October
Euphorbia peplus	Petty Spurge	1	June - October
Euphorbia terracina	Geraldton Carnation Weed	1, 6 or 7	Manual: June - November
			Herbicide: June - August
Fumaria capreolata	Whiteflower Fumitory	3	July - September
Fumaria muralis	Wall Fumitory	3	July - September
Gazania linearis	Gazania	1	June - October
Gladiolus caryophyllaceus	Pink Gladiolus	1, 4 or 6	July - September
Hypochaeris glabra	Smooth Catsear	4 or6	May - October
Ipomoea cairica	Mile-a-Minute, Morning Glory	1 (cut vines)	June - August
Lactuca serriola	Prickly Lettuce	1	September - November
Lagurus ovatus	Hare's Tail Grass	1 or 2	June - October
Leptospermum laevigatum	Victorian Teatree	5	July - October
Lolium rigidum	Rye Grass	1,2 or 6	July - October
Lupinus cosentinii	Blue Lupin	3 or 6	June - October
Mesembryanthemum crystallinum	Ice Plant	1 or 6	June - October
Monoculus monstrosus	Stinking Roger	1 or 6	July - October
Moraea flaccida	One-Leaf Cape Tulip	3	July - September

Species	Common Name	Treatment Number	Timing		
Oenothera drummondii	Beach Primrose	1	July - September		
Oxalis pes-caprae	Soursob	3	July - September		
Pelargonium capitatum	Rose Pelargonium	1	June - October		
Poa annua	Winter Grass	2	Herbicide: June - November		
			Manual: June - January		
Raphanus raphanistrum	Wild Radish	1 or 6	Manual: June - January		
		1016	Herbicide: before flowering		
Romulea rosea	Guilford Grass	3	July - September		
Schinus terebinthifolius	Japanese Pepper Trees	5	December - March		
Colonum niarum	Nightshada	1 or 5	Manual: June - November		
Solanum nigrum	Nightshade		Herbicide: July - December		
		1 or 6	Manual: June - November		
Sonchus asper	Rough Sowthistle	1 or 6	Herbicide: July - August		
		1	Manual June - November		
Sonchus oleraceus	Sowthistle		Herbicide: June - September		
Stenotaphrum secundum	Buffalo Grass	1 or 2	November - May		
Tetragonia decumbens	Sea Spinach	1	June - October		
Trachyandra divaricata	Onion Weed	1	June - August		
Trifolium campestre	Hop Clover	1	June - September		
Vulpia bromoides	Squirrel Tail Fescue	2	July - September		

(Source: FloraBase, 2013; Brown & Brooks, 2002)

### **Implementation Schedule**

A recommended implementation schedule is provided below outlining the works set out in Appendix 6. The schedule is set up for rehabilitation works to commence in the spring of 2014 with completion of prescribed works in 2017.

#### Year 1 (2014)

	Jan	Feb	Mar	Apr	May	Jun	Jul	Aug	Sep	Oct	Nov	Dec
Glyphosate Spray												
Quizalofop Spray												
Triclopyr or picloram												
Metsulfuron												
Triasulfuron												
Hand Weeding												
Revegetation all zones												
Informal monitoring												

# Year 2 (2015)

	Jan	Feb	Mar	Apr	May	Jun	Jul	Aug	Sep	Oct	Nov	Dec
Glyphosate Spray												
Quizalofop Spray												
Triclopyr or picloram												
Metsulfuron												
Triasulfuron												
Hand Weeding												
Revegetation all zones (Infill)												
Informal monitoring												

# Year 3 (2016)

	Jan	Feb	Mar	Apr	May	Jun	Jul	Aug	Sep	Oct	Nov	Dec
Glyphosate Spray												
Quizalofop Spray												
Triclopyr or picloram												
Metsulfuron												
Triasulfuron												
Hand Weeding												
Revegetation all zones (Infill)												
Informal monitoring												

# Year 4 (2017)

	Jan	Feb	Mar	Apr	May	Jun	Jul	Aug	Sep	Oct	Nov	Dec
Glyphosate Spray												
Quizalofop Spray												
Triclopyr or picloram												
Metsulfuron												
Triasulfuron												
Hand Weeding												
Revegetation all zones (Infill)												
Informal monitoring												

# **Appendix 6: Restoration and Regeneration**

Revegetation of the Marmion Coastal Foreshore Reserve will enhance the vegetation condition and biodiversity of the site as well as reduce erosion processes by stabilising dunes. Restoration will focus on the vegetation condition areas that were assessed as degraded. Four main zones are recommended for restoration, although other areas of vegetation should be maintained and enhanced where possible to do so. It is recommended that this revegetation program be carried out over a five year period from 2014 until 2018, and that planting occur from June – August each year.

Recommended densities of tubestock are 1 plant/m² for planting, taking into consideration native plants already present in each nominated zone. It is recommended that tubestock used in revegetation activities is sourced from a NIASA accredited nursery using local provenance seed. The use of plant guards and native fertiliser tablets at the time of plant installation will assist with maximising establishment and longer term survival.

Recommended plants for each restoration area are displayed in the tables below. Species numbers for each revegetation zone are indicative numbers according to the recommended densities, and will be subject to change as revegetation activities progress over time, native vegetation already established within each of the zones, stock availability and plant survival.

#### Recommended plant species for restoration

Species	Form	Revegetation Areas					
Species	FOITH	Zone 1	Zone 2	Zone 3	Zone 4		
Acacia cyclops	Tree		Х	Х	Х		
Acanthocarpus preissii	Shrub	Х	Х	Х	Х		
Atriplex isatidea	Shrub		Х	Х			
Austrostipa flavescens	Grass		Х	Х	Х		
Banksia sessilis	Shrub	Х	Х	Х	Х		
Carpobrotus virescens	Ground cover		Х	Х	Х		
Conostylis aculeata subsp. cygnorum	Herb	Х	Х	Х	Х		
Eremophila glabra	Shrub		Х	Х	Х		
Ficinia nodosa	Sedge	Х	Х	Х	Х		
Grevillea crithmifolia	Shrub	Х	Х	Х	Х		
Hardenbergia comptoniana	Climber	Х	Х	Х	Х		
Hemiandra pungens	Ground cover	Х	Х	Х	Х		
Lechenaultia linarioides	Shrub	Х	Х	Х	Х		
Lepidosperma gladiatum	Sedge	Х	Х	Х	Х		
Lomandra maritima	Herb	Х	Х	Х			
Leucophyta brownii	Shrub	Х	Х	Х	Х		
Melaleuca huegelii	Tree	Х	Х	Х	Х		
Myoporum insulare	Shrub	Х	Х	Х	Х		
Olearia axillaris	Shrub	Х	Х	Х	Х		
Rhagodia baccata	Shrub	Х	Х	Х	Х		

Species	Form	Revegetation Areas				
Species	FOIII	Zone 1	Zone 2	Zone 3	Zone 4	
Scaevola crassifolia	Shrub	Х	Х	Х	Х	
Spinifex longifolius	Grass		Х	Х		
Sporobolus virginicus	Grass	Х			Х	
Spyridium globulosum	Shrub	Х	Х	Х	Х	
Templetonia retusa	Shrub	Х	Х	Х	Х	
Threlkeldia diffusa	Herb	Х	Х	Х	Х	

# Restoration species for Zone 1

Species	Form	Plant Numbers
Acanthocarpus preissii	Shrub	40
Banksia sessilis var. cygnorum	Shrub	68
Conostylis aculeata subsp. cygnorum	Herb	40
Ficinia nodosa	Sedge	20
Frankenia pauciflora	Shrub	40
Grevillea crithmifolia	Shrub	40
Hardenbergia comptoniana	Climber	40
Hemiandra pungens	Ground cover	40
Lechenaultia linarioides	Shrub	20
Lepidosperma gladiatum	Sedge	60
Leucophyta brownii	Shrub	50
Lomandra maritima	Herb	20
Melaleuca huegelii	Tree	60
Myoporum insulare	Shrub	30
Olearia axillaris	Shrub	40
Rhagodia baccata	Shrub	40
Scaevola crassifolia	Shrub	40
Sporobolus virginicus	Grass	30
Spyridium globulosum	Shrub	40
Templetonia retusa	Shrub	60
Threlkeldia diffusa	Herb	40
	Total	858

### Restoration species for Zone 2

Species	Form	Plant Numbers
Acacia cyclops	Tree	20
Acanthocarpus preissii	Shrub	80
Atriplex isatidea	Shrub	62
Austrostipa flavescens	Grass	80
Banksia sessilis var. cygnorum	Shrub	120
Carpobrotus virescens	Ground cover	60
Conostylis aculeata subsp. cygnorum	Herb	100

Species	Form	Plant Numbers
Eremophila glabra	Shrub	90
Ficinia nodosa	Sedge	60
Frankenia pauciflora	Shrub	80
Grevillea crithmifolia	Shrub	100
Hardenbergia comptoniana	Climber	80
Hemiandra pungens	Ground cover	100
Lechenaultia linarioides	Shrub	80
Lepidosperma gladiatum	Sedge	140
Leucophyta brownii	Shrub	120
Lomandra maritima	Herb	50
Melaleuca huegelii	Tree	100
Myoporum insulare	Shrub	120
Olearia axillaris	Shrub	140
Rhagodia baccata	Shrub	150
Scaevola crassifolia	Shrub	120
Spinifex longifolius	Grass	150
Spyridium globulosum	Shrub	120
Templetonia retusa	Shrub	150
Threlkeldia diffusa	Herb	100
	Total	2572

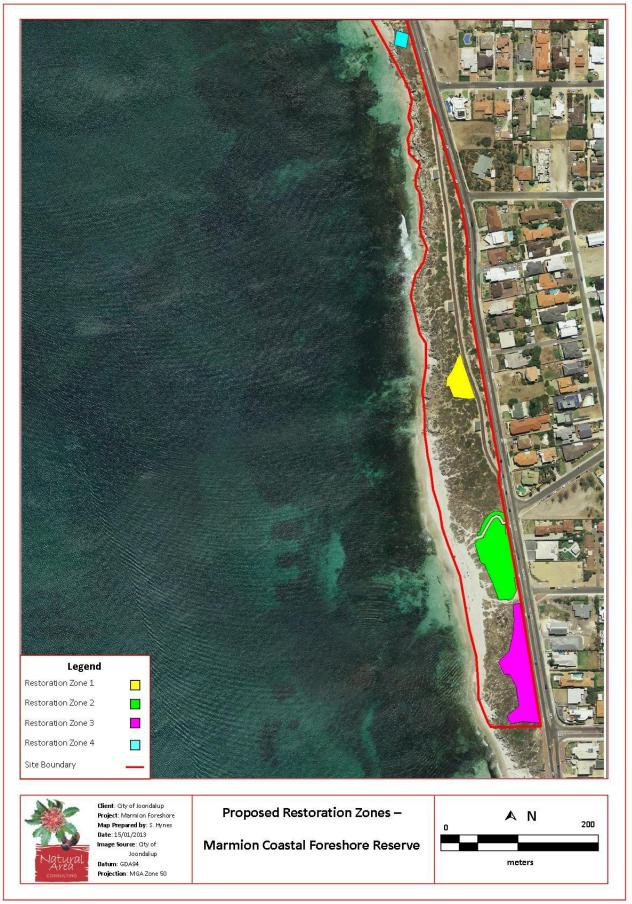
# Restoration species for Zone 3

Species	Form	Plant Numbers
Acacia cyclops	Tree	10
Acanthocarpus preissii	Shrub	100
Atriplex isatidea	Shrub	80
Austrostipa flavescens	Grass	83
Banksia sessilis var. cygnorum	Shrub	120
Carpobrotus virescens	Ground cover	100
Conostylis aculeata subsp. cygnorum	Herb	140
Eremophila glabra	Shrub	80
Ficinia nodosa	Sedge	80
Frankenia pauciflora	Shrub	80
Grevillea crithmifolia	Shrub	100
Hardenbergia comptoniana	Climber	80
Hemiandra pungens	Ground cover	80
Lechenaultia linarioides	Shrub	100
Lepidosperma gladiatum	Sedge	140
Leucophyta brownii	Shrub	100
Lomandra maritima	Herb	40
Melaleuca huegelii	Tree	110
Myoporum insulare	Shrub	130

Species	Form	Plant Numbers
Olearia axillaris	Shrub	120
Rhagodia baccata	Shrub	120
Scaevola crassifolia	Shrub	100
Spinifex longifolius	Grass	100
Spyridium globulosum	Shrub	120
Templetonia retusa	Shrub	120
Threlkeldia diffusa	Herb	50
	Total	2583

### Restoration species for Zone 4

Species	Form	Plant Numbers
Acacia cyclops	Tree	20
Acanthocarpus preissii	Shrub	40
Austrostipa flavescens	Grass	20
Banksia sessilis var. cygnorum	Shrub	40
Carpobrotus virescens	Ground cover	40
Conostylis aculeata subsp. cygnorum	Herb	20
Eremophila glabra	Shrub	20
Ficinia nodosa	Sedge	40
Frankenia pauciflora	Shrub	40
Grevillea crithmifolia	Shrub	40
Hardenbergia comptoniana	Climber	20
Hemiandra pungens	Ground cover	20
Lechenaultia linarioides	Shrub	40
Lepidosperma gladiatum	Sedge	40
Leucophyta brownii	Shrub	20
Melaleuca huegelii	Tree	40
Melaleuca lanceolata	Tree	20
Myoporum insulare	Shrub	20
Olearia axillaris	Shrub	60
Rhagodia baccata	Shrub	40
Scaevola crassifolia	Shrub	40
Sporobolus virginicus	Grass	40
Spyridium globulosum	Shrub	40
Templetonia retusa	Shrub	60
Threlkeldia diffusa	Herb	40
Atriplex isatidea	Shrub	20
	Total	880



Proposed restoration zones – Marmion Coastal Foreshore Reserve

#### **Restoration Zone 1**

This zone occurs in between the southern two shaded seating areas on the western side of the dual use path, and is approximately 860 m² in size. Weed control has occurred at this site to remove Victorian Tea Trees (*Leptospermum laevigatum*) which has left it with little vegetation cover, replanting will restore vegetation cover to the area and stabilise the soil.

#### **Restoration Zone 2**

This zone is located in between the two beach access ways at the southern end of the reserve, with a smaller section to the right of the northern access way and is approximately 2,600 m<sup>2</sup> in size. A storm water drain runs down the centre of the area from the dual use pathway down to the beach and includes an area of increased weed density, particularly the Japanese Pepper Tree (*Schinus terebinthifolius*) (Figure 6). Weed control will be required prior to revegetation to maximise the survival of plantings.

#### **Restoration Zone 3**

This zone is located at the southern end of the site adjacent to the City of Stirling boundary and is approximately 2,600 m<sup>2</sup> in size. Weed control has already been undertaken here. Restoration would benefit the area by restabilising the dune and reducing the impact of erosion.

#### **Restoration Zone 4**

This zone occurs on the steep dune to the south of the ablution block and is approximately 215 m<sup>2</sup> in size. Restoration at this site would aid revegetation of the steep dunes and reduce the risk of erosion.