Appendix A Shoreline Movement Plans

CITY OF JOONDALUP

COASTAL MONITORING

DRAWING No.


TITLE

D1267-01-01 MARMION TO SORRENTO
D1267-01-02 HILLARYS TO WHITFORDS
D1267-01-03 WHITFORDS TO MULLALOO

D1267-01-04 OCEAN REEF

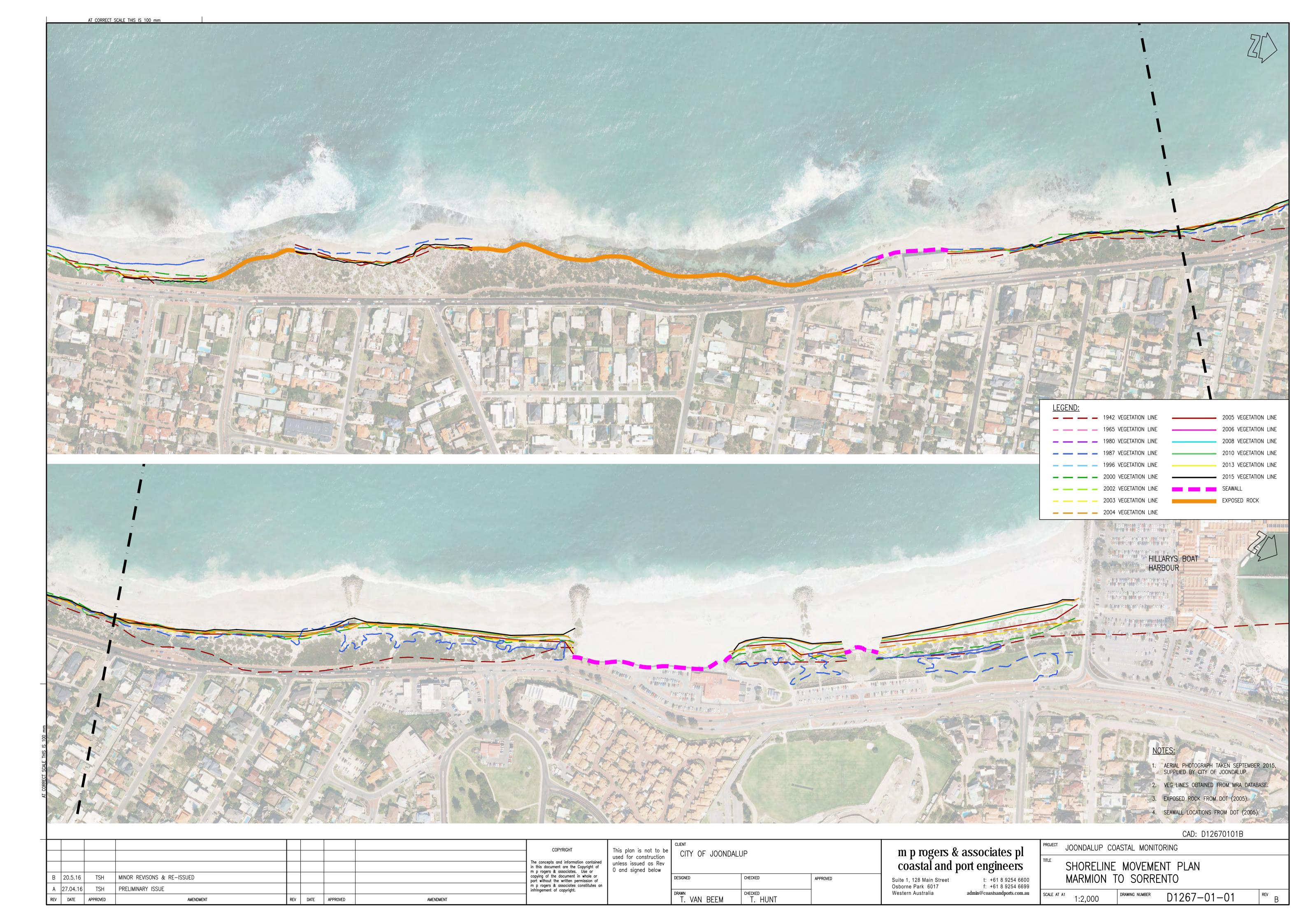
D1267-01-05 ILUKA TO BURNS BEACH


D1267-01-06 BURNS BEACH




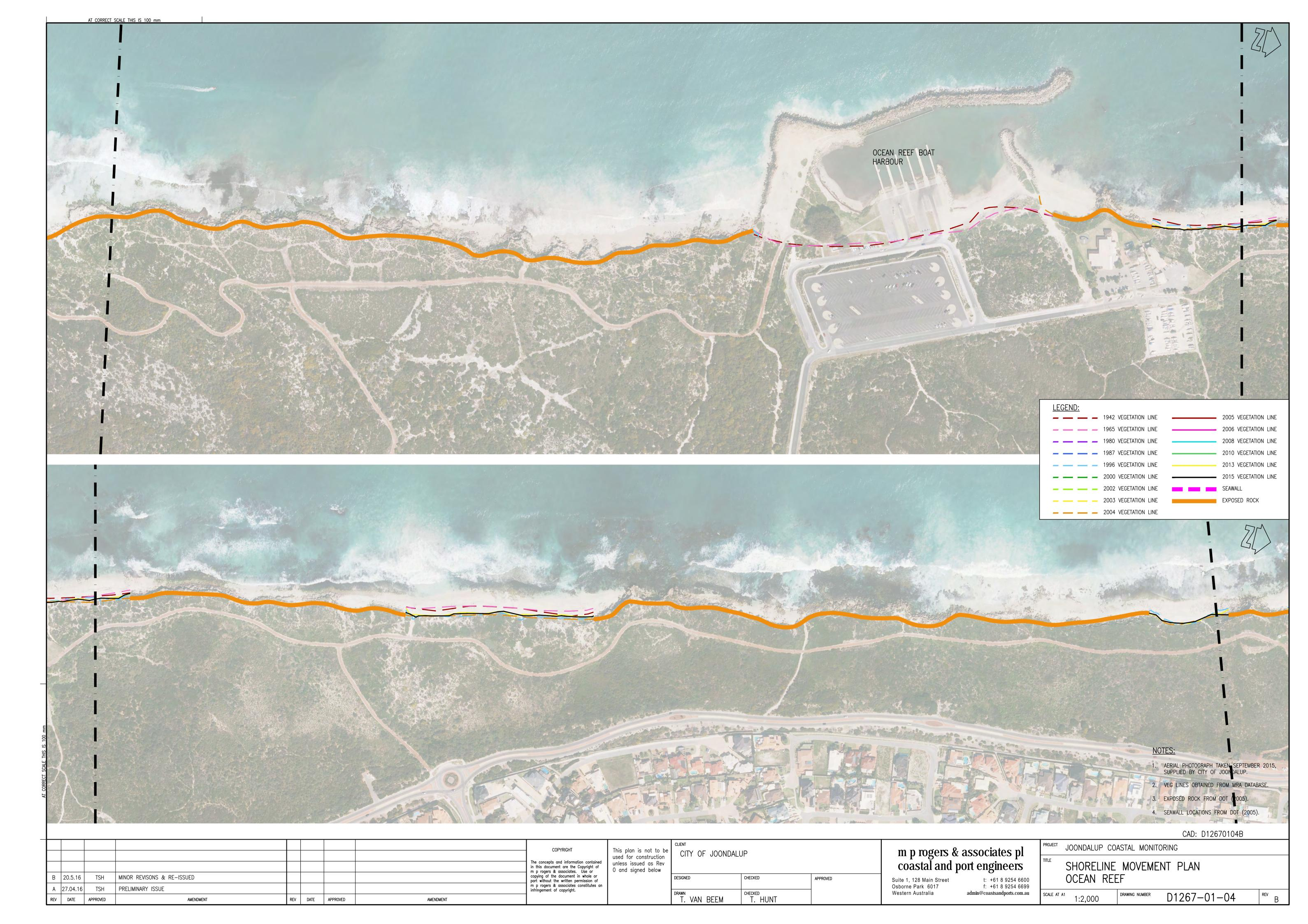
CAD: D12670100A

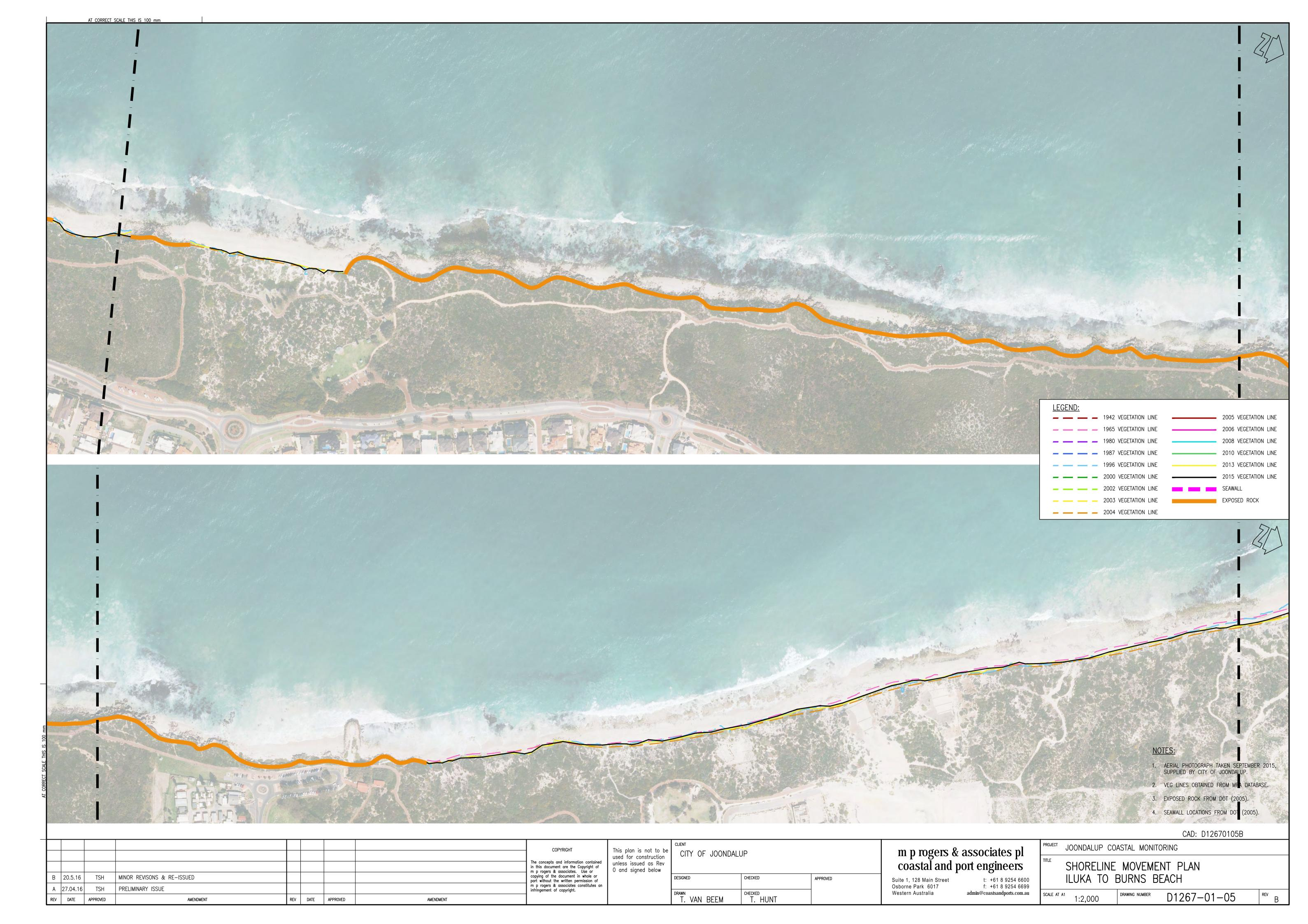
	COPYRIGHT The concepts and information contained in this document are the Copyright of m p rogers & associates. Use or	This plan is not to be used for construction unless issued as Rev 0 and signed below	m p rogers & associates pl coastal and port engineers PROJECT JOONDALUP COASTAL MONITORING TITLE SHORELINE MOVEMENT
A 20.05.16 TVB PRELIMINARY ISSUE	copying of the document in whole or part without the written permission of m p rogers & associates constitutes an	DESIGNED CHECKED APPROVED T. HUNT	Suite 1, 128 Main Street t: +61 8 9254 6600 Osborne Park 6017 f: +61 8 9254 6699 DRAWING LIST & SHEET LAYOUT
A 20.05.16 TVB PRELIMINARY ISSUE REV DATE APPROVED AMENDMENT REV DATE APPROVED	AMENDMENT infringement of copyright.	T. VAN BEEM T. HUNT	Western Australia admin@coastsandports.com.au Scale at a1 NTS DRAWING NUMBER D1267-01-00 REV A



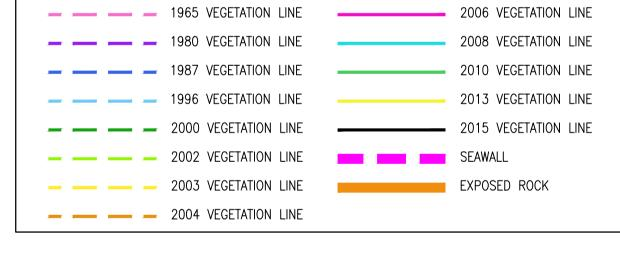












NOTES:

- AERIAL PHOTOGRAPH TAKEN SEPTEMBER 2015, SUPPLIED BY CITY OF JOONDALUP.
- 2. VEG LINES OBTAINED FROM MRA DATABASE.
- 3. EXPOSED ROCK FROM DOT (2005).
- 4. SEAWALL LOCATIONS FROM DOT (2005).

CAD: D12670106B

						COPYRIGHT The concepts and information contained in this document are the Copyright of	This plan is not to be used for construction unless issued as Rev O and signed below	CITY OF J
B 20.5.16	TSH	MINOR REVISONS & RE-ISSUED				m p rogers & associates. Use or copying of the document in whole or part without the written permission of		DESIGNED
A 27.04.16	TSH	PRELIMINARY ISSUE				m p rogers & associates constitutes an infringement of copyright.		DRAWN
REV DATE	APPROVED	AMENDMENT	REV DATE	APPROVED	AMENDMENT			T. VAN BE

be on ev	CITY OF JOONDALUP				
	DESIGNED	CHECKED	APPROVED		
	DRAWN T. VAN BEEM	CHECKED T. HUNT			

m p rogers & associates pl coastal and port engineers

Suite 1, 128 Main Street
Osborne Park 6017
Western Australia

t: +61 8 9254 6600
f: +61 8 9254 6699
admin@coastsandports.com.au

				0/1D: D120/0100D			
	PROJECT JOONDALUP COASTAL MONITORING						
SHORELINE MOVEMENT PLAN BURNS BEACH							
l	SCALE AT A	1:2,000	DRAWING NUMBER	D1267-01-06		REV	В